## Management report to Future Melbourne (Planning) Committee

Agenda item 6.2

Planning Scheme Amendment C365 Chart House (372-378 Little Bourke Street)

17 September 2019

Presenter: Emma Appleton, Manager Urban Strategy

### Purpose and background

- 1. The purpose of this report is to recommend the Future Melbourne Committee request authorisation from the Minister for Planning to prepare and exhibit Planning Scheme Amendment C365 pursuant to Section 20(2) of the *Planning and Environment Act 1987* (Attachment 2). The Amendment will apply a permanent Heritage Overlay to Chart House (372-378 Little Bourke Street) and identify it as contributory to the Guildford and Hardware Lane Precinct (HO1205).
- 2. This follows the gazettal of Amendment C271, implementing the *Guildford and Hardware Lane Heritage Study*, on 12 August 2019. C271 introduces two new heritage precincts covering 113 properties, seven new individual heritage places, and other modifications to existing Heritage Overlays.
- 3. Amendment C271 gazetted by the Minister for Planning is consistent with the form of that Amendment as adopted by Council, with the exception of the property, known as Chart House at 372-378 Little Bourke Street. The Minister has applied an interim heritage protection through Amendment C355 with a contributory grading to the entirety of the property until 30 June 2020 under Section 20(4) of the *Planning Environment Act 1987*.
- 4. The Minister's determination regarding Chart House was in response to evidence received from Melbourne Heritage Action (MHA) following Council's adoption. The information was independently reviewed by heritage experts as part of a due diligence process. Both reviews indicated that Chart House was contributory to the Guildford and Hardware Lane Precinct on the basis that it shares key characteristics of the precinct and is an intact and representative example of an interwar office building.
- 5. The Minister directed the Council to run a site specific heritage amendment to introduce permanent controls on the site.

## Key issues

- 6. The interim control is relevant to a live planning permit application for the site.
- 7. To provide clarity and certainty in a timely manner, management seeks to run an expedited process via a 20(2) Amendment, which allows the Minister to grant exemptions from any or all of the provisions outlined in Section 19 of the Act relating to the giving of notice. Management propose that notification is limited to the Chart House landowner, directly adjacent buildings, and Melbourne Heritage Action. A reduced exhibition period of two weeks will also be requested, and it is proposed that submissions received during exhibition are sent directly to Planning Panels Victoria in order to ensure an efficient and transparent process for all parties.
- 8. The landowner has been informed of the Minister's decision and Council officers have explained the proposed process. The process will ensure the landowner and affected parties have an opportunity to make a submission through exhibition and represent their interests at a Panel hearing if one is required.

## **Recommendation from management**

- 9. That the Future Melbourne Committee:
  - 9.1. Notes the gazettal of C271 Guildford and Hardware Lane Heritage Study, affording heritage protection to two precincts, including 113 properties, seven individual places and modifications to existing heritage overlays.
  - 9.2. Notes the decision of the Minister for Planning to remove 372-378 Little Bourke Street from Amendment C271 and to add introduce an interim Heritage Overlay identifying the entirety of the property as contributory to the Guildford and Hardware Lane Precinct (HO1205) until 30 June 2020.

## Page 2 of 204

- 9.3. Resolves to seek authorisation from the Minister for Planning for the Council to prepare and exhibit Amendment C365 pursuant to Section 20(2) of the *Planning and Environment Act 1987* in order to introduce a permanent Heritage Overlay to the property at 372-378 Little Bourke Street to identify the property as contributory to the Guildford and Hardware Lane Precinct (HO1205).
- 9.4. Resolves to request that the Minister for Planning consider exempting Amendment C365 under section 20(2) of the *Planning and Environment Act 1987* to provide for limited notice and to truncate the period in which submissions must be made.
- 9.5. Authorises the Director City Strategy and Place to consider submissions and upon considering that an election under section 23(1)(B) is preferred (rather than recommending that the Future Melbourne Committee consider changing the amendment or abandoning the amendment or part of it) that such submissions be referred directly to a Panel appointed under Part 8.
- 9.6. Authorises the Director City Strategy and Place to make any further minor editorial changes to Planning Scheme Amendment C365 if required.

#### Attachments:

- 1. Supporting Attachment (Page 3 of 204)
- 2. Amendment C365 Planning Scheme Amendment documentation (Page 4 of 204)

## **Supporting Attachment**

### Legal

1. Part 3 of the *Planning and Environment Act 1987* (the Act) sets out the procedure for a planning scheme amendment. Section 8(1)(b) of the Act provides that the Minister may prepare an amendment to any provision of a planning scheme. Section 20(2) of the Act provides that the Minister may exempt a planning authority from the requirements of the Act set out in section 19 which centres around the giving of notice.

### **Finance**

- 2. Cost for requesting this Planning Scheme Amendment is \$3050. If a Planning Panel is convened to hear unresolved submissions, additional approximate costs for Panel fee \$15,000, and expert witness representation \$25,000 will be required. Legal fees would also be incurred in the range of \$35,000.
- 3. This work was not known at the time of setting and approving FY19–20 budgets. If this item is approved, all costs incurred will be over and above budget.

#### Conflict of interest

4. No member of Council staff, or other person engaged under a contract, involved in advising on or preparing this report has declared a direct or indirect interest in relation to the matter of the report.

### **Health and Safety**

5. The review of the Chart House site and any subsequent Amendment requests will not raise any Occupational Health and Safety (OHS) issues. No OHS opportunities have been identified.

#### Stakeholder consultation

- 6. Council officers have engaged with DELWP throughout. DELWP have committed to help expedite the process should FMC resolve to progress Amendment C365.
- 7. Council officers have met with the landowner's representative and DELWP officers on 21 August 2019. If FMC resolves to request authorisation to prepare and exhibit Amendment C365 they will be formally notified again in writing.

### **Relation to Council policy**

- 8. Council's Heritage Strategy (2013) notes the following relevant actions:
  - 8.1. Action 1.4 states that we will "investigate, identify assess and document gaps in the record of items and places of cultural heritage significance".
  - 8.2. Action 2.1 states that we will "review the scope of heritage place studies and reviews in the municipality to ensure that all relevant places are included and protected".
  - 8.3. Action 2.2 states that we will "Progressively undertake a review of heritage in the high-growth, urban renewal and mixed-use areas of the City".
- 9. An outcome listed in the City of Melbourne Council Plan 2017–2021 is that "Melbourne will respect and preserve its heritage".

#### **Environmental sustainability**

10. There are no environmental impacts likely to arise from this amendment.

Planning and Environment Act 1987

### **MELBOURNE PLANNING SCHEME**

### **AMENDMENT C365MELB**

### **EXPLANATORY REPORT**

### Who is the planning authority?

This amendment has been prepared by the Melbourne City Council which is the planning authority for this amendment.

### Land affected by the Amendment

The amendment applies to land at 372-378 Little Bourke Street, Melbourne.

The subject site, known as Chart House, is located on the north side of Little Bourke Street, between Elizabeth and Queen Streets, on the west corner of Niagara Lane.



#### What the amendment does

The amendment proposes to replace the interim Heritage Overlay control applying to 372-378 Little Bourke Street, which identifies the entirety of the building as contributory to the Guildford and Hardware Laneways Precinct (HO1205), with a permanent Heritage Overlay control.

The interim heritage control was applied via Amendment C355melb in August 2019.

Specifically, the amendment:

- Applies the Heritage Overlay to 372-378 Little Bourke Street on a permanent basis, recognising
  the entirety of the subject site as contributory to the Guildford and Hardware Lane Heritage
  Precinct (HO1205).
- Amends the following incorporated documents in the Schedule to Clause 72.04:

## Page 5 of 204

- Guildford and Hardware Laneways Heritage Study May 2017: Heritage Inventory by changing the date of the Study to November 2018 (updated September 2019)
- Guildford and Hardware Laneways Heritage Study May 2017: Statement of Significance by removing the reference to the interim heritage control applying to 372-378 Little Bourke Street, updating the description relating to the property and changing the date of the Study to November 2018 (updated September 2019).
- Amends the schedule to Clause 43.01 (Heritage Overlay) to remove reference to the interim heritage control applying to 372-278 Little Bourke Street and changing the date of the study to November 2018 (updated September 2019).
- Update the local policy reference at Clause 22.04 to reflect the amended date of the *Guildford* and Hardware Lanes Heritage Study and the Statement of Significance.
- Amends the Planning Scheme Map No 8HO1 to update the Guildford and Hardware Laneways Precinct (HO1205) with a permanent Heritage Overlay control for this property.

## **Strategic Assessment of the Amendment**

### Why is the Amendment required?

The amendment is required to provide permanent heritage protection to the building at 372-378 Little Bourke Street, to recognise the entirety of the property as contributory to the Guildford and Hardware Laneways Precinct, as identified in the amended *Guildford and Hardware Lanes Heritage Study May 2017 (updated September 2019)*. Application of the Heritage Overlay on a permanent basis will ensure that the building is correctly identified as contributory to the Precinct. The building, known as Chart House, is a six storey interwar era former warehouse/factory/office with shops to Little Bourke Street. It has been identified as contributory to the Guildford and Hardware Lanes Precinct as it is within the valued date range of buildings in the Precinct and is an example of the Precinct's valued historical patterns and land uses.

## How does the Amendment implement the objectives of planning in Victoria?

The amendment is consistent with the objectives of planning in Victoria, in particular the following objectives under Section 4 of the *Planning and Environment Act 1987*:

- 4(1)(d) to conserve and enhance those buildings, areas or other places which are of scientific, aesthetic, architectural or historical interest, or otherwise of special cultural value.
- 4(1)(g) to balance the present and future interests of all Victorians.

## How does the Amendment address any environmental, social and economic effects?

### Environmental

Conservation of heritage buildings has environmental sustainability benefits. Reduction in energy usage associated with demolition, and minimising waste disposal from demolition and new construction to landfill is achieved through the conservation of heritage buildings. Retaining and adapting heritage buildings promotes sustainable development by conserving the embodied energy in the existing buildings.

### Social and Economic

The recognition of buildings, streetscapes and precincts contributes to an understanding of Melbourne's social and architectural history. The protection of heritage places ensures that the unique character, appeal and interest of the central city area is retained for the benefit of locals and visitors.

The introduction of a Heritage Overlay can generate other benefits beyond the latent community value in heritage. The Heritage Overlay may help strengthen the 'brand' of Melbourne and put the city in a better position to attract inward investment and knowledge workers. More generally, retention of heritage and boost the competitiveness of the State's or City's interstate and inter-regional tourist offer, thereby improving export effectiveness. By retaining heritage stock, the Heritage Overlay may also assist in skills formation in respect of conservation.

The amendment is expected to have further economic benefits by increasing certainty, facilitating decision making and minimising time delays in planning applications, as it confirms the heritage status of the subject property.

#### Does the Amendment address relevant bushfire risk?

The amendment will not result in any increase in bushfire risk.

# Does the Amendment comply with the requirements of any Minister's Direction applicable to the amendment?

- The amendment is consistent with the Ministerial Direction on the Form and Content of Planning Schemes under section 7(5) of the Act.
- The amendment is consistent with Minister's Direction No. 9 Metropolitan Strategy, pursuant to Section 12 of the Act that requires planning authorities to have regard to the Metropolitan Planning Strategy, Plan Melbourne in preparing an amendment. Specifically, the Amendment is supported by Direction No. 4.4 respect Melbourne's heritage as we build for the future. Policies relating to Direction 4.4 relevant to this amendment are as follows:
  - 4.4.1 Recognise the value of heritage when managing growth and change.
  - 4.4.3 Stimulate economic growth through heritage conservation.
  - 4.4.4 Protect Melbourne's heritage through telling its stories.
- The amendment complies with Ministerial Direction No 11- Strategic Assessment of Amendments

# How does the Amendment support or implement the Planning Policy Framework and any adopted State policy?

The amendment supports the following objectives of Clause 15 (Built Environment and Heritage) in the State Planning Policy Framework:

- 15.01-1 (Urban design) to create urban environments that are safe, functional and provide good quality environments with a sense of place and cultural identity.
- 15.03-1 (Heritage conservation) to ensure the conservation of places of heritage significance.

By including 372-378 Little Bourke Street within the Heritage Overlay on a permanent basis, the Amendment will ensure that the buildings contribution to the Heritage Precinct is protected, conserved and enhanced. The Heritage Overlay will require that before any changes are made to the building, consideration is given to the buildings contribution to the Heritage Precinct and will encourage potential future development that is designed and sited to respect the buildings contribution to the Heritage Precinct.

# How does the Amendment support or implement the Local Planning Policy Framework, and specifically the Municipal Strategic Statement?

The Local Planning Policy Framework (LPPF) contains objectives and strategies that are relevant to the amendment. In particular, the amendment supports the following objectives:

- Clause 21.06-2 (Heritage) of the Municipal Strategic Statement which seeks to conserve and enhance places and precincts of identified cultural heritage significance.
- Clause 22.04 (Heritage Places within the Capital City Zone) of the LPPF which seeks to
  conserve and enhance all heritage places as well as to promote the identification, protection and
  management of aboriginal cultural heritage values.

### Does the Amendment make proper use of the Victoria Planning Provisions?

The amendment makes proper use of the Victoria Planning Provisions (VPP). The Heritage
Overlay is the proper VPP tool for the introduction of heritage controls over a place of heritage
significance. The amendment makes proper use of the incorporated documents to clearly
outline the heritage significance of the place affected by the amendment.

## How does the Amendment address the views of any relevant agency?

The views of relevant agencies will be sought during the exhibition of the amendment.

Does the Amendment address relevant requirements of the Transport Integration Act 2010?

## Page 7 of 204

The amendment is unlikely to have any impact on the transport system as defined by Section 3 of the *Transport Integration Act 2010.* 

#### Resource and administrative costs

# What impact will the new planning provisions have on the resource and administrative costs of the responsible authority?

The amendment will not have any significant impact on the resource and administrative costs of the Responsible Authority.

There is a small cost impost in relation to the payment of standard amendment request fees.

## Where you may inspect this Amendment

The amendment can be viewed on the City of Melbourne's Participate Website at: <a href="https://participate.melbourne.vic.gov.au/amendmentc365">https://participate.melbourne.vic.gov.au/amendmentc365</a>

The amendment is available for public inspection, free of charge, during office hours at the following place:

City of Melbourne Customer Service Counter Ground Floor Melbourne Town Hall Administration Building 120 Swanston Street

**MELBOURNE VIC 3000** 

The Amendment can also be inspected free of charge at the Department of Environment, Land, Water and Planning website at <a href="https://www.planning.vic.gov.au/public-inspection.">www.planning.vic.gov.au/public-inspection.</a>

#### **Submissions**

Any person who may be affected by the Amendment may make a submission to the planning authority. The date for submissions about the Amendment to be received is to be confirmed.

A submission must be sent to:

Tanya Wolkenberg, Team Leader Heritage

City of Melbourne and lodged either:

- Participate Melbourne: https://participate.melbourne.vic.gov.au/amendmentc365
- Email to: PlanningPolicy@melbourne.vic.gov.au
- By post to: Tanya Wolkenberg, Team Leader heritage, City of Melbourne, GPO Box 1603, MELBOURNE VIC 3001

## Panel hearing dates

Panel hearing dates are to be confirmed.

## Page 8 of 204

## Planning and Environment Act 1987

## **MELBOURNE PLANNING SCHEME**

### **AMENDMENT C365melb**

## **INSTRUCTION SHEET**

The planning authority for this amendment is the City of Melbourne

The Melbourne Planning Scheme is amended as follows:

## **Planning Scheme Maps**

The Planning Scheme Maps are amended by a total of 1 attached map sheets.

## **Overlay Maps**

1. Amend Planning Scheme Map No 8HO1 in the manner shown on the 1 attached map marked "Amendment C365melb".

## **Planning Scheme Ordinance**

The Planning Scheme Ordinance is amended as follows:

- 2. In **Local Planning Policy Framework** replace Clause 22.04 with a new Clause 22.04 in the form of the attached document.
- 3. In **Overlays** Clause 43.01, replace Schedule with a new Schedule in the form of the attached document.
- 4. In **Operational Provisions** Clause 72.04, replace the Schedule with a new Schedule in the form of the attached document.

End of document

#### 22.04 HERITAGE PLACES WITHIN THE CAPITAL CITY ZONE

6271melbProposed C365melb This policy applies to the Capital City Zone excluding land within Schedule 5 to the Capital City Zone (City North).

## **Policy Basis**

The heritage of the Capital City Zone area, comprising individual buildings, precincts, significant trees, and Aboriginal archaeological sites, is a significant part of Melbourne's attraction as a place in which to live, visit, do business and invest. It is also important for cultural and sociological reasons, providing a distinctive historical character and a sense of continuity. Much of Melbourne's charm is provided by its older buildings, which, while not always of high individual significance, together provide cultural significance or interest, and should be retained in their three dimensional form, not as two dimensional facades as has sometimes occurred.

The identification, assessment, and citation of heritage places have been undertaken over decades, as part of an ongoing heritage conservation process and their recognition and protection have been a crucial component of planning in Melbourne since 1982.

## **Objectives**

- To conserve and enhance all heritage places, and ensure that any alterations or extensions to them are undertaken in accordance with accepted conservation standards.
- To consider the impact of development on buildings listed in the Central Activities District Conservation Study and the South Melbourne Conservation Study.
- To promote the identification, protection and management of Aboriginal cultural heritage values.
- To conserve and enhance the character and appearance of precincts identified as heritage places by ensuring that any new development complements their character, scale, form and appearance.

### **Policy**

The following matters shall be taken into account when considering applications for buildings, works or demolition to heritage places as identified in the Heritage Overlay:

- Proposals for alterations, works or demolition of an individual heritage building or works involving or affecting heritage trees should be accompanied by a conservation analysis and management plan in accordance with the principles of the Australian ICOMOS Charter for the Conservation of Places of Cultural Significance 1992 (The Burra Charter).
- The demolition or alteration of any part of a heritage place should not be supported unless it can be demonstrated that that action will contribute to the long-term conservation of the significant fabric of the heritage place.
- The impact of proposed developments on aboriginal cultural heritage values, as indicated in an archaeologist's report, for any site known to contain aboriginal archaeological relics.
- Heritage Study Review 1993 except for the buildings detailed in incorporated documents titled Central City (Hoddle Grid) Heritage Review: Statements of Significance June 2013, the Guildford and Hardware Laneways Heritage Study 2017: Statements of Significance, November 2018 (updated September 2019), and Hoddle Grid Heritage Review: Statements of Significance, September 2018, in which case the Central City (Hoddle Grid) Heritage Review: Statements of Significance June 2013 or the Guildford and Hardware Laneways Heritage Study 2017: Statements of Significance (updated September 2019), November 2018 or Hoddle Grid Heritage Review: Statements of Significance, September 2018 will apply.

Page 1 of 9

- All development affecting a heritage precinct should enhance the character of the precinct as described by the following statements of significance.
- Regard shall be given to buildings listed A, B, C and D or significant and/or contributory in the individual conservation studies, and their significance as described by their individual Building Identification Sheet.

## Statements of Significance and Key Attributes for Heritage Areas within the Heritage Overlay

### **Bank Place Precinct**

## **Statement of Significance**

The character of the intimate space within Bank Place is created by the architectural variety of the comparatively small, individual buildings that enclose it. They vary in style from the English domestic of the Mitre Tavern (1865), through to the Victorian facades of Stalbridge Chambers and the romanesque revival of Nahun Barnett's Bank Houses. The Savage Club, 12 Bank Place, was erected as a townhouse in the 1880s and is now on the Victorian Heritage Register. With its narrow entrances, flanked at the northern end by the impressive and ornately detailed Stalbridge Chambers on one side and on the other by a significant row of two-storey shops, representing the oldest legal offices in what was once Chancery Lane, it provides a pleasant and intimate space in the heart of the City. The area extends across Little Collins Street to include the Normanby Chambers, another sophisticated facade featuring Italian and English Renaissance design, another office long associated with the legal fraternity, and forming an architectural focus for Bank Place.

## **Key Attributes**

- The intimate scale and character of Bank Place, as well as its strong social and traditionally pedestrian role.
- Architecturally interesting building facades and detailing throughout.

### **Bourke Hill Precinct**

### What is Significant

The Bourke Hill Precinct, located in the north east of the CBD, comprises Spring, Little Bourke, Bourke, Little Collins and Exhibition Streets and the network of laneways between the major streets. It contains a range of buildings that predominantly date from the nineteenth century, with a number of significant buildings dating from the early twentieth century through to the Postwar period. The precinct contains a number of landmark buildings.

Elements which contribute to the significance of the precinct include (but are NOT limited to):

- All buildings and land identified as significant and / or contributory;
- The regularity of the Hoddle Grid;
- The hierarchy and network of streets, lanes and alleyways;
- The early street materials including bluestone pitchers, kerbs and gutters;
- The distinctive character between the streets and lanes notably: the change in scale, visual contribution of the side and rear elements of the significant built forms, and cohesive materials;
- The character of various laneways, formed by the heritage buildings that face onto them, along with the side and rear walls of buildings that face into the main streets;
- The side elevations, rear elevations, roof forms (including chimneys) and rear walls, etc. that are visible throughout the precinct due to the particular configuration of laneway development in combination with the regular layout of main and sub-streets;
- The pre-1875 (pre land boom) buildings, as a rare collection of early buildings;

- The diverse architectural expression linking the key periods of Melbourne's development (from pre gold rush to the Postwar period), seen throughout the precinct;
- Evidence of layering through the application of later change and the influence of various cultures, seen throughout the precinct;
- The low scale of the buildings to Bourke Street and the precinct as a whole;
- Narrow frontages to Bourke Street;
- Cohesive massing and use of materials present on Bourke Street;
- The continuing presence of a retail, restaurant and café culture within the precinct;
- Visual dominance of the three landmark buildings: Hotel Windsor, Princess Theatre and Parliament House (including steps and 'piazza');
- Vista along Bourke Street East towards Parliament House taking in the consistent diminutive scale of Bourke Street East and its contrast with the monumentality of Parliament House and steps at the street's eastern termination. Vista includes the junction of Spring and Bourke Street that form a 'piazza' to Parliament House;
- The vista along Bourke Street from the main entrance to Parliament House with expansive views of open sky that reinforces the consistent diminutive scale of the eastern end of Bourke Street and which, by comparison, increases the monumentality of Parliament House;
- The views to the Parliament Gardens from Little Bourke Street;
- The cohesive scale, architectural expression and materiality of the red brick buildings located on Little Bourke Street; and;
- The cohesive scale, Interwar & Postwar character and materiality of Crossley Street.

### **How is it Signifcant**

The Bourke Hill Precinct is of aesthetic, architectural, historic, scientific and social significance to the City of Melbourne.

### Why is it Significant

The Bourke Hill Precinct is of local significance to the City of Melbourne.

The Bourke Hill Precinct is historically significant as the land upon which the precinct sits and the site now occupied by Parliament House and steps is historically connected to its traditional owners, the Kulin clan as a meeting point prior to European settlement.

The Bourke Hill Precinct is historically significant as it demonstrates the early structure of the Hoddle Grid through its layout of main and sub-streets, interspersed with sporadic laneway development.

The Bourke Hill Precinct is historically and aesthetically significant as a longstanding section of the CBD, which demonstrates all aspects of growth and consolidation of the city from its early post-European beginnings through to the Postwar period seen in the early built form and layering of subsequent eras.

The Bourke Hill Precinct is historically and aesthetically significant as it contains the only surviving main CBD thoroughfare that retains a character and scale of the pre land boom era, and possesses a large collection of central city buildings surviving from the pre land boom era.

The Bourke Hill Precinct is historically significant as it demonstrates the pattern of immigration beginning from the first Jewish and European immigrants, to the wave of Italian immigration in the Postwar period. The character of the precinct is a direct result of those different nationalities that have lived and worked in the area, making their mark on all aspects of the precinct.

The Bourke Hill Precinct is historically and socially significant as an entertainment and leisure precinct, containing well known cultural places such as Pellegrini's and Florentino's cafes and the Princess and Palace Theatres.

The Bourke Hill Precinct is aesthetically significant for its fine collection of landmark buildings that provide an outstanding streetscape along Spring Street.

The Precinct is aesthetically significant as it contains the unique vista east along Bourke Street terminating with the monumental presence of Parliament House and its setting. This vista is of high aesthetic value to the City of Melbourne and Victoria as a whole.

The Bourke Hill Precinct is of architecturally significant for its rich and varied architectural expression. It encompasses a range of styles from Early and Late Victorian, Federation, Interwar, Moderne and Postwar styles. The stylistic development of the precinct, seen not only in the expression of individual buildings, but also in the layering of subsequent eras, architectural expression and cultural influences, is of aesthetic and historic significance.

The Bourke Hill Precinct is of scientific significance through the presence of Turnbull Alley, and a notable collection of pre-gold rush buildings. The area is an extremely important and sensitive archaeological site within the CBD.

The Bourke Hill Precinct is of social significance for its connections to a large number of cultural, community and professional groups, and individuals. The precinct contains Parliament House a place of community gathering and it contains a strong association with many cultures that arrived as migrants from the early days of settlement.

The Bourke Hill Precinct is historically and socially significant as it contains Parliament House and connections with the Salvation Army. Parliament House is a place of importance in the operation of the State of Victorian and formerly Australia, and as a place for civic events and public meeting. At their City Temple, the Salvation Army, has provided religious and moral guidance and welfare services since the late nineteenth century.

The Bourke Hill Precinct is significant for its association with the following Victorians who have played a role in the development of the city: Robert Hoddle, surveyor of the original city grid and Sir Richard Bourke Governor of NSW.

#### **Bourke West Precinct**

## Statement of Significance

Architecturally diverse but coherent in scale and picturesque setting, this precinct contains highly expressive elements of the late 19th and early 20th century city. Apart from containing a rare and interesting mix of diverse functions and building types, this precinct includes a range of government services located in the western quarter of the City. Some buildings such as Unity Hall (1916), Hudsons's Stores (1876-77) and the Old Tramways Building (1891) have important historical associations with transport and the Spencer Street railway yards. The comparatively low levels of even the tallest buildings contrast well with the single-storey structures on the southern side of Bourke Street, enabling the taller structures to be seen from their original perspective.

## **Key Attributes**

- A group of architecturally diverse 19th and early 20th century buildings that are consistent in scale and associated with public services and warehousing.
- The dominance of the Tramways Building on the south side of Bourke Street and the Mail Exchange building on the north side.
- The amenity of the garden around St Augustine's Church.

## **Collins East Precinct**

## Statement of Significance

Collins Street has often been identified as Melbourne's leading street. This is due, in part, to the pleasant amenity and distinctive character of its eastern end. Its relative elevation and proximity to the Government Reserve and points of access to the City provided for its development as an elite locale. Initially a prestige residential area, the Melbourne Club re-established itself here in 1857 and by the 1860s the medical profession had begun to congregate. By the turn of the century it was firmly established as a professional and artistic centre of Melbourne, with part of its fame due to its tree plantations in the French boulevard manner (hence the 'Paris end'), which date from 1875.

A number of significant buildings come together in this precinct to form a series of prominent streetscapes. These include, at the western end, the Town Hall, Athenaeum, and Assembly Hall through to the Scots and Independent Churches, with the Regent Theatre through to the redeveloped T&G building opposite. The eastern end includes the early 19th century residential and artists' studio buildings at the foot of No. One Collins, with the predominantly 20th century intact run to the north featuring Alcaston, Anzac Portland and Chanonry Houses, and Victor Horsley Chambers plus the nearby Melbourne Club.

At all times until the post 1939-45 war period, redevelopment took place in a quiet and restrained manner with an emphasis on dignity, harmony and compatibility with the intimate scale and pedestrian qualities of the street. These qualities are still embodied in significant remnant buildings and other artifacts, despite the intrusion of large developments. The qualities of the street are also embodied in the social functions of the buildings which include elite smaller scale residential, religious, social, quality retailing and professional activities.

### **Key Attributes**

- The buildings remaining from before the Second World War.
- The boulevard quality of this end of Collins Street with street tree plantations and street furniture.
- A consistent height, scale, character and appearance of the remaining 19th and early 20th century buildings.
- The historic garden of the Melbourne Club.

#### **Flinders Gate Precinct**

## **Statement of Significance**

This precinct comprises the City's southern face, a major access point at Princes Bridge, and the specialised commercial district of Flinders Street. The area has been a gateway to the City from the south ever since the first Prince's Bridge (1841) and Melbourne's first railway were constructed, and Flinders and Spencer Street stations were linked by a viaduct in 1879. A grand new Princes Bridge (1886) confirmed the trend to redevelopment in the latter decades of the 19th century. The present Flinders Street Station (1906-10) also dates from this period. Proximity to the centre of Victoria's railway system explains the location and the size of the Commercial Travellers' Club (1899) in Flinders Street.

It was here, at Melbourne's southern gate, that the Anglican community chose to build their grand new St Paul's Cathedral (1880-91), replacing an earlier church on the same site. The choice was a logical one as many of them lived in the southern and eastern suburbs. More commercial motives saw the construction in Flinders Street of large retail emporia such as the former Mutual Store (1891) and Ball and Welch (1899).

This precinct offers evidence of all these changes, and also includes two of Melbourne's earliest and best known hotels, the Duke of Wellington (1850) and Young and Jackson's Princes Bridge Hotel (1854). An important feature of Flinders Street's southern face of buildings is their uniform height facing the station, Federation Square and the Yarra River.

### **Key Attributes**

- The traditional gateway to the central city from the south and an area associated with retailing.
- Major 19th and early 20th century buildings including Flinders Street Station, St Paul's Cathedral and Princes Bridge.

#### **Flinders Lane Precinct**

### Statement of Significance

Proximity to the Yarra River, Queens Wharf and the Customs House marked Flinders Lane as an appropriate location for the establishment of wholesaling businesses in the 19th century. Up until the 1870s and 1880s, Melbourne was the centre of the colonial re-export trade. Overseas cargoes were received, re-packed and distributed to the southern colonies and New Zealand. This trade created a demand for functional warehouses offering large areas of space close to the ground without any need for external display. This generation of buildings were plain brick or stone, up to three storeys in height, and limited to one commercial occupant.

The international exhibition of 1880-81 helped change this. International agents were introduced into the commercial economy, together with a system of indented goods sent direct from manufacturer to retailer. As this system took hold and the southern face of the city became more accessible to rail and road (with the development of Flinders and Spencer Street stations, and the construction of the new Princes Bridge), it became uneconomic to maintain large areas of warehouse space in Flinders Lane. The new wholesaler was able to store his goods elsewhere, requiring only a rented office and sample room in the city proper. However, clothing manufacturers and designers did find the larger floor areas to their liking and a number of 'Rag Trade' activities were established in the area.

An intense period of building between 1900 and 1930 resulted in taller buildings incorporating large showcase windows to both ground and basement floors, characteristically separated by a floor line approximately 1 metre from the ground. The new buildings of the 1970s and 1980s were even taller, more architecturally pretentious, and presented a display to the street. Flinders Lane retains buildings from all three eras, and presents a striking physical display of the changing pattern of trading activity in Melbourne.

## **Key Attributes**

- The scale and character of the six and seven-storey office and warehouse buildings constructed in Flinders Lane before the Second World War and the predominant building forms and materials of the precinct.
- The traditional association with 'Rag Trade' activities, other creative professions, or dwellings.
- The large showcase windows at the ground and basement floors of the warehouse offices constructed before the Second World War.

#### **Little Bourke Precinct**

## **Statement of Significance**

Chinese immigrants settled in Little Bourke Street as early as the mid 1850s. Chinese occupation in the city centre then extended north and west, creating a distinct enclave. The buildings that they occupied were not distinctively 'Chinese' in their appearance but were rather the typical small brick shops, dwellings, warehouses and factories of the less affluent areas of Victorian Melbourne (indeed the area was not known as 'Chinatown' until the 1970s).

A number of architecturally distinctive, community-oriented buildings were constructed in the heart of the precinct on Little Bourke Street. These included the Num Pon Soon Chinese Club House (1861) and the premises of leading Chinese merchant Sum Kum Lee (1888). However, the most obvious features of Chinatown were the Chinese themselves, their characteristic trades, and the often run-down general character of their quarter of the City. In the late 19th century, the

overwhelmingly Anglo-Celtic community stigmatised both the Chinese and their portion of the city for an association with vice but, for many Chinese, Little Bourke Street was a centre of trade and community life. Today, Chinatown's shops, restaurants and distinctive character are popular with many Melburnians and tourists as well as the Chinese community.

The precinct is bordered on its northern boundary by taller strip development fronting Lonsdale Street. Many Victorian and Edwardian buildings survive in this location and they provide an important contextual link between the 'back streets and lanes' of the heart of the precinct and the more public areas of the City. Since the Second World War, Lonsdale Street has become a centre for Melbourne's Greek community, further enhancing the cultural diversity of this cosmopolitan precinct.

## **Key Attributes**

- The small low-scale Victorian and Edwardian buildings densely located along Little Bourke Street and the adjoining laneways.
- The traditional association with the Chinese community expressed through uses and signage.
- The focus for Greek commercial, entertainment, professional and cultural activities on the southern side of Lonsdale Street.
- The Swanston Street, Russell Street and Exhibition Street entry points to Chinatown.
- The prominence of Sum Kum Lee (112-114 Little Bourke Street) and Num Pon Soon (200-202 Little Bourke Street) within Little Bourke Street.
- The amenity of Little Bourke Street and the adjoining laneways for pedestrian use.
- The attractiveness of the precinct for tourism and recreation.

#### **Post Office Precinct**

## Statement of Significance

For the immigrant community of Victorian Melbourne, dependant on the mail for news of all kinds, the General Post Office (GPO) was an important social institution. The present building reflects this social standing in its imposing architecture and occupation of a prominent corner site. The present building replaced an earlier structure of 1841 and was constructed in three stages between 1859 and 1907. The importance of the post office ensured a variety of other commercial attractions in the vicinity, many of them of retail character. The confluence of omnibus and tramway facilities assisted this.

Overall, this precinct has maintained its place as a major retail centre for the metropolis, surviving the challenges of such suburban centres as Smith and Chapel Streets and Chadstone. In the inter-war period, such establishments as Buckley and Nunn redeveloped their properties, the Myer Emporium put on its present face, and London Stores, the Leviathan Public Benefit Bootery, G J Coles and Dunklings all developed as substantial variety and specialist stores.

Important 19th century buildings such as the Royal Arcade and the GPO are now intermingled with the commercial gothic and art-deco characteristics of the 20th century shops and emporia to create a precinct characterised by glamour and variety. The precinct also contains sub-areas of great cultural value, such as the post office steps and arcades and Myer's windows (especially when decorated at Christmas time). The precinct's status as a meeting place has been recognised and enhanced by the establishment of the Bourke Street Mall.

## **Key Attributes**

- The traditional character of the precinct as a major retail centre.
- The scale, form and appearance of the buildings constructed before the Second World War and of the surviving 19th century buildings.

### The Block Precinct

## Statement of Significance

Within this precinct may be found not only the heart of Victorian Melbourne's most fashionable retail area but also the beginnings of its 'Chicago end' along Swanston Street. 'Doing the Block', a term coined to describe the popular pastime amongst Melbourne's middle classes of promenading outside the plush retail and accessory stores, reached its height in the boom years of the 1880s. The tradition of arcaded shopping was borrowed from nearby Royal Arcade and became a marked feature of this precinct. Block Arcade (1891-93), Centreway Arcade (1913), Block Court (1930), Manchester Unity Arcade (1932), and the Century Arcade (1938-40) testify to the continued popularity of this form.

The precinct contains a great number of significant and architecturally impressive buildings dating from the boom years of the 19th century through to the period immediately prior to the 1939-45 war. The Elizabeth Street end is dominated by the smaller buildings of the earlier period whereas along Swanston Street may be found the Manchester Unity Building, the Capitol Theatre and the Century Arcade, all based on precedents found in Chicago at the time, and pushed to the maximum height limit of 132 feet that existed in Melbourne until the construction of the ICI building in 1958.

## **Key Attributes**

- The historic character of the precinct as a retail area, characterised by a large number of buildings from the late Victorian and early 20th century periods and by the network of arcade shopping.
- The comfortable pedestrian movement within the precinct.
- The commercial and retail buildings of the Victorian and 1900-1940 periods.

### The Queen Victoria Market Precinct

### Statement of Significance

## What is Significant?

The Queen Victoria Market precinct is of historic and social significance as Melbourne's premier market in operation for over 130 years (since the late 1870s), with origins dating back to 1859. It is the last surviving 19th century market established by the City of Melbourne, and has been an important hub of social life in the city. The Meat Hall, the oldest extant building, was constructed in 1869. It is one of the earliest, purpose-built market complexes in Australia, with its single span roof only the second of its type when erected. The market has evolved throughout its history in line with changing requirements, with several phases of expansion.

The Queen Victoria Market precinct is of aesthetic significance as a fine example of a Victorian era market which retains much of its original 19th century fabric intact. Its present configuration is largely that which was established by the end of the Interwar period. Architecturally, there is a mixture of utilitarian buildings – the sheds – and more elaborate brick buildings, with the most exuberant being the 1884 façade of the Meat Hall, by noted architect William Salway. The later but more intact Dairy Produce Hall (1929) features a distinctive Georgian Revival style to the upper part of the façade in combination with Art Deco style to the lower part (canopy, tiling and shop fronts). The groups of shops to Victoria and Elizabeth Streets are rare examples of such extensive, intact rows of Victorian period commercial buildings, as are the Interwar period shops to Franklin Street.

## **Key Attributes**

• The historic character of the precinct as a retail area.

- The generally simple, low-scale and remarkably intact example of a utilitarian form from the period of its construction. Taken as a whole, the Market and its component buildings are substantially intact in its 1923 form.
- The visual dominance of the Queen Victoria Market in the surrounding area.

#### **Little Lon Precinct**

### Statement of Significance

The precinct is locally significant, historically, socially and aesthetically to the City of Melbourne. The building group, which epitomises the much publicised and interpreted 'Little Lon' district and its colourful past, represents three key development phases in the City's history, the immediate post golden era boom of the late 1850s and early 1860s, the development boom of the 1880s leading to the great Depression of the 1890s, and the Edwardian-era recovery with development of local manufacturing that also saw the establishment of a greater Chinatown in the street.

The building group commences with the gold rush era Exploration Hotel and develop through the 19th century with the associated boarding and row houses at 120-122 Little Lonsdale Street and the Leitrim Hotel, itself erected on an old hotel site. The next phase of building is from the Edwardian era with factory warehouse construction that was to serve the Chinese cabinet making and furniture trade.

## **Key Attributes**

- A single and strong architectural expression derived from classical revival architecture that emerged in the Colony during the 1860s and is seen here extending into the Edwardian-era.
- Contributory elements include external walls and finishes, parapeted form, mouldings, fenestration, joinery two and three-storey scale, and roof form, along with any new material added in sympathy to the original fabric it replaced.
- The architecturally significant Leitrim Hotel displays a strong boom-era dynamism in its façade ornament.

### **Policy Reference**

Urban Conservation in the City of Melbourne 1985

Central Activities District Conservation Study 1985

Harbour, Railways, Industrial Conservation

South Melbourne Conservation Study 1985

Central City (Hoddle Grid) Heritage Review 2011

Bourke Hill Precint Heritage Review Amendment C240 2015

City North Heritage Review, RBA Architects 2013

Southbank and Fishermans Bend Heritage Review, Biosis and Graeme Butler, 16 June 2017

Hoddle Grid Heritage Review, June 2018

Guildford and Hardware Laneways Heritage Study 2017, Lovell Chen (updated September 2019)

29/03/2019 C351melb **SCHEDULE TO CLAUSE 43.01 HERITAGE OVERLAY** 

1.0

**Application requirements** 

18/10/2018 C304

None specified.

## 2.0 Heritage places

12/09/2019-/--/--C355melbProposed C365melbThe requirements of this overlay apply to both the heritage place and its associated land.

PS map ref	Heritage place	External paint controls apply?	Internal alteration controls apply?	Tree controls apply?	Outbuildings or fences not exempt under Clause 43.01-4		Prohibited uses permitted?	Aboriginal heritage place?
	PRECINCTS OUTSIDE THE CAPITAL CITYZONE							
HO1120	Former Ramsay Surgical Precinct 182-210 Berkeley Street, Carlton	Yes	No	No	No	No	No	No
HO1121	Little Pelham Street Precinct 183 195 Bouverie Street, (Alternate addresses 168-180 Leicester Street & 150-170 Pelham Street, Carlton)	Yes	No	No	No	No	No	No
HO1	Carlton Precinct	Yes	No	No	No	No	No	No
HO2	East Melbourne & Jolimont Precinct	Yes	No	No	No	No	No	No
HO1124	Elizabeth Street North (Boulevard) Precinct 518-708 and 527-605 and 647-651 Elizabeth Street, 60 O'Connell Street, 309-317 Queensberry Street and 222-238 Victoria Street	Yes	No	No	No	No	No	No
HO9	Kensington Precinct	Yes	No	No	No	No	No	No
HO1122	Lincoln Square South Precinct	Yes	No	No	No	No	No	No

PS map ref	Heritage place	External paint controls apply?	alteration	Tree controls apply?	Outbuildings or fences not exempt under Clause 43.01-4	Included on the Victorian Heritage Register under the Heritage Act 2017?	Prohibited uses permitted?	Aboriginal heritage place?
	11-31 Lincoln Square South & 631-645 Swanston Street, Carlton							
HO3 Interim Controls	North & West Melbourne Precinct	Yes	No	No	No	No	No	No
Expiry 31 January 2020 - applies to 187 Stanley Street only								
HO4	Parkville Precinct	Yes	No	No	No	No	No	No
HO5	South Melbourne Precinct	Yes	No	No	No	No	No	No
HO6	South Yarra Precinct Incorporated plan: Melbourne Girls Grammar – Merton Hall Campus Master Plan, June 2002	Yes	No	Yes – 120W Toorak Rd: 2 Canary Island Date Palms & Row of 11 Italian Bhutan Cypress	No	No	No	No
HO1123	Villiers Street Precinct 14-42 Villiers Street, North Melbourne	Yes	No	No	No	No	No	No
HO992	World Heritage Environs Area Precinct	Yes	No	No	No	No	No	No
HO1162	Barnett Street North Residential Precinct	Yes	No	No	No	-	No	No
HO1163	Barnett Street South Residential Precinct	Yes	No	No	No	-	No	No
HO1164	Kensington Railway Station Commercial & Residential Precinct	Yes	No	No	No	-	No	No
HO1165	Lambeth Street Streetscape	Yes	No	No	No	-	No	No

PS map ref	Heritage place	External paint controls apply?	alteration	Tree controls apply?	Outbuildings or fences not exempt under Clause 43.01-4	the Victorian Heritage	Prohibited uses permitted?	Aboriginal heritage place?
HO1166	Parsons Street South Streetscape	Yes	No	No	No	-	No	No
HO1167	Parsons Street West Precinct	Yes	No	No	No	-	No	No
HO1168	Pridham Street North Residential Street North Residential Precinct	Yes	No	No	No	-	No	No
HO1169	Rankins Road North Streetscape	Yes	No	No	No	-	No	No
HO1170	Smith Street Victorian Era Residential Streetscape	Yes	No	No	No	-	No	No
HO1171	William Adams' Investment House Streetscape	Yes	No	No	No	-	No	No
HO1092	Moonee Ponds Creek and Infrastructure Precinct The heritage place consists of the Racecourse Road, Macaulay Road, Arden Street and Dynon Road Bridges (plus 3m from the bridge perimeter), Pumping stations 1-5, the water course with vegetated banks and existing channel widths and creek reserve including bluestone pitcher lining and the brick pipe bridge piers Incorporated plan: Melbourne Water Permit Exemptions for the Moonee Ponds Creek and Infrastructure Precinct 2015	Yes	No	Yes	No	No	No	No
HO869	Home for Lost and Starving Dogs, later Lost Dogs Home & Animal Hospital 2-52 Gracie Street, North Melbourne	Yes	No	No	No	No	No	No
HO455	North and West Melbourne Biscuit Making & Flour Milling Precinct	Yes	No	No	No	No	No	No

PS map ref	Heritage place	External paint controls apply?	Internal alteration controls apply?	Tree controls apply?	Outbuildings or fences not exempt under Clause 43.01-4	Included on the Victorian Heritage Register under the Heritage Act 2017?	Prohibited uses permitted?	Aboriginal heritage place?
	3-21 Anderson Street, 24-78 Laurens Street (including alternate address 1-25 Munster Terrace) North Melbourne							
	PRECINCTS INSIDE THE CAPITAL CITY ZONE							
HO1214	City Road Industrial and Warehouse Precinct	Yes	No	No	No	No	No	No
Interim control	Incorporated document:							
Expiry date:	Southbank Heritage Inventory, Feburary 2018							
31/01/2020	Statement of Significance:							
	Southbank Statements of Significance, Feburary 2018							
HO503	Bank Place Precinct	Yes	No	No	No	No	No	No
HO500	Bourke Hill Precinct	Yes	No	No	No	No	No	No
HO501	Bourke West Precinct	Yes	No	No	No	No	No	No
HO502	The Block Precinct	Yes	No	No	No	No	No	No
HO504	Collins East Precinct	Yes	No	No	No	No	No	No
HO1290 Interim Control Expiry date: 29 May 2020	Drewery Lane Precinct Incorporated document: Hoddle Grid Heritage Review: Heritage Inventory, September 2018 Statement of Significance: Hoddle Grid Heritage Review: Statements of Significance, September 2018	No	No	No	No	No	No	No
HO1125	Elizabeth Street (CBD) Precinct 413-503 Elizabeth Street	Yes	No	No	No	No	No	No

PS map ref	Heritage place	External paint controls apply?	Internal alteration controls apply?	Tree controls apply?	Outbuildings or fences not exempt under Clause 43.01-4	the Victorian Heritage	Prohibited uses permitted?	Aboriginal heritage place?
HO1204	Elizabeth Street West Precinct Incorporated document: Guildford and Hardware Laneways Heritage Study 2017: Heritage Inventory, November 2018 (Amended May 2019) Statement of Significance: Guildford and Hardware Laneways Heritage Study 2017: Statements of Significance, November 2018 (Amended May 2019)	Yes	No	No	No	No	No	No
HO505 HO506 HO1205 Interim Control Expiry Date: 30 June 2020 Applies only to 372-378 Little Bourke Street, Melbourne	Flinders Gate Precinct  Flinders Lane Precinct  Guildford & Hardware Laneways Precinct Incorporated document:  Guildford and Hardware Laneways Heritage Study 2017: Heritage Inventory, November 2018 (Amended-May September 2019)  Statement of Significance:  Guildford and Hardware Laneways Heritage Study 2017: Statements of Significance, November 2018 (Amended-May September 2019)	Yes Yes Yes	No No	No No	No No	No No	No No	No No
HO1286 Interim Control Expiry date: 29 May 2020	Flinders Lane East Precinct Incorporated document: Hoddle Grid Heritage Review: Heritage Inventory, September 2018 Statement of Significance: Hoddle Grid Heritage Review: Statements of Significance, September 2018	No	No	No	No	No	No	No

PS map ref	Heritage place	External paint controls apply?	alteration	Tree controls apply?	Outbuildings or fences not exempt under Clause 43.01-4	the Victorian Heritage	Prohibited uses permitted?	Aboriginal heritage place?
HO1287 Interim	Little Collins Street Precinct	No	No	No	No	No	No	No
Control	Incorporated document:							
Expiry date: 29 May 2020	Hoddle Grid Heritage Review: Heritage Inventory, September 2018							
	Statement of Significance:							
	Hoddle Grid Heritage Review: Statements of Significance, September 2018							
HO1297 Interim	Little Lonsdale Street Precinct	No	No	No	No	No	No	No
Control	Incorporated document:							
Expiry date: 29 May 2020	Hoddle Grid Heritage Review: Heritage Inventory, September 2018							
	Statement of Significance:							
	Hoddle Grid Heritage Review: Statements of Significance, September 2018							
HO510	Law Courts Precinct	Yes	No	No	No	No	No	No
HO507	Little Bourke Street Precinct	Yes	No	No	No	No	No	No
HO509	Post Office Precinct	Yes	No	No	No	No	No	No
H07	Queen Victoria Market Precinct	Yes	No	No	No	No	No	No
HO1288 Interim	Swanston Street North Precinct	No	No	No	No	No	No	No
Control	Incorporated document:							
Expiry date: 29 May 2020	Hoddle Grid Heritage Review: Heritage Inventory, September 2018							
	Statement of Significance:							
	Hoddle Grid Heritage Review: Statements of Significance, September 2018							

PS map ref	Heritage place	External paint controls apply?	Internal alteration controls apply?	Tree controls apply?	Outbuildings or fences not exempt under Clause 43.01-4	Included on the Victorian Heritage Register under the Heritage Act 2017?	Prohibited uses permitted?	Aboriginal heritage place?
HO1289 Interim	Swanston Street South Precinct	No	No	No	No	No	No	No
Control	Incorporated document:							
Expiry date: 29 May 2020	Hoddle Grid Heritage Review: Heritage Inventory, September 2018							
	Statement of Significance:							
	Hoddle Grid Heritage Review: Statements of Significance, September 2018							
HO984	Little Lon Precinct	Yes	No	No	No	No	No	No
	TREES & GARDENS							
HO10	Aboriginal Scarred Tree Fitzroy Gardens	No	No	Yes	No	No	No	Yes
HO11	Aboriginal Scarred Tree Royal Zoological Gardens	No	No	Yes	No	No	No	Yes
HO14	Aboriginal Burial Site Kings Domain	No	No	No	No	No	No	Yes
HO402	Royal Botanic Gardens, Birdwood Ave, Melbourne	-	-	-	-	Yes Ref No H1459	Yes	No
HO512	Chinese Honey Locusts Tree, King Street, Melbourne		No	Yes	No	No	No	No
HO514	Common Olive Tree, Little Lonsdale Street, Melbourne	No	No	Yes	No	No	No	No
HO907	Federal Oak, Parliament House Gardens, 110-160 Spring St, Melbourne	-	-	-	-	Yes Ref No H1317		
HO883	Fitzroy Gardens, Wellington Pde, Lansdowne St, Clarendon St and Albert St, East Melbourne	-	-	-	-	Yes Ref No H1834	No	No

PS map ref	Heritage place	External paint controls apply?	alteration	Tree controls apply?	Outbuildings or fences not exempt under Clause 43.01-4	Included on the Victorian Heritage Register under the Heritage Act 2017?	Prohibited uses permitted?	Aboriginal heritage place?
HO793	Flagstaff Gardens, King St & William St & LaTrobe St & Dudley St, West Melbourne	-	-	-	-	Yes Ref No H2041	Yes	No
HO69	Royal Exhibition Building and Carlton Gardens (World Heritage Place), Nicholson Street & Victoria Street & Rathdowne Street & Carlton Street, Carlton	-	-	-	-	Yes Ref No H1501	Yes	No
HO917	Treasury Gardens, Spring Street, and Wellington Parade, Melbourne	-	-	-	-	Yes Ref No H1887	Yes	No
HO1095	Mature pepper tree row Part 208-292 Arden Street, North Melbourne The heritage place is the pepper tree row and land within the Tree Protection Zone which is calculated as being twelve times the measured trunk diameter	No	No	Yes	No	No	No	No
HO1096	Clayton Reserve, drinking fountain and plane trees which includes land within the Tree Protection Zone which is calculated as being twelve times the measured trunk diameter 201-241 Macaulay Road, North Melbourne	Yes	No	Yes	No	No	No	No
	CARLTON							
HO17	Former Myer Despatch Buildings 31-47 Barry Street and 258-274 Queensberry Street, Carlton	Yes	No	No	No	No	No	No
HO800	Pair of houses 56-58 Barry Street, Carlton	Yes	No	No	No	No	No	No
HO1126	Repco Warehouse	Yes	No	No	No	No	No	No

PS map ref	Heritage place	External paint controls apply?	alteration	Tree controls apply?	Outbuildings or fences not exempt under Clause 43.01-4	Included on the Victorian Heritage Register under the Heritage Act 2017?	Prohibited uses permitted?	Aboriginal heritage place?
	90-104 Berkeley Street, Carlton							
HO803	Former Modern Printing Company Warehouse 21 – 25 Bouverie Street, Carlton	Yes	No	No	No	No	No	No
HO1127	Former Modern Printing Company Factory 129-135 Bouverie Street, Carlton	Yes	No	No	No	No	No	No
HO804	Former Ingram Bros Warehouse 145 – 147 Bouverie Street, Carlton	Yes	No	No	No	No	No	No
HO1130	Former Baptist Kindergarten Part 197-235 Bouverie Street, Carlton (alternate address 233-235 Bouverie Street, Carlton)	Yes	No	No	No	No	No	No
HO25	Former Carlton & United Brewery, 2-76 Bouverie Street & Swanston Street, Carlton	-	-	-	-	Yes Ref No H24	Yes	No
HO1128	Former Pitman Books Building 158-164 Bouverie Street, Carlton	Yes	No	No	No	No	No	No
HO1129	House 166-170 Bouverie Street, Carlton	Yes	No	No	No	No	No	No
HO27	51 – 65 Cardigan St, Carlton	Yes	No	No	No	No	No	No
HO28	71 Cardigan St, Carlton	Yes	No	No	No	No	No	No
HO29	83-87 Cardigan St, Carlton	Yes	No	No	No	No	No	No
HO30	101-111 Cardigan St, Carlton	Yes	No	No	No	No	No	No
HO32	199-201 Cardigan St, Carlton	Yes	No	No	No	No	No	No

PS map ref	Heritage place	External paint controls apply?	Internal alteration controls apply?	Tree controls apply?	Outbuildings or fences not exempt under Clause 43.01-4		Prohibited uses permitted?	Aboriginal heritage place?
HO34	245-257 Cardigan St, Carlton	Yes	No	No	No	No	No	No
HO35	18-22 Cardigan St, Carlton	Yes	No	No	No	No	No	No
HO36	50-56 Cardigan St, Carlton	Yes	No	No	No	No	No	No
HO799	Melbourne General Cemetery, College Crescent, Carlton North	-	-	-	-	Yes Ref No H1788	Yes	No
HO39	Drummond Terrace, 93-105 Drummond St, Carlton	-	-	-	-	Yes Ref No H872	Yes	No
HO40	Lothian Buildings, 175-179 Drummond St, Carlton	-	-	-	-	Yes Ref No H372	Yes	No
HO41	Shops and residences, 313-315 Drummond St, Carlton	-	-	-	-	Yes Ref No H43	Yes	No
HO43	Carlton Court House, 345-349 Drummond St, Carlton	-	-	-	-	Yes Ref No H1467	Yes	No
HO37	Rosaville, 46 Drummond St, Carlton	-	-	-	-	Yes Ref No H408	Yes	No
HO38	Medley Hall, 48 Drummond St, Carlton	-	-	-	-	Yes Ref No H409	Yes	No
HO45	Police Station, 334-344 Drummond St, Carlton	-	-	-	-	Yes Ref No H1543	Yes	No
HO46	518 Elizabeth St, Carlton	Yes	No	No	No	No	No	No
HO49	556 Elizabeth St, Carlton	Yes	No	No	No	No	No	No
HO50	576 Elizabeth St, Carlton	Yes	No	No	No	No	No	No

PS map ref	Heritage place	External paint controls apply?	Internal alteration controls apply?	Tree controls apply?	Outbuildings or fences not exempt under Clause 43.01-4	the Victorian Heritage	Prohibited uses permitted?	Aboriginal heritage place?
HO51	580 Elizabeth St, Carlton	Yes	No	No	No	No	No	No
HO52	614-618 Elizabeth St, Carlton	Yes	No	No	No	No	No	No
HO44	656-668 Elizabeth St, Carlton	Yes	No	No	No	No	No	No
HO54	708 Elizabeth St, Carlton	Yes	No	No	No	No	No	No
HO924	Underground Public Toilets, Faraday Street, Carlton	-	-	-	-	Yes Ref No H2134	Yes	No
HO925	La Mama Theatre Building, 205-207 Faraday St, Carlton	-	-	-	-	Yes Ref No H1991	Yes	No
HO56	272-278 Faraday St, Carlton	Yes	No	No	No	No	No	No
HO57	Kathleen Syme Education Centre (Former Primary School No. 112) 251 Faraday Street, Carlton	-	-	-	-	Yes Ref No H1625	Yes	No
HO884	Queen Elizabeth Maternal & Child Health Centre, 52-112 Keppel Street, 455-495 Cardigan Street & 960 Swanston Street, Carlton	-	-	-	-	Yes Ref No H1813	Yes	No
HO59	The 60L Green Building 62 Leicester St, Carlton	Yes	No	No	No	No	No	No
HO62	Pattison Terrace 148-152 Leicester St, Carlton	Yes	No	No	No	No	No	No
HO85	Carlton Inn 154-160 Leicester Street, Carlton (Alternate address is 175 Pelham St, Carlton)	Yes	No	No	No	No	No	No
HO1131	Former Astral Motor Wheel Works	Yes	No	No	No	No	No	No

PS map ref	Heritage place	External paint controls apply?	alteration	Tree controls apply?	Outbuildings or fences not exempt under Clause 43.01-4	Included on the Victorian Heritage Register under the Heritage Act 2017?	Prohibited uses permitted?	Aboriginal heritage place?
	51-61 Leicester Street, Carlton							
HO63	Former Factory & Residence 119-125 Leicester St, Carlton	Yes	No	No	No	No	No	No
HO1132	Former Factory 135-139 Leicester Street, Carlton	Yes	No	No	No	No	No	No
HO64	1-31 Lygon St, Carlton	Yes	No	No	No	No	No	No
HO65	St Judes Anglican Church, 349-371 Lygon Street, 221-239 Palmerston Street & 2-34 Keppel Street, Carlton	-	-	-	-	Yes Ref No H14	Yes	No
HO68	Trades Hall, 2 Lygon Street & 172 Victoria Street, Carlton	-	-	-	-	Yes Ref No H663	Yes	No
HO66	Lygon Buildings, 98-126 Lygon Street and 68-72 Queensberry Street, Carlton	-	-	-	-	Yes Ref No H406	Yes	No
HO67	Holdsworth Buildings, 380 Lygon St, Carlton	-	-	-	-	Yes Ref No H74	Yes	No
HO885	Former Carlton Creche, 101-111 Neill Street, Carlton	-	-	-	-	Yes Ref No H1864	Yes	No
HO70	16-22 Orr St, Carlton	Yes	No	No	No	No	No	No
HO71	22-24 Palmerston St, Carlton	Yes	No	No	No	No	No	No
HO976	Church of All Nations and Organ, 180 Palmerston St, Carlton	-	-	-	-	Yes Ref No H2179	Yes	No
HO81	5-21 Pelham St, Carlton	Yes	No	No	No	No	No	No

PS map ref	Heritage place	paint	Internal alteration controls apply?	Tree controls apply?		the Victorian Heritage	Prohibited uses permitted?	Aboriginal heritage place?
HO84	Former C Huppert & Co. Factory 157-163 Pelham St, Carlton	Yes	No	No	No	No	No	No
HO82	96 Pelham St, Carlton	Yes	No	No	No	No	No	No
HO83	Former Residence 226 Pelham St, Carlton	Yes	No	No	No	No	No	No
HO1159	House 228 Pelham Street, Melbourne	Yes	No	No	No	No	No	No
HO926	Cast Iron Urinal, Queensberry Street – North Side, East of Elizabeth Street, Carlton	-	-	-	-	Yes Ref No H2137	No	No
HO927	Cast Iron Urinal, Queensberry Street –South Side, West of Swanston Street, Carlton	-	-	-	-	Yes Ref No H2138	No	No
HO87	19 Queensberry St, Carlton	Yes	No	No	No	No	No	No
HO88	Dalmeny House, 21 Queensberry St, Carlton	-	-	-	-	Yes Ref No H525	Yes	No
HO89	Cramond House, 23 Queensberry St and 4-12 Elm Tree Place, Carlton	-	-	-	-	Yes Ref No H482	Yes	No
HO90	59 Queensberry St, Carlton	Yes	No	No	No	No	No	No
HO91	133-135 Queensberry St, Carlton	Yes	No	No	No	No	No	No
HO1136	Former Factory 225-227 Queensberry Street, Carlton	Yes	No	No	No	No	No	No
HO94	Former Independent Mission Hall 229 Queensberry St, Carlton	Yes	No	No	No	No	No	No

PS map ref	Heritage place	External paint controls apply?	alteration	Tree controls apply?	Outbuildings or fences not exempt under Clause 43.01-4	Included on the Victorian Heritage Register under the Heritage Act 2017?	Prohibited uses permitted?	Aboriginal heritage place?
HO95	Former Mills Hotel	Yes	No	No	No	No	No	No
	259 Queensberry St, Carlton							
HO96	106-108 Queensberry St, Carlton	Yes	No	No	No	No	No	No
HO97	128-140 Queensberry St, Carlton	Yes	No	No	No	No	No	No
HO807	144-146 Queensberry St, Carlton	Yes	No	No	No	No	No	No
HO1134	Former Paton's Brake Replacement Factory 198-202 Queensberry street, Carlton	Yes	No	No	No	No	No	No
HO99	Shop 210 Queensberry St, Carlton	Yes	No	No	No	No	No	No
HO1135	Carlton Tram Substation 214-222 Queensberry Street, Carlton	-	-	-	-	Yes Ref No H2325	Yes	No
HO93	Former Primary School No. 2365 224 Queensberry St, Carlton	-	-	-	-	Yes Ref No H970	Yes	No
HO102	Public Urinal, Queensberry St, Carlton	Yes	No	No	No	No	No	No
HO103	25-27 Rathdowne St, Carlton	Yes	No	No	No	No	No	No
HO809	29-31 Rathdowne St, Carlton	Yes	No	No	No	No	No	No
HO104	49 Rathdowne St, Carlton	Yes	No	No	No	No	No	No
HO105	Former Presbyterian Manse, 97-105 Rathdowne Street, Carlton	-	-	-	-	Yes Ref No H17	Yes	No
HO106	Primary School No. 2605, 201-231 Rathdowne St, Carlton	-	-	-	-	Yes Ref No H1624	Yes	No

PS map ref	Heritage place	External paint controls apply?	alteration	Tree controls apply?	Outbuildings or fences not exempt under Clause 43.01-4	the Victorian Heritage	Prohibited uses permitted?	Aboriginal heritage place?
HO107	Sacred Heart Catholic Church, 169-199 Rathdowne Street, 2-40 Pelham Street &154-184 Drummond Street, Carlton	-	-	-	-	Yes Ref No H16	Yes	No
HO108	Queensberry Hotel 593 Swanston St, Carlton	Yes	No	No	No	No	No	No
HO810	Shop 599 Swanston St, Carlton	Yes	No	No	No	No	No	No
HO110	625-629 Swanston St, Carlton	Yes	No	No	No	No	No	No
HO111	466 Swanston St, Carlton	Yes	No	No	No	No	No	No
HO112	508-512 Swanston St, Carlton	Yes	No	No	No	No	No	No
HO113	554-556 Swanston St, Carlton	Yes	No	No	No	No	No	No
HO811	630 Swanston St, Carlton	Yes	No	No	No	No	No	No
HO115	Former No 3 Carlton Fire Station, 644-658 Swanston St, Carlton	-	-	-	-	Yes Ref No H1320	Yes	No
HO116	676-682 Swanston St, Carlton	Yes	No	No	No	No	No	No
HO117	784-786 Swanston St, Carlton	Yes	No	No	No	No	No	No
HO912	Residence, 896-898 Swanston Street, Carlton	-	-	-	-	Yes Ref No H95	Yes	No
HO1299	Plumbers and Gasfitters Union Building, 50-52 Victoria Street, Carlton	-	-	-	-	Yes Ref No H2307	Yes	No
HO118	68-72 Victoria St, Carlton	Yes	No	No	No	No	No	No
	EAST MELBOURNE/ JOLIMONT							

PS map ref	Heritage place	External paint controls apply?	alteration	Tree controls apply?	Outbuildings or fences not exempt under Clause 43.01-4	the Victorian Heritage	Prohibited uses permitted?	Aboriginal heritage place?
HO928	Mary Mackillop House,348-362 Albert Street, East Melbourne	-	-	-	-	Yes Ref No H1062	Yes	No
HO120	402-406 Albert St, East Melbourne	Yes	No	No	No	No	No	No
HO121	Terrace, 408 Albert St, East Melbourne	-	-	-	-	Yes Ref No H851	Yes	No
HO122	Victorian Artists Society, 428-430 Albert St, East Melbourne	-	-	-	-	Yes Ref No H634	Yes	No
HO123	Former Baptist Church House, 486-492 Albert St, East Melbourne	-	-	-	-	Yes Ref No H3	Yes	No
HO124	East Melbourne Synagogue, 494-500 Albert St, East Melbourne	-	-	-	-	Yes Ref No H495	Yes	No
HO125	494-508 Albert St, East Melbourne	Yes	No	No	No	No	No	No
HO128	Old Men's Shelter, Powlett Reserve, 61-67 Albert Street &150-152 Powlett Street, East Melbourne	-	-	-	-	Yes Ref No H945	Yes	No
HO129	St. Patricks Cathedral Precinct, 2-20 Gisborne Street, 2-60 Cathedral Place, 371-449 Albert Street, 7-9 Lansdowne Street, East Melbourne	-	-	-	-	Yes Ref No H8	Yes	No
HO890	Melbourne Cricket Ground, Brunton Ave, East Melbourne	-	-	-	-	Yes Ref No H1928	Yes	No
HO134	St. Hilda's House, 1-19 Clarendon St, East Melbourne	-	-	-	-	Yes Ref No H481	Yes	No
HO130	Philadelphia Robertson House (Mosspennoch), 22-40 Clarendon Street, East Melbourne	-	-	-	-	Yes Ref No H420	Yes	No

PS map ref	Heritage place	External paint controls apply?	Internal alteration controls apply?	Tree controls apply?	Outbuildings or fences not exempt under Clause 43.01-4	Included on the Victorian Heritage Register under the Heritage Act 2017?	Prohibited uses permitted?	Aboriginal heritage place?
HO131	Bishopscourt, 84-122 Clarendon St, East Melbourne	-	-	-	-	Yes Ref No H27	Yes	No
HO886	Freemasons Hospital,166 Clarendon Street, , East Melbourne	-	-	-	-	Yes Ref No H1972	Yes	No
HO132	Residence, 202-206 ClarendonSt, cnr Albert Street, East Melbourne	-	-	-	-	Yes Ref No H28	Yes	No
HO133	Clarendon Terrace, 208-212 Clarendon St, East Melbourne	-	-	-	-	Yes Ref No H29	Yes	No
HO136	Residence, 191-197 George St, East Melbourne	-	-	-	-	Yes Ref No H565	Yes	No
HO135	Braemar, 176-180 George St, East Melbourne	-	-	-	-	Yes Ref No H52	Yes	No
HO922	Ola Cohn House, 41-43 Gipps Street, East Melbourne	-	-	-	-	Yes Ref No H2002	Yes	No
HO986	Residence, 104 Gipps Street, East Melbourne	-	-	-	-	Yes Ref No H2131	Yes	No
HO138	Little Parndon, 159 Gipps St, East Melbourne	-	-	-	-	Yes Ref No H56	Yes	No
HO139	Town House, 179 Gipps St, East Melbourne	-	-	-	-	Yes Ref No H57	Yes	No
HO137	Nepean Terrace, 128-132 Gipps Street, East Melbourne	-	-	-	-	Yes Ref No H53	Yes	No

PS map ref	Heritage place	External paint controls apply?	Internal alteration controls apply?	Tree controls apply?	Outbuildings or fences not exempt under Clause 43.01-4	Included on the Victorian Heritage Register under the Heritage Act 2017?	Prohibited uses permitted?	Aboriginal heritage place?
HO142	St. Peters Eastern Hill Precinct, 13-19 Gisborne St & 453-479 Albert Street, East Melbourne	-	-	-	-	Yes Ref No H9	Yes	No
HO143	Eastern Hill Fire Station, 23-41 Gisborne Street, 446-476 Albert Street, & 108-122 Victoria Street, East Melbourne	-	-	-	-	Yes Ref No H1042	Yes	No
HO144	Town House, 115-117 Grey St, East Melbourne	-	-	-	-	Yes Ref No H58	Yes	No
HO145	Terrace, 128-132 Grey St, East Melbourne	-	-	-	-	Yes Ref No H59	Yes	No
HO929	Mercy Hospital,145-161 Grey Street, East Melbourne	-	-	-	-	Yes Ref No H1954	Yes	No
HO146	St. John's Church, 1251-1289 Hoddle Street, 576-594 Victoria Pde & 2-30 Albert Street, East Melbourne	-	-	-	-	Yes Ref No H757	Yes	No
HO147	Chandos, 42-48 Hotham St, East Melbourne	-	-	-	-	Yes Ref No H535	Yes	No
HO148	Queen Bess Row, 72-76 Hotham St, East Melbourne	-	-	-	-	Yes Ref No H602	Yes	No
HO149	Fairhall, 154-156 Hotham St, East Melbourne	-	-	-	-	Yes Ref No H60	Yes	No
HO887	Residence, 157 Hotham St, East Melbourne	-	-	-	-	Yes Ref No H61	Yes	No
HO150	Cyprus Terrace, 158 Hotham St, East Melbourne	-	-	-	-	Yes Ref No H62	Yes	No

PS map ref	Heritage place	External paint controls apply?	Internal alteration controls apply?	Tree controls apply?	Outbuildings or fences not exempt under Clause 43.01-4	Included on the Victorian Heritage Register under the Heritage Act 2017?	Prohibited uses permitted?	Aboriginal heritage place?
HO151	Cyprus Terrace, 160 Hotham St, East Melbourne	-	-	-	-	Yes Ref No H63	Yes	No
HO152	Cyprus Terrace, 162 Hotham St, East Melbourne	-	-	-	-	Yes Ref No H64	Yes	No
HO153	Cyprus Terrace, 164 Hotham St, East Melbourne	-	-	-	-	Yes Ref No H65	Yes	No
HO192	Residence, 12 Jolimont Terrace, East Melbourne	-	-	-	-	Yes Ref No H513	Yes	No
HO193	Residence, 32-34 Jolimont Terrace, East Melbourne	-	-	-	-	Yes Ref No H514	Yes	No
HO154	Burlington Terrace, 15-27 Lansdowne Street & 384–400 Albert Street, East Melbourne	-	-	-	-	Yes Ref No H797	Yes	No
HO888	Tram Shelter, Cnr Macarthur St & St. Andrews Place, East Melbourne	-	-	-	-	Yes Ref No H1870	Yes	No
HO127	New Temple Church, 2-6 Morrison Place & 420-422 Albert Street, East Melbourne	-	-	-	-	Yes Ref No H852	Yes	No
HO160	Terrace, 8-10 Morrison Place, East Melbourne	-	-	-	-	Yes Ref No H853	Yes	No
HO161	Terrace, 14-18 Morrison Place, East Melbourne	-	-	-	-	Yes Ref No H854	Yes	No
HO162	Terrace, 20 Morrison Place, East Melbourne	-	-	-	-	Yes Ref No H855	Yes	No

PS map ref	Heritage place	External paint controls apply?	Internal alteration controls apply?	Tree controls apply?	Outbuildings or fences not exempt under Clause 43.01-4	the Victorian Heritage	Prohibited uses permitted?	Aboriginal heritage place?
HO163	Terrace, 22 Morrison Place, East Melbourne	-	-	-	-	Yes Ref No H856	Yes	No
HO164	Aubrey Bowen Wing, Royal Vict. Eye & Ear Hospital, Morrison Place, East Melbourne	-	-	-	-	Yes Ref No H1724	Yes	No
HO930	Cast Iron Urinal, Nicholson Street, East Melbourne	-	-	-	-	Yes Ref No H2149	No	No
HO165	ICI House, 1-4 Nicholson St & 510-532 Albert St, East Melbourne	-	-	-	-	Yes Ref No H786	Yes	No
HO166	Tasma Terrace, 2-12 Parliament Place & 34-40 St Andrews Place, East Melbourne	-	-	-	-	Yes Ref No H1025	Yes	No
HO167	Lutheran Church, 22-36 Parliament Place & 65-75 Cathedral Place, East Melbourne	-	-	-	-	Yes Ref No H15	Yes	No
HO168	Foynes, 52 Powlett St, East Melbourne	-	-	-	-	Yes Ref No H499	Yes	No
HO169	Eastcourt, 54 Powlett St, East Melbourne	-	-	-	-	Yes Ref No H87	Yes	No
HO170	Canterbury Terrace, 82-112 Powlett St, East Melbourne	-	-	-	-	Yes Ref No H454	Yes	No
HO171	Residence, 130 Powlett St, East Melbourne	-	-	-	-	Yes Ref No H88	Yes	No
HO172	The Opera House, 138 Powlett St, East Melbourne	-	-	-	-	Yes Ref No H89	Yes	No

PS map ref	Heritage place	External paint controls apply?	Internal alteration controls apply?	Tree controls apply?	Outbuildings or fences not exempt under Clause 43.01-4	Included on the Victorian Heritage Register under the Heritage Act 2017?	Prohibited uses permitted?	Aboriginal heritage place?
HO889	East Collingwood Rifles Volunteer Orderly Room, 172-188 Powlett Street, East Melbourne	-	-	-	-	Yes Ref No H1801	Yes	No
HO174	Treasury Reserve Precinct, 3 Treasury Place, & St Andrews Place & Macarthur Street &2 Treasury Place, East Melbourne, and Spring Street & 1 Treasury Place &1 Macarthur Place, Melbourne	-	-	-	-	Yes Ref No H1526	Yes	No
HO931	Gordon Reserve, Spring Street and Macarthur Street, East Melbourne	-	-	-	-	Yes Ref No H47	Yes	No
HO188	Former Salvation Army Training Garrison, 68-88 Victoria Pde, East Melbourne	-	-	-	-	Yes Ref No H554	Yes	No
HO179	Terrace, 146-148 Victoria Pde, East Melbourne	-	-	-	-	Yes Ref No H857	Yes	No
HO180	Terrace, 150 Victoria Pde, East Melbourne	-	-	-	-	Yes Ref No H858	Yes	No
HO812	152 Victoria Pde, East Melbourne	Yes	No	No	No	No	No	No
HO813	160 Victoria Pde, East Melbourne	Yes	No	No	No	No	No	No
HO181	Ardee, 162-166 Victoria Pde, East Melbourne	-	-	-	-	Yes Ref No H859	Yes	No
HO182	Ensor, 168-172 Victoria Pde, East Melbourne	-	-	-	-	Yes Ref No H860	Yes	No
HO183	Church of the Holy Annunciation Evangelismos, 186-196 Victoria Parade, East Melbourne	-	-	-	-	Yes Ref No H532	Yes	No

PS map ref	Heritage place	External paint controls apply?	Internal alteration controls apply?	Tree controls apply?	Outbuildings or fences not exempt under Clause 43.01-4	the Victorian Heritage	Prohibited uses permitted?	Aboriginal heritage place?
HO184	Cathedral College, Former Christian Brothers College 'Parade', 256-278 Victoria Parade, East Melbourne	-	-	-	-	Yes Ref No H20	Yes	No
HO185	Terrace, 352-354 Victoria Pde, East Melbourne	-	-	-	-	Yes Ref No H638	Yes	No
HO186	Terrace, 356-358 Victoria Pde, East Melbourne	-	-	-	-	Yes Ref No H639	Yes	No
HO187	Former Victoria Brewery, 388-442 Victoria Parade, 148-200 Albert St &187-225 Powlett St, East Melbourne	-	-	-	-	Yes Ref No H624	Yes	No
HO189	Ornamental Tramway Overhead Poles, Victoria Pde, East Melbourne (see also HO299)	-	-	-	-	Yes Ref No H1023	Yes	No
HO173	Former Yarra Park Primary School No. 1406, 2-40 Webb Lane, East Melbourne	-	-	-	-	Yes Ref No H768	Yes	No
HO194	Yarra Park & Former Grand Rank Cabman's Shelter near Footbridge, Wellington Pde and Punt Rd and Vale St and Jolimont Tce and Brunton Ave and Jolimont St, East Melbourne The heritage place includes Two Aboriginal Scarred Trees Yarra Park	-	-	-	-	Yes Ref No H849 & Ref No H2251	Yes	No
HO190	Elizabeth House, 86-92 Wellington Pde, East Melbourne	-	-	-	-	Yes Ref No H102	Yes	
HO921	Jolimont Square, 95-133 Wellington Pde south and 49-55 Charles St and 50-62 Agnes St, East Melbourne	-	-	-	-	Yes Ref No H2009	Yes	No
HO191	Virginia, 116 Wellington Pde, East Melbourne	-	-	-	-	Yes	Yes	No

PS map ref	Heritage place	External paint controls apply?	alteration	Tree controls apply?	Outbuildings or fences not exempt under Clause 43.01-4	Included on the Victorian Heritage Register under the Heritage Act 2017?	Prohibited uses permitted?	Aboriginal heritage place?
						Ref No H103		
	FLEMINGTON							
HO221	Royal Agricultural Showgrounds, 300 Epsom Road, Flemington The heritage place includes Cape Chestnut tree (Calodendron Capense)	-	-	-	-	Yes Ref No H1329	Yes	No
HO272	Flemington Racecourse, Epsom Road and Smithfield Road, Flemington	-	-	-	-	Yes Ref No H2220	Yes	No
	KENSINGTON							
HO1091	Kimpton & Sons Barastoc Products Provender Mill, later part Gaston Bros P/L work site	Yes	No	No	No	No	No	No
	Part 329-351 Arden Street, Kensington							
HO195	Alfred Lawrence & Co Ltd offices and warehouse 13-19 Barrett St, Kensington	Yes	No	No	No	No	No	No
HO1097	Limb Scurry & Limb and Alfred Lawrence Laboratories and works 29-37 Barrett Street, Kensington (including alternate address 43 Bruce Street, Kensington)	Yes	No	No	No	No	No	No
HO195	13 Barrett St, Kensington	Yes	No	No	No	No	No	No
HO198	17 Bayswater Road, Kensington	Yes	No	No	No	No	No	No
HO199	21-29 Bayswater Road, Kensington	Yes	No	No	No	No	No	No
HO200	33-39 Bayswater Road, Kensington	Yes	No	No	No	No	No	No
HO201	59Bayswater Road, Kensington	Yes	No	No	No	No	No	No

PS map ref	Heritage place	External paint controls apply?	alteration	Tree controls apply?	Outbuildings or fences not exempt under Clause 43.01-4	Included on the Victorian Heritage Register under the Heritage Act 2017?	Prohibited uses permitted?	Aboriginal heritage place?
HO202	71-75 Bayswater Road, Kensington	Yes	No	No	No	No	No	No
HO204	83 Bayswater Road, Kensington	Yes	No	No	No	No	No	No
HO205	2 Bayswater Road, Kensington	Yes	No	No	No	No	No	No
HO206	16-18 Bayswater Road, Kensington	Yes	No	No	No	No	No	No
HO207	24-26 Bayswater Road, Kensington	Yes	No	No	No	No	No	No
HO208	34-38 Bayswater Road, Kensington	Yes	No	No	No	No	No	No
HO209	42-44 Bayswater Road, Kensington	Yes	No	No	No	No	No	No
HO210	62-68 Bayswater Road, Kensington	Yes	No	No	No	No	No	No
HO815	72-76 Bayswater Road, Kensington	Yes	No	No	No	No	No	No
HO211	90-98 Bayswater Road, Kensington	Yes	No	No	No	No	No	No
HO863	Railway Bridge, Bellair St, Kensington	Yes	No	No	No	No	No	No
HO1098	Railway gravitation shunting yards retaining wall and two Canary Island palms which includes land within the Tree Protection Zone which is calculated as being twelve times the measured trunk diameter	Yes	No	Yes	No	No	No	No
	East side of Bellair Street, Kensington							
HO1100	Victorian Railways Kensington Signal Box and Pepper Tree which includes land within the Tree Protection Zone which is calculated as being twelve times the measured trunk diameter	Yes	No	Yes	No	No	No	No
	Bellair Street							
HO960	2 Bellair Street, Kensington Railway Station, Kensington	Yes	No	No	No	No	No	No

PS map ref	Heritage place	External paint controls apply?	Internal alteration controls apply?	Tree controls apply?	Outbuildings or fences not exempt under Clause 43.01-4	the Victorian Heritage	Prohibited uses permitted?	Aboriginal heritage place?
HO973	Semaphore Rail Signals, Kensington	Yes	No	No	No	No	No	No
HO954	22 Bellair Street, former municipal offices, Kensington	Yes	No	No	No	No	No	No
HO955	114 Bellair Street, Kensington	Yes	No	No	No	No	No	No
HO956	Former Kensington Property Exchange, Office, Shop and Residences, 166-168 Bellair Street, Kensington	-	-	-	-	Yes Ref No H1204	Yes	No
HO215	1-3 Belmont Road, Kensington	Yes	No	No	No	No	No	No
HO217	7 Belmont Road, Kensington	Yes	No	No	No	No	No	No
HO816	5-7 Bruce Street, Kensington	Yes	No	No	No	No	No	No
HO867	Bridge Over Maribyrnong River at Dynon Road, Kensington	No	No	No	No	No	No	No
HO1162	Goldsbrough Row and Co. later Younghusband P/L Wool and Grain warehouses 2-50 Elizabeth Street, Kensington	Yes	No	No	No	No	No	No
HO262	Former Newmarket Saleyards & Abattoirs, Epsom Road & Smithfield Road, Kensington	-	-	-	-	Yes Ref No H1430	Yes	No
HO223	1-7 Epsom Road, Kensington	Yes	No	No	No	No	No	No
HO818	17-21 Epsom Road, Kensington	Yes	No	No	No	No	No	No
HO227	25 Epsom Road, Kensington	Yes	No	No	No	No	No	No
HO228	29-33 Epsom Road, Kensington	Yes	No	No	No	No	No	No
HO230	43 Epsom Road, Kensington	Yes	No	No	No	No	No	No
HO232	15 Gower Street, Kensington	Yes	No	No	No	No	No	No

PS map ref	Heritage place	External paint controls apply?	alteration	Tree controls apply?	Outbuildings or fences not exempt under Clause 43.01-4	Included on the Victorian Heritage Register under the Heritage Act 2017?	Prohibited uses permitted?	Aboriginal heritage place?
HO233	19 Gower Street, Kensington	Yes	No	No	No	No	No	No
HO234	27-37 Gower Street, Kensington	Yes	No	No	No	No	No	No
HO236	20-22 Gower Street, Kensington	Yes	No	No	No	No	No	No
HO237	5-9 Henry Street, Kensington	Yes	No	No	No	No	No	No
HO238	2-6 Henry Street, Kensington	Yes	No	No	No	No	No	No
HO239	1-39 Hobsons Road, Kensington	Yes	No	No	No	No	No	No
HO240	21-31 Kensington Road, Kensington	Yes	No	No	No	No	No	No
HO819	35 Kensington Road, Kensington	Yes	No	No	No	No	No	No
HO241	2-4 Kensington Road, Kensington	Yes	No	No	No	No	No	No
HO243	24-26 Kensington Road, Kensington	Yes	No	No	No	No	No	No
HO244	32-40 Kensington Road, Kensington	Yes	No	No	No	No	No	No
HO245	46-52 Kensington Road, Kensington	Yes	No	No	No	No	No	No
HO246	56 Kensington Road, Kensington	Yes	No	No	No	No	No	No
HO247	60-68 Kensington Road, Kensington	Yes	No	No	No	No	No	No
HO957	McCracken Street, Kensington Primary School No. 2374 (1880-1881), Kensington	Yes	No	No	No	No	No	No
HO251	R Lohn & Co Pty Ltd offices, factory and stores, later Kensington Community High School	Yes	No	No	No	No	No	No
	Part 369-391, 393-399 Macaulay Road, Kensington							
HO1094	Duncan & Yeo Wool Store later R Lohn & Co P/L warehouse precinct	Yes	No	No	No	No	No	No

PS map ref	Heritage place	External paint controls apply?	Internal alteration controls apply?	Tree controls apply?	Outbuildings or fences not exempt under Clause 43.01-4		Prohibited uses permitted?	Aboriginal heritage place?
	407-411 Macaulay Road, 43-51 Albermarle Street, Kensington							
HO253	Bell and Wilson wool store Part 435-451 Macaulay Road, Kensington	Yes	No	No	No	No	No	No
HO865	521 Macaulay Road, Kensington	Yes	No	No	No	No	No	No
HO866	537-539 Macaulay Road, Kensington	Yes	No	No	No	No	No	No
HO260	Foot Bridge, Maribyrnong River, Kensington	No	No	No	No	No	No	No
HO952	Nottingham / Collett Street, Kensington	Yes	No	No	No	No	No	No
HO1101	Racecourse Road Railway Bridge, Upfield line Racecourse Road, Kensington	Yes	No	No	No	No	No	No
HO959	Former Burge Bros Factory,135-157 Racecourse Road,, Kensington	-	-	-	-	Yes Ref No H1216	Yes	No
HO1172	201-223 Racecourse Road, Kensington	Yes	No	No	No	No	No	No
HO958	15-17 Rankins Road, Kensington	Yes	No	No	No	No	No	No
HO963	165 Rankins Road, Kensington - House	Yes	No	No	No	No	No	No
HO1173	25 Rankins Road Kensington Former returnes Sailors & Soldiers Imperial League of Australia	Yes	No	No	No	No	No	No
HO1174	43 Rankins Road, Kensington-shop & residence	Yes	No	No	No	No	No	No
HO1175	45 Rankins Road, Kensington-Bates shop and part residence	Yes	No	No	No	No	No	No
HO1176	47 Rankins Road, Kensington-Bates shop and part residence	Yes	No	No	No	No	No	No

PS map ref	Heritage place	External paint controls apply?	alteration	Tree controls apply?	Outbuildings or fences not exempt under Clause 43.01-4	Included on the Victorian Heritage Register under the Heritage Act 2017?	Prohibited uses permitted?	Aboriginal heritage place?
HO1177	49 Rankins Road, Kensington-Bates shop and part residence	Yes	No	No	No	No	No	No
HO1102	James Hill's factory and drop forge	Yes	No	No	No	No	No	No
	57-59 Robertson Street, Kensington							
HO1103	Crescent Manufacturing Company factory and offices later Cork & Seals P/L	Yes	No	No	No	No	No	No
	64-68 Stubbs Street, Kensington							
HO1104	Gibson & Son Pynerzone factory and offices, later Ross, Robbins P/L	Yes	No	No	No	No	No	No
	106-166 Stubbs Street, Kensington							
HO265	9 Westbourne Road, Kensington	Yes	No	No	No	No	No	No
HO266	17 Westbourne Road, Kensington	Yes	No	No	No	No	No	No
HO267	21-35 Westbourne Road & 2-6 Belmont Road, Kensington	Yes	No	No	No	No	No	No
HO268	43-45 Westbourne Road, Kensington	Yes	No	No	No	No	No	No
HO868	47-55 Westbourne Road, Kensington	Yes	No	No	No	No	No	No
HO269	59 Westbourne Road, Kensington	Yes	No	No	No	No	No	No
HO271	69 Westbourne Road, Kensington	Yes	No	No	No	No	No	No
	NORTH MELBOURNE							
HO283	Former Cable Tram Engine House and Cable Tram Track Formation, 187-201 Abbotsford St, North Melbourne	-	-	-	-	Yes Ref No H988	Yes	No
HO284	480-482 Abbotsford St, North Melbourne	Yes	No	No	No	No	Yes	No
HO1105	Farrell' s stables	Yes	No	No	No	No	No	No

PS map ref	Heritage place	External paint controls apply?	Internal alteration controls apply?	Tree controls apply?	Outbuildings or fences not exempt under Clause 43.01-4	Included on the Victorian Heritage Register under the Heritage Act 2017?	Prohibited uses permitted?	Aboriginal heritage place?
	Part 59-101 Alfred Street North Melbourne							
HO1106	Hotham Cricket Ground, later Recreation Reserve, later North Melbourne Recreation Reserve, also North Melbourne football ground and Arden Street Oval. The heritage place is the oval and ramped margins only	No	No	No	No	No	No	No
	204-206 Arden Street, North Melbourne							
	(historic address is part 1-39 Macaulay Road, North Melbourne)							
HO288	Former Metropolitan Meat Market, 1-3 Blackwood Street & 36-54 Courtney Street, North Melbourne	-	-	-	-	Yes Ref No H42	Yes	No
HO287	Former Shops	Yes	No	No	No	No	No	No
	13-15 Blackwood St, North Melbourne							
HO1108	Kensington Hotel, former	Yes	No	No	No	No	No	No
	2 Boundary Road, North Melbourne							
HO1109	Scrubb & Co Ammonia works, later Hotham or North Melbourne Community Centre	Yes	No	No	No	No	No	No
	Part, 49-53 Buncle Street, North Melbourne							
HO289	Brassey House, 111-115 Chapman St & 464 Abbotsford St, North Melbourne	-	-	-	-	Yes Ref No H26	Yes	No
HO290	Former factory	Yes	No	No	No	No	No	No
	30-32 Courtney St, North Melbourne							
HO1137	Former Robert Burns Hotel	Yes	No	No	No	No	No	No
	34 Courtney Street, North Melbourne							
HO291	56-58 Courtney St, North Melbourne	Yes	No	No	No	No	No	No

PS map ref	Heritage place	External paint controls apply?	Internal alteration controls apply?	Tree controls apply?	Outbuildings or fences not exempt under Clause 43.01-4		Prohibited uses permitted?	Aboriginal heritage place?
HO1138	Three Basalt Cottages	Yes	No	No	No	No	No	No
	Part (front) 64 Courtney Street and 1A Hotham Place North Melbourne							
	(alternate address 60-62 Courtney Street, North Melbourne)							
HO292	Former Presbyterian Union Memorial Church Complex, 49-61 Curzon Street, 2-22 Elm Street, 579-589 Queensberry Street, North Melbourne	-	-	-	-	Yes Ref No H7	Yes	No
HO295	North Melbourne Primary School No. 1402, Errol Street, North Melbourne	Yes	No	No	No	No	No	No
HO1139	Former Exchange Hotel	Yes	No	No	No	No	No	No
	37 Flemington Road, North Melbourne							
HO1140	Chelsea House 55 Flemington Road, North Melbourne	Yes	No	No	No	No	No	No
HO1142	Pair of Shops	Yes	No	No	No	No	No	No
	65-67 Flemington Road, North Melbourne							
HO1143	Phillymore & Ballymore 91-93 Flemington Road, North Melbourne	Yes	No	No	No	No	No	No
HO1144	Villa	Yes	No	No	No	No	No	No
	95 Flemington Road, North Melbourne							
HO1145	Pair of Terrace Houses	Yes	No	No	No	No	No	No
	66-68 Harcourt Street, North Melbourne							
HO296	St Mary's Church of England, 147-177 Howard Street, 408-434 Queensberry Street & 204-208 Chetwynd Street, North Melbourne	-	-	-	-	Yes Ref No H10	Yes	No

PS map ref	Heritage place	External paint controls apply?	alteration	Tree controls apply?	Outbuildings or fences not exempt under Clause 43.01-4	Heritage	Prohibited uses permitted?	Aboriginal heritage place?
HO1110	Trevor Boiler & Engineering Co P/L offices and amenities  126-134 Langford Street, North Melbourne	Yes	No	No	No	No	No	No
HO1111	Melbourne City Council Electric Supply substation and coal yard, later CitiPower 146-166 Laurens Street, North Melbourne	Yes	No	No	No	No	No	No
HO286	North Melbourne Swimming Baths 1-39 Macaulay Road, North Melbourne	Yes	No	No	No	No	No	No
HO870	Former Melbourne Omnibus Company Stables, 36-58 Macaulay Road, North Melbourne.	-	-	-	-	Yes Ref No H1810	Yes	No
HO1112	Austral Manufacturing Co offices, showroom, workshop Part 36-58 Macaulay Road, North Melbourne	Yes	No	No	No	No	No	No
HO1113	Melbourne Gas Company gateway, wall and caretakers house  Part 98-166 Macaulay Road, North Melbourne	Yes	No	No	No	No	No	No
HO891	Gas Regulating House, 60-96 Macaulay Road, North Melbourne	-	-	-	-	Yes Ref No H1731	Yes	No
HO1114	Melbourne Electric Supply, later, Citywide substation 46 Mark Street, North Melbourne	Yes	No	No	No	No	No	No
HO1146	House 14 Mary Street, North Melbourne	Yes	No	No	No	No	No	No
HO1115	St Georges church hall (Anglican) & kindergarten, later St Albans Church of England	Yes	No	No	No	No	No	No

PS map ref	Heritage place	External paint controls apply?	alteration	Tree controls apply?	Outbuildings or fences not exempt under Clause 43.01-4	Included on the Victorian Heritage Register under the Heritage Act 2017?	Prohibited uses permitted?	Aboriginal heritage place?
	55-57 Melrose Street, North Melbourne							
HO1116	Shandon & Moher cottages or maisonettes 4-6 Munster Terrace, North Melbourne	Yes	No	No	No	No	No	No
HO298	Burbage Terrace 180-186 Peel Street, North Melbourne	Yes	No	No	No	No	No	No
HO299	Ornamental Tramway Overhead Poles, Peel St, North Melbourne(see also HO189)	-	-	-	-	Yes Ref No H1023	Yes	No
HO932	Cast Iron Urinal, Queensberry Street, North Melbourne	-	-	-	-	Yes Ref No H2139	No	No
HO987	Former North Melbourne Town Hall and Municipal Buildings, 513 Queensberry Street and 52-68 Errol Street, North Melbourne	-	-	-	-	Yes Ref No H2224	Yes	No
HO301	Melb. College of Printing & Graphic Arts, 603-615 Queensberry St, North Melbourne	-	-	-	-	Yes Ref No H1633	Yes	No
HO300	Residence, 596-598 Queensberry St, North Melbourne	-	-	-	-	Yes Ref No H91	Yes	No
HO953	Racecourse Road/Alfred Street, North Melbourne	Yes	No	No	No	No	No	No
HO473	Hamilton's, later Beckett's house 29 Stawell Street, North Melbourne	Yes	No	No	No	No	No	No
HO1117	Commonwealth Wool Store & Produce Company Ltd. Later Elder Smith & Co. Wool Stores 64-90 Sutton Street, North Melbourne	Yes	No	No	No	No	No	No
HO1118	Victoria Producers Co-operative Company Ltd. No. 5 Wools Store	Yes	No	No	No	No	No	No

PS map ref	Heritage place	External paint controls apply?	Internal alteration controls apply?	Tree controls apply?	Outbuildings or fences not exempt under Clause 43.01-4	Included on the Victorian Heritage Register under the Heritage Act 2017?	Prohibited uses permitted?	Aboriginal heritage place?
	Part 85-105 Sutton Street, North Melbourne							
HO304	Osborne House, 454-458 Victoria Street, North Melbourne	-	-	-	-	Yes Ref No H101	Yes	No
HO305	Mulcahy's Hotel 700-708 Victoria St, North Melbourne	Yes	No	No	No	No	No	No
HO306	Timber House 48-50 Villiers St, North Melbourne	Yes	No	No	No	No	No	No
HO871	Former Grain Store 11 Wreckyn Street, North Melbourne	Yes	No	No	No	No	No	No
	PARKVILLE							
HO898	Anzac Hall, Brens Drive, Royal Park, Parkville	-	-	-	-	Yes Ref No H1747	Yes	No
HO325	Former Royal Park Psychiatric Hospital, 1-99 Cade Way & 1-29 Manchester Lane &2-14 Kirrip Crescent, Parkville	-	-	-	-	Yes Ref No H2062	Yes	No
HO308	9-19 Church Street, Parkville	Yes	No	No	No	No	No	No
HO310	21-25 Church Street, Parkville	Yes	No	No	No	No	No	No
HO364	Melbourne Zoo (all land except for places included within the Victorian Heritage Register)	No	No	Yes - Eucalyptus camaldulensis River Red Gum (North East of Main Entrance)	Yes	No	No	Yes – Aboriginal Scar Tree

PS map ref	Heritage place	External paint controls apply?	Internal alteration controls apply?	Tree controls apply?	Outbuildings or fences not exempt under Clause 43.01-4	the Victorian Heritage	Prohibited uses permitted?	Aboriginal heritage place?
HO828	Royal Melbourne Zoological Gardens, Royal Park, Elliott Avenue, Parkville	-	-	-	-	Yes Ref No H1074	Yes	-
HO363	Carousel, Royal Melb. Zoological Gardens, Royal Park, Elliott Avenue, Parkville	-	-	-	-	Yes Ref No H1064	Yes	No
HO311	Parkville Post Office & Quarters, 69-73 Fitzgibbon Street & 27-37 Bayles St, Parkville	-	-	-	-	Yes Ref No H1167	Yes	No
HO1093	Royal Park, Flemington Road and Royal Parade and Gatehouse Street and The Avenue and Elliott Avenue and Park Street and Poplar Road and Macarthur Road and Oak Street and Brens Drive, Parkville	-	-	-	-	Yes Ref No H2337	Yes	No
HO895	Walmsley House, 1 Gatehouse Street, Parkville	-	-	-	-	Yes Ref No H1946	Yes	No
HO313	39 Manningham Street, Parkville	Yes	No	No	No	No	No	No
HO933	Women's Dressing Pavilion, Old Poplar Road, Parkville	-	-	-	-	Yes Ref No H1585	No	No
HO314	Mentone, 81 Park Drive, Parkville	-	-	-	-	Yes Ref No H86	Yes	No
HO896	Wardlow, 114-118 Park Drive & 39-43 Degraves Street, Parkville	-	-	-	-	Yes Ref No H1922	Yes	No
HO897	Jennerian Building, CSL Ltd, 45 Poplar Road, Parkville	-	-	-	-	Yes Ref No H1794	Yes	No
HO315	North West Hospital, Parkville Campus, 36-56 Poplar Road, Parkville	-	-	-	-	Yes Ref No H1725	Yes	No

PS map ref	Heritage place	External paint controls apply?	Internal alteration controls apply?	Tree controls apply?	Outbuildings or fences not exempt under Clause 43.01-4		Prohibited uses permitted?	Aboriginal heritage place?
HO977	Royal Parade, Royal Parade, Parkville and Carlton North, and Elizabeth Street, Melbourne	-	-	-	-	Yes Ref No H2198	Yes	No
HO312	Former College Church, 149 Royal Parade, Parkville	-	-	-	-	Yes Ref No H394	Yes	No
HO316	Former Police Station Complex, 155 Royal Parade, Parkville	-	-	-	-	Yes Ref No H1545	Yes	No
HO321	Parkville Uniting Church, 171 Royal Parade, Parkville	Yes	No	No	No	No	No	No
HO317	Deloraine Terrace, 499-507 Royal Parade, Parkville	-	-	-	-	Yes Ref No H98	Yes	No
HO318	Auld Reekie, 509-513 Royal Parade, Parkville	-	-	-	-	Yes Ref No H483	Yes	No
HO319	Nocklofty, 551-559 Royal Parade, Parkville	-	-	-	-	Yes Ref No H456	Yes	No
HO978	University High School, 77 Story Street, Parkville	-	-	-	-	Yes Ref No H2183	Yes	No
HO322	Selvetta, 22 The Avenue, Parkville	-	-	-	-	Yes Ref No H99	Yes	No
	MELBOURNE UNIVERSITY							
HO323	Ormond College, The University of Melbourne, 29-55 College Cres, Parkville	-	-	-	-	Yes Ref No H728	Yes	No

PS map ref	Heritage place	External paint controls apply?	Internal alteration controls apply?	Tree controls apply?	Outbuildings or fences not exempt under Clause 43.01-4	Included on the Victorian Heritage Register under the Heritage Act 2017?	Prohibited uses permitted?	Aboriginal heritage place?
HO324	1888 Building, Part of Former Melbourne Teachers College, The University of Melbourne,156-292 Grattan Street Parkville	-	-	-	-	Yes Ref No H1508	Yes	No
HO988	Part of Former Melbourne Teachers College, The University of Melbourne,156-292 Grattan Street Parkville	No	No	No	No	No	No	No
HO326	Beaurepaire Centre, The University of Melbourne, 156-292 Grattan Street, Parkville	-	-	-	-	Yes Ref No H1045	Yes	No
HO327	Behan Building, Trinity College, Royal Parade, Parkville	Yes	No	No	No	No	No	No
HO328	Clarke Building, Trinity College, The University of Melbourne, Royal Parade, Parkville	-	-	-	-	Yes Ref No H100	Yes	No
HO329	Botany Building, Uni of Melbourne (Excluding North Wing)	Yes	No	No	No	No	No	No
HO330	Chemistry Building, Uni of Melbourne (Excluding East Wing)	Yes	No	No	No	No	No	No
HO331	Colonial Bank Door, Uni of Melbourne	Yes	No	No	No	No	No	No
HO332	Conservatorium of Music & Melba Hall, The University of Melbourne, 156-292 Grattan Street, Parkville	-	-	-	-	Yes Ref No H925	Yes	No
HO333	Cricket Pavilion & Scoreboard, Uni of Melbourne	Yes	No	No	No	No	No	No
HO334	Walter Boas Building, (Former CSIRO Science Blg), Uni of Melbourne	Yes	No	No	No	No	No	No
HO335	Former Bank Façade (Old Commerce Building), Uni of Melbourne	Yes	No	No	No	No	No	No

PS map ref	Heritage place	External paint controls apply?	alteration	Tree controls apply?	Outbuildings or fences not exempt under Clause 43.01-4		Prohibited uses permitted?	Aboriginal heritage place?
HO336	Former National Museum (Student Union Blg), Uni of Melbourne	Yes	No	No	No	No	No	No
HO338	Gatekeepers Cottage (excluding 1962 extension), The University of Melbourne, 156-292 Grattan Street, Parkville	-	-	-	-	Yes Ref No H919	Yes	No
HO339	Grainger Museum, The University of Melbourne, 156-292 Grattan Street, Parkville	-	-	-	-	Yes Ref No H875	Yes	No
HO340	Janet Clarke Hall, The University of Melbourne, 57-63 College Crescent , Parkville	-	-	-	-	Yes Ref No H2334	Yes	No
HO341	Natural Philosophy Blg, Uni of Melbourne	Yes	No	No	No	No	No	No
HO342	Law School Building & Old Quadrangle, The University of Melbourne, 156-292 Grattan Street, Parkville	-	-	-	-	Yes Ref No H920	Yes	No
	Old Arts Building, The University of Melbourne, 156 –292 Grattan Street, Parkville	-	-	-	-	Yes Ref No H924	Yes	No
	Old Physics Conference Room & Gallery, The University of Melbourne, 156-292 Grattan Street, Parkville	-	-	-	-	Yes Ref No H923	Yes	No
	Underground Car Park, The University of Melbourne, 156-292 Grattan Street, Parkville	-	-	-	-	Yes Ref No H1004	Yes	No
HO343	Main Entrance Gates (Gate 6), Pillars & Fence, The University of Melbourne, 156-292 Grattan Street, Parkville	-	-	-	-	Yes Ref No H918	Yes	No
HO344	Newman College, The University of Melbourne, 871-945 Swanston Street, Parkville	-	-	-	-	Yes Ref No H21	Yes	No

PS map ref	Heritage place	External paint controls apply?	Internal alteration controls apply?	Tree controls apply?	Outbuildings or fences not exempt under Clause 43.01-4	Included on the Victorian Heritage Register under the Heritage Act 2017?	Prohibited uses permitted?	Aboriginal heritage place?
HO346	Old Engineering Blg (1899 section only), The University of Melbourne, 156-292 Grattan Street, Parkville	Yes	No	No	No	No	No	No
HO347	Old Geology Blg (northern section only), Uni of Melbourne	Yes	No	No	No	No	No	No
HO348	Old Pathology Building (exluding the Physics annex), The University of Melbourne, 156-292 Grattan Street, Parkville	-	-	-	-	Yes Ref No H922	Yes	No
HO350	Baldwin Spencer Building, (Old Zoology), The University of Melbourne, 156-292 Grattan Street, Parkville	-	-	-	-	Yes Ref No H921	Yes	No
HO352	Queens College Main Wings, Uni of Melbourne	Yes	No	No	No	No	No	No
HO354	Squash Courts, Trinity College, Royal Parade, Parkville	Yes	No	No	No	No	No	No
HO355	Systems Garden Tower, Uni of Melbourne	Yes	No	No	No	No	No	No
HO357	Trinity Chapel & College, Trinity College, Royal Parade, Parkville	Yes	No	No	No	No	No	No
HO360	University House, Uni of Melbourne	Yes	No	No	No	No	No	No
HO361	Wilson Hall, The University of Melbourne, 156-292 Grattan Street, Parkville	-	-	-	-	Yes Ref No H1012	Yes	No
HO362	Northern Market Reserve Wall, Storey St & Flemington Rd & Park Drive, Parkville	-	-	-	-	Yes Ref No H1920	No	No
HO820	Richard Berry Building, Uni of Melbourne	Yes	No	No	No	No	No	No
HO821	Vice Chancellor's House, The University of Melbourne, 156-292 Grattan Street, Parkville	-	-	-	-	Yes Ref No H1003	Yes	No

PS map ref	Heritage place	External paint controls apply?	Internal alteration controls apply?	Tree controls apply?	Outbuildings or fences not exempt under Clause 43.01-4		Prohibited uses permitted?	Aboriginal heritage place?
HO872	Agriculture and Forestry Building, The University of Melbourne	Yes	No	No	No	No	No	No
	SOUTH MELBOURNE / SOUTHBANK / DOCKLANDS/ PORT MELBOURNE							
HO1215	Electricity substation thematic group:	Yes	No	No	No	No	No	No
Interim control	99A Sturt Street, Southbank							
Expiry date:	79 Fawkner Street, Southbank							
31/01/2020	33 Hancock Street, Southbank							
	7 Moray Street, Southbank							
	181 Sturt Street, Southbank							
	Incorporated document:							
	Southbank Heritage Inventory, Feburary 2018							
	Statement of Significance:							
	Southbank Statements of Significance, Feburary 2018							
HO1216	Bluestone pitched laneways group:	Yes	No	No	No	No	No	No
Expiry date: 31/01/2020	<ul> <li>Anthony Lane SML246 between Coventry Street and Dorcas Street, Southbank</li> </ul>							
5 <b>5 2020</b>	<ul> <li>Blakeney Place SML639 off Clarendon Street, Southbank</li> </ul>							
	lane off Catherine Street SM0477 between 18-24 Moray Street and 245-251 City Road, Southbank							
	lane off City Road SM0199 from City Road, Southbank							
	<ul> <li>lane off Clarendon Street SM0337, adjacent to 54 Clarendon Street, Southbank</li> </ul>							

PS map ref	Heritage place	External paint controls apply?	alteration	Tree controls apply?	Outbuildings or fences not exempt under Clause 43.01-4	the Victorian Heritage	Prohibited uses permitted?	Aboriginal heritage place?
	Fawkner Street between Southbank     Boulevard and Power Strreet, Southbank							
	<ul> <li>Haig Lane between Kings Way and Clarke Street, Southbank</li> </ul>							
	<ul> <li>lane off Hancock Street SM549 between 11</li> <li>15 Hancock Street, Southbank</li> </ul>							
	<ul> <li>lane off Power Street PL5195, to 173 City Road, Southbank</li> </ul>							
	■ Wells Place SML609, Sml 247 and Sml 248 from Dodds Street and between Wells Street and Anthony Lane, Southbank							
	Incorporated document:							
	Southbank Heritage Inventory, Feburary 2018							
	Statement of Significance:							
	Southbank Statements of Significance, Feburary 2018							
HO1218 Expiry date:	New St John's Lutheran Church, 20 City Road, Southbank	Yes	Yes	No	No	No	No	No
31/01/2020	Incorporated document:							
002020	Southbank Heritage Inventory, Feburary 2018							
	Statement of Significance:							
	Southbank Statements of Significance, Feburary 2018							
HO366	115-141 City Road, Sth Melbourne	Yes	No	No	No	No	No	No
HO367	157-165 City Road, Sth Melbourne	Yes	No	No	No	No	No	No
HO368	171 City Road, Sth Melbourne	Yes	No	No	No	No	No	No

PS map ref	Heritage place	External paint controls apply?	Internal alteration controls apply?	Tree controls apply?	Outbuildings or fences not exempt under Clause 43.01-4	Included on the Victorian Heritage Register under the Heritage Act 2017?	Prohibited uses permitted?	Aboriginal heritage place?
HO369	J H Boyd Girls High School, 207-229 City Road, Southbank	-	-	-	-	Yes Ref No H769	Yes	No
HO370	235-237 City Road, Sth Melbourne	Yes	No	No	No	No	No	No
HO371	269-271 City Road, Sth Melbourne	Yes	No	No	No	No	No	No
HO374	272 City Road, Sth Melbourne	Yes	No	No	No	No	No	No
HO375	278- 282 City Road, Sth Melbourne	Yes	No	No	No	No	No	No
HO376	300 City Road, Sth Melbourne	Yes	No	No	No	No	No	No
HO1222 Expiry date:	Eckersley & Sons, 93-103 Clarendon Street, Southbank	Yes	No	No	No	No	No	No
31/01/2020	Incorporated document:							
	Southbank Heritage Inventory, Feburary 2018							
	Statement of Significance:							
	Southbank Statements of Significance, Feburary 2018							
HO1223 Expiry date:	Melbourne and Metropolitan Tramways Board Electricity Substation 'S', 67-69 Clarke Street, Southbank	Yes	No	No	No	No	No	No
31/01/2020	Incorporated document:							
	Southbank Heritage Inventory, Feburary 2018							
	Statement of Significance:							
	Southbank Statements of Significance, Feburary 2018							
HO764	Duke & Orr's Dry Dock, 1-27 South Wharf Promenade, South Wharf and	-	-	-	-	Yes	Yes	No

PS map ref	Heritage place	External paint controls apply?	alteration	Tree controls apply?	Outbuildings or fences not exempt under Clause 43.01-4	the Victorian Heritage	Prohibited uses permitted?	Aboriginal heritage place?
	Cargo Sheds, 4,5,6,7,8,9, 4-9 South Wharf Road, South Wharf					Ref No H1096 & Ref No H891		
HO377	109-117 Clarendon Street, Sth Melbourne	Yes	No	No	No	No	No	No
HO765	Robur Tea Building, 28 Clarendon Street, Southbank	-	-	-	-	Yes Ref No H526	Yes	No
HO378	Clarendon St Bridge, Sth Melbourne	Yes	No	No	No	No	No	No
HO914	No. 2 Goods Shed, 707 Collins Street and 733 Bourke Street, Docklands	-	-	-	-	Yes Ref No H933	No	No
HO1224 Expiry date: 31/01/2020	Thornycroft (Aust) Ltd later Herald Sun Television Studio, 49-61 Coventry Street and 50 Dorcas Street, Southbank	Yes	No	No	No	No	No	No
	Incorporated document:							
	Southbank Heritage Inventory, Feburary 2018							
	Statement of Significance: Southbank Statements of Significance, Feburary 2018							
HO650	Missions to Seamen, 717 Flinders Street, Docklands	-	-	-	-	Yes Ref No H1496	Yes	No
HO918	Berth No. 5, North Wharf, 731-739 Flinders Street, Docklands	-	-	-	-	Yes Ref No H1798		
HO916	Queens Warehouse, 749-755 Collins Street, Docklands	-	-	-	-	Yes Ref No H1211	Yes	No

PS map ref	Heritage place	External paint controls apply?	Internal alteration controls apply?	Tree controls apply?	Outbuildings or fences not exempt under Clause 43.01-4	the Victorian Heritage	Prohibited uses permitted?	Aboriginal heritage place?
HO651	Retaining Wall, 614-666 Flinders Street, Docklands	-	-	-	-	Yes Ref No H932	No	No
HO380	46-48 Haig Street, Sth Melbourne	Yes	No	No	No	No	No	No
HO381	93 Kavanagh Street, Sth Melbourne	Yes	No	No	No	No	No	No
HO384	40-46 Kavanagh Street, Sth Melbourne	Yes	No	No	No	No	No	No
HO934	Former Commonwealth Aircraft Corporation Hangar, 344-370 Lorimer Street and 231-249 Todd Road,Port Melbourne	-	-	-	-	Yes Ref No H94	Yes	No
HO1200 Interim Control Expiry Date: 31/01/2020	Former Castlemaine Brewery, 107-127, 129-131, and 133 Queens Bridge Street, Southbank	Yes	Yes – uppermost two floors only of 129-131 Queens Bridge Street (tower)	No	No	No	No	No
HO1229 Expiry date: 31/01/2020	Robur Tea Company factory-warehouse, 107-127 Queens Bridge Street, Southbank Incorporated document: Southbank Heritage Inventory, Feburary 2018 Statement of Significance: Southbank Statements of Significance, Feburary 2018	Yes	No	No	No	No	No	No
HO763	Jones Bond Store, 1 Riverside Quay, Southbank	-	-	-	-	Yes Ref No H828	Yes	No

PS map ref	Heritage place	External paint controls apply?	Internal alteration controls apply?	Tree controls apply?	Outbuildings or fences not exempt under Clause 43.01-4	Included on the Victorian Heritage Register under the Heritage Act 2017?	Prohibited uses permitted?	Aboriginal heritage place?
HO760	Victorian Arts Centre, 2-128 St. Kilda Road, 1-9 Sturt St & 93-115 Southbank Rd, Southbank	-	-	-	-	Yes	Yes	No
	Start St & 95-115 Southbank Nd, Southbank					Ref No H1500 & part Ref No H1447 & part Ref No H2378		
HO1298	Forward Surge, 100 St. Kilda Road, Southbank	-	-	-	-	Yes Ref No H2378	No	No
						& part Ref No H1500 & part Ref No H2359		
HO792	National Gallery of Victoria, 130-200 St. Kilda Road & 93-115 Southbank Road, Southbank	-	-	-	-	Yes Ref No H1499	Yes	No
HO910	Former Victoria Police Depot, 234 St. Kilda Rd, 1-39 Dodds St & 148-170 Southbank Blvd, Southbank	-	-	-	-	Yes Ref No H1541	Yes	No
HO387	234-254 St. Kilda Road, Sth Melbourne	Yes	No	No	No	No	No	No
HO498	Former Victorian Railway Headquarters, 33-67 Spencer Street, Docklands	-	-	-	-	Yes Ref No H699	Yes	No
HO388	23-31 Sturt Street, Sth Melbourne	Yes	No	No	No	No	No	No
HO389	43-45Sturt Street, Sth Melbourne	Yes	No	No	No	No	No	No
HO1201 Interim Control	PMG Postal Workshops, Garage & Stores, 45-99 Sturt Stret Southbank	Yes	No	No	No	No	No	No
Expiry Date: 31/01/2020								
HO390	113-115 Sturt Street, Sth Melbourne	Yes	No	No	No	No	No	No

PS map ref	Heritage place	External paint controls apply?	alteration	Tree controls apply?	Outbuildings or fences not exempt under Clause 43.01-4	the Victorian Heritage	Prohibited uses permitted?	Aboriginal heritage place?
HO391	102-118 Sturt Street, Sth Melbourne	Yes	No	No	No	No	No	No
HO1230 Expiry date:	Commonwealth Artificial Limb Factory, 242- 246 Sturt Street, Southbank	Yes	No	No	No	No	No	No
31/01/2020	Incorporated document:							
01/01/2020	Southbank Heritage Inventory, Feburary 2018							
	Statement of Significance:							
	Southbank Statements of Significance, Feburary 2018							
HO762	Sandridge Railway Line Bridge, Over Yarra River, Southbank and Melbourne	-	-	-	-	Yes Ref No H994	Yes	No
HO915	Victoria Dock, Harbour Esplanade, Victoria Harbour Promenade, North Wharf Road, Docklands Drive and Newquay Promenade, Docklands	-	-	-	-	Yes Ref No H1720	Yes	No
	SOUTH YARRA							
HO832	23-25 Acland Street, Sth Yarra	Yes	No	No	No	No	No	No
HO395	Morell Bridge, over Yarra River, Anderson Street, Sth Yarra	-	-	-	-	Yes Ref No H1440	Yes	No
HO833	1 Alexandra Avenue, Sth Yarra	Yes	No	No	No	No	No	No
HO405	17 Clowes Street, Sth Yarra	Yes	No	No	No	No	No	No
HO406	31 Clowes Street, Sth Yarra	Yes	No	No	No	No	No	No
HO407	63 Clowes Street, Sth Yarra Incorporated plan:	Yes	No	No	No	No	No	No

PS map ref	Heritage place	External paint controls apply?	alteration	Tree controls apply?	Outbuildings or fences not exempt under Clause 43.01-4	Included on the Victorian Heritage Register under the Heritage Act 2017?	Prohibited uses permitted?	Aboriginal heritage place?
	Melbourne Girls Grammar – Merton Hall Campus Master Plan, June 2002							
HO408	4 Clowes Street, Sth Yarra	Yes	No	No	No	No	No	No
HO834	8 Clowes Street, Sth Yarra	Yes	No	No	No	No	No	No
HO409	54 Clowes Street, Sth Yarra	Yes	No	No	No	No	No	No
HO410	72 Clowes Street, Sth Yarra	Yes	No	No	No	No	No	No
HO411	80 Clowes Street, Sth Yarra	Yes	No	No	No	No	No	No
HO1232	Fenner House, 228 Domain Road, Sth Yarra	-	-	-	-	Yes Ref No H2350	Yes	No
HO399	Airlie, 254-260 Domain Road, Sth Yarra	-	-	-	-	Yes Ref No H1619	Yes	No
HO397	Government House Complex, Government House Drive, Sth Yarra	-	-	-	-	Yes Ref No H1620	Yes	No
HO421	Hoddle Bridge, Sth Yarra	Yes	No	No	No	No	No	No
HO423	1 Mona Place, Sth Yarra	Yes	No	No	No	No	No	No
HO424	11 Mona Place, Sth Yarra	Yes	No	No	No	No	No	No
HO425	15 Mona Place, Sth Yarra	Yes	No	No	No	No	No	No
HO426	2-8 Mona Place, Sth Yarra	Yes	No	No	No	No	No	No
HO427	16-20 Mona Place, Sth Yarra	Yes	No	No	No	No	No	No
HO401	Anglican Christ Church, 683-701 Punt Road (Cnr Toorak & Punt Roads), Sth Yarra	-	-	-	-	Yes Ref No H635	Yes	No

PS map ref	Heritage place	External paint controls apply?	alteration	Tree controls apply?	Outbuildings or fences not exempt under Clause 43.01-4		Prohibited uses permitted?	Aboriginal heritage place?
HO412	783 Punt Road, Sth Yarra	Yes	No	No	No	No	No	No
HO413	789 Punt Road, Sth Yarra	Yes	No	No	No	No	No	No
HO415	919, 923 & 927 Punt Road, Sth Yarra	Yes	No	No	No	No	No	No
HO420	955 Punt Road, Sth Yarra	Yes	No	No	No	No	No	No
HO835	11-13 Tivoli Place, Sth Yarra	Yes	No	No	No	No	No	No
HO1233	Fawkner Park, 24-88 Commercial Road, Sth Yarra	-	-	-	-	Yes Ref No H2361	Yes	-
HO428	63-67 Walsh Street, Sth Yarra	Yes	No	No	No	No	No	No
HO429	83 Walsh Street, Sth Yarra	Yes	No	No	No	No	No	No
HO430	111-117 Walsh Street, Sth Yarra	Yes	No	No	No	No	No	No
HO836	185 Walsh Street, Sth Yarra	Yes	No	No	No	No	No	No
HO433	225 Walsh Street, Sth Yarra	Yes	No	No	No	No	No	No
HO435	281 Walsh Street, Sth Yarra Incorporated plan: Melbourne Girls Grammar – Merton Hall Campus Master Plan, June 2002	Yes	No	No	No	No	No	No
HO851	Adjacent 281 Walsh Street, Sth Yarra Incorporated plan: Melbourne Girls Grammar – Merton Hall Campus Master Plan, June 2002	Yes	No	No	No	No	No	No
HO852	285 Walsh Street, Sth Yarra Incorporated plan:	Yes	No	No	No	No	No	No

PS map ref	Heritage place	External paint controls apply?	Internal alteration controls apply?	Tree controls apply?	Outbuildings or fences not exempt under Clause 43.01-4	Included on the Victorian Heritage Register under the Heritage Act 2017?	Prohibited uses permitted?	Aboriginal heritage place?
	Melbourne Girls Grammar – Merton Hall Campus Master Plan, June 2002							
HO437	291 Walsh Street, Sth Yarra	Yes	No	No	No	No	No	No
	Incorporated plan:							
	Melbourne Girls Grammar – Merton Hall Campus Master Plan, June 2002							
HO439	327 Walsh Street, Sth Yarra	Yes	No	No	No	No	No	No
HO440	42-48 Walsh Street, Sth Yarra	Yes	No	No	No	No	No	No
HO442	56-66 Walsh Street, Sth Yarra	Yes	No	No	No	No	No	No
HO443	90-100 Walsh Street, Sth Yarra	Yes	No	No	No	No	No	No
HO445	126 Walsh Street, Sth Yarra	Yes	No	No	No	No	No	No
HO446	160 Walsh Street, Sth Yarra	Yes	No	No	No	No	No	No
HO447	210 Walsh Street, Sth Yarra	Yes	No	No	No	No	No	No
HO448	240 Walsh Street, Sth Yarra	Yes	No	No	No	No	No	No
HO837	270 Walsh Street, Sth Yarra	Yes	No	No	No	No	No	No
HO451	276-280 Walsh Street, Sth Yarra	Yes	No	No	No	No	No	No
HO453	Robin Boyd House II, 290 Walsh Street, Sth Yarra	-	-	-	-	Yes Ref No H2105	Yes	No
HO454	310 Walsh Street, Sth Yarra	Yes	No	No	No	No	No	No
HO457	322 Walsh Street, Sth Yarra	Yes	No	No	No	No	No	No
	WEST MELBOURNE							

PS map ref	Heritage place	External paint controls apply?	Internal alteration controls apply?	Tree controls apply?	Outbuildings or fences not exempt under Clause 43.01-4		Prohibited uses permitted?	Aboriginal heritage place?
HO261	Railway Bridge over Maribyrnong River, West Melbourne	-	-	-	-	Yes Ref No H1213	No	No
HO1178 Interim Controls Expiry date: 31/01/2020	J. Gadsden Pty Ltd., 17-37 Abbotsford Street, West Melbourne	Yes	No	No	No	No	No	No
HO1179 Interim Controls Expiry date: 31/01/2020	Corris or Jones House, 136 Adderley Street, West Melbourne	Yes	No	No	No	No	No	No
HO838	Heaton House, 279 Adderley Street, West Melbourne	Yes	No	No	No	No	No	No
HO459	162-164 Adderley Street, West Melbourne	Yes	No	No	No	No	No	No
HO455	3-21 Anderson Street, West Melbourne	Yes	No	No	No	No	No	No
HO839	Bentley's row houses 6–12 Anderson Street, West Melbourne	Yes	No	No	No	No	No	No
HO770 Interim Controls Expiry date: 31/01/2020 - applies only to 15-21 Boughton Place	Inter-war industrial precinct 33-43, 45-47, 55-67 Batman Street, 15-21 Boughton Place and 34-36, 38 Jeffcott Street, West Melbourne	Yes	No	No	No	No	No	No
HO1181 Interim Controls	Autocar Industries Proprietary Limited Assembling and Motor Body Works, 100-154 Batman Street, West Melbourne	Yes	No	No	No	No	No	No

PS map ref	Heritage place	External paint controls apply?	alteration	Tree controls apply?	Outbuildings or fences not exempt under Clause 43.01-4		Prohibited uses permitted?	Aboriginal heritage place?
Expiry date: 31/01/2020								
HO461	Residence, 62 Capel Street, West Melbourne	-	-	-	-	Yes Ref No H630	Yes	No
HO462	Residence, 64 Capel Street, West Melbourne	-	-	-	-	Yes Ref No H631	Yes	No
HO463	31 Dudley Street, West Melbourne	Yes	No	No	No	No	No	No
HO1183	Festival Hall, 272-306 Dudley Street, West Melbourne	-	-	-	-	Yes Ref No H2386	Yes	No
HO464	Primary School No. 1689, Eades Place, West Melbourne	Yes	No	No	No	No	No	No
HO979	St Mary Star of the Sea Church Complex, 33 Howard Street and 235-273 Victoria Street, West Melbourne	-	-	-	-	Yes Ref No H2182	Yes	No
HO840	Harrison's Railway Hotel, 118-126 Ireland Street, West Melbourne	Yes	No	No	No	No	No	No
HO862	13-17 Jeffcott Street, West Melbourne	Yes	No	No	No	No	No	No
HO935	Underground Public Toilets, King & Hawke Streets, West Melbourne	-	-	-	-	Yes Ref No H2133	No	No
HO475	Former Phoenix Clothing Company, 347-349 King Street &4-8 Phoenix Lane, West Melbourne	-	-	-	-	Yes Ref No H801	Yes	No
HO477	Langdon Building, 351-355 King St, West Melbourne	-	-	-	-	Yes Ref No H527	Yes	No
HO841	357-369 King Street, West Melbourne	Yes	No	No	No	No	No	No

PS map ref	Heritage place	External paint controls apply?	Internal alteration controls apply?	Tree controls apply?	Outbuildings or fences not exempt under Clause 43.01-4		Prohibited uses permitted?	Aboriginal heritage place?
HO842	411-415 King Street, West Melbourne	Yes	No	No	No	No	No	No
HO478	St. James Old Cathedral, 419-437 King Street & 2-24 Batman St, West Melbourne	-	-	-	-	Yes Ref No H11	Yes	No
HO860	439 King Street, West Melbourne	Yes	No	No	No	No	No	No
HO1187 Interim Controls	Gair Manufacturing Company Pty. Ltd Bulk Store, 461-467 King Street, West Melbourne	Yes	No	No	No	No	No	No
Expiry date: 31/01/2020								
HO1188 Interim Controls Expiry date:	West Melbourne Police Station, later Fibrous Plaster Manufacturers Association of Victoria offices 469-471 King Street, West Melbourne	Yes	No	No	No	No	No	No
31/01/2020		.,						
HO774	555-557 King Street, West Melbourne	Yes	No	No	No	No	No	No
HO1119	Sisalkraft Distributors P/L store and offices, later CFMEU offices 152-160 Miller Street, West Melbourne	Yes	No	No	No	No	No	No
HO302	North Melbourne Railway Station Complex, 189 Railway Place, West Melbourne	-	-	-	-	Yes Ref No H1582	Yes	No
HO843	159 - 163 Roden Street, West Melbourne	Yes	No	No	No	No	No	No
HO844 Interim Controls	Wigton cottages and palms, 171 - 179 Roden Street, West Melbourne	Yes	No	No	No	No	No	No

PS map ref	Heritage place	External paint controls apply?	Internal alteration controls apply?	Tree controls apply?	Outbuildings or fences not exempt under Clause 43.01-4	Included on the Victorian Heritage Register under the Heritage Act 2017?	Prohibited uses permitted?	Aboriginal heritage place?
Expiry date: 31/01/2020 - applies to 171 Roden Street only								
HO1192 Interim Controls Expiry date: 31/01/2020	Felton Grimwade and Duerdins Pty. Ltd.factory, later Lyell-Owen Pty. Ltd., 101-107 Rosslyn Street, West Melbourne	Yes	No	No	No	No	No	No
HO1194 Interim Controls Expiry date: 31/01/2020	Australian Biscuit Company Ltd. Stores, 298-302 Rosslyn Street, West Melbourne	Yes	No	No	No	No	No	No
HO771 Interim Controls Expiry date: 31/01 2020 – interim controlsapply to all properties except 355 Spencer Street	Sands & McDougall precinct 115, 133-137 Batman Street, 23 Franklin Place, 102 Jeffcott Street, 355 & 371 Spencer Street, West Melbourne	Yes	No	No	No	No	No	No
HO779	405 Spencer Street, West Melbourne	Yes	No	No	No	No	No	No
HO780	437-441 Spencer Street, West Melbourne	Yes	No	No	No	No	No	No
HO1196 Interim Controls Expiry date: 31/01/2020	Brown's factory, later Preston Motors Pty. Ltd., 445 Spencer Street, West Melbourne	Yes	No	No	No	No	No	No

PS map ref	Heritage place	External paint controls apply?	alteration	Tree controls apply?	Outbuildings or fences not exempt under Clause 43.01-4	Included on the Victorian Heritage Register under the Heritage Act 2017?	Prohibited uses permitted?	Aboriginal heritage place?
HO781	Hotel Spencer, 475 Spencer Street, West Melbourne	Yes	No	No	No	No	No	No
HO782	491-501 Spencer Street, West Melbourne	Yes	No	No	No	No	No	No
HO845 Interim Controls	503-511 Spencer Street, West Melbourne	Yes	No	No	No	No	No	No
Expiry date: 31/01/2020 - applies to 503 Spencer Street only								
HO783	519-523 Spencer Street, West Melbourne	Yes	No	No	No	No	No	No
HO1197 Interim Controls Expiry date: 31/01/2020	Associated Taxi Services offices and service station, later Embassy café and service station, 541-547 Spencer Street, West Melbourne	Yes	No	No	No	No	No	No
HO785	362-364 Spencer Street, West Melbourne	Yes	No	No	No	No	No	No
HO786	384-390 Spencer Street, West Melbourne	Yes	No	No	No	No	No	No
HO787	420 Spencer Street, West Melbourne	Yes	No	No	No	No	No	No
HO788	502 Spencer Street, West Melbourne	Yes	No	No	No	No	No	No
HO1198 Interim Controls Expiry date: 31/01/2020	Melbourne Brewery, later Tasmanian Brewery also Burton Brewery, part 31-47 rear Stanley Street, West Melbourne	Yes	No	No	No	No	No	No
HO469	61-67 Stanley Street, West Melbourne	Yes	No	No	No	No	No	No

PS map ref	Heritage place	External paint controls apply?	alteration	Tree controls apply?	Outbuildings or fences not exempt under Clause 43.01-4	Included on the Victorian Heritage Register under the Heritage Act 2017?	Prohibited uses permitted?	Aboriginal heritage place?
HO1199 Interim Controls Expiry date: 31/01/2020	Alfred Hasker, later Barrett Bros and Burston and Company Pty. Ltd. maltsters, part former complex, 62-80 Stanley Street, West Melbourne	Yes	No	No	No	No	No	No
HO470	95-101 Stanley Street, West Melbourne	Yes	No	No	No	No	No	No
HO471	138-140 Stanley Street, West Melbourne	Yes	No	No	No	No	No	No
HO496	Queen Victoria Market, 65-159 Victoria St, West Melbourne	-	-	-	-	Yes Ref No H734	Yes	No
	MELBOURNE							
HO515	Warehouse,61-69 A'Beckett St, Melbourne	-	-	-	-	Yes Ref No H980	Yes	No
HO516	71-73 A'Beckett St, Melbourne	Yes	No	No	No	No	No	No
HO993	104 A'Beckett Street	Yes	No	No	No	No	No	No
HO1148	Former Factory 144-148 A'Beckett Street, Melbourne	Yes	No	No	No	No	No	No
HO994	111-125 A'Beckett Street	Yes	No	No	No	No	No	No
HO517	217-219 A'Beckett St, Melbourne	Yes	No	No	No	No	No	No
HO995 Interim Controls Expiry Date: 29 May 2020	Grange Lynne Pty Ltd, 185-187 A'Beckett Street, Melbourne Incorporated document: Hoddle Grid Heritage Review: Heritage Inventory, September 2018 Statement of Significance:	Yes	No	No	No	No	No	No

PS map ref	Heritage place	External paint controls apply?	Internal alteration controls apply?	Tree controls apply?	Outbuildings or fences not exempt under Clause 43.01-4	the Victorian Heritage	Prohibited uses permitted?	Aboriginal heritage place?
	Hoddle Grid Heritage Review: Statements of Significance, September 2018							
HO528	Former Royal Australian Army Medical Corps Training Depot, 239 A'Beckett Street, Melbourne	-	-	-	-	Yes Ref No H717	Yes	No
HO908	Sidney Myer Music Bowl, Alexandra Avenue, Melbourne	-	-	-	-	Yes Ref No H1772	Yes	No
HO518	Mitre Tavern, 5-9 Bank Place, Melbourne	-	-	-	-	Yes Ref No H464	Yes	No
HO520	11 Bank Place, Melbourne	Yes	No	No	No	No	No	No
HO519	4 Bank Place, Melbourne	Yes	No	No	No	No	No	No
HO521	Melbourne Savage Club, 12-16 Bank Place, Melbourne	-	-	-	-	Yes Ref No H25	Yes	No
HO522	18-20 Bank Place, Melbourne	Yes	No	No	No	No	No	No
HO900	Olympic Swimming Stadium, 10-30 Olympic Boulevard, Melbourne	-	-	-	-	Yes Ref No H1977	Yes	No
HO394	Yarra Bank (Speakers Corner), Batman Avenue, Melbourne	-	-	-	-	Yes Ref No H1363	Yes	No
HO523	Princes Walk Vaults, 1-9 Batman Ave, Melbourne	-	-	-	-	Yes Ref No H646	Yes	No
HO1149	Former Gladstone Motors Building	Yes	No	No	No	No	No	No
	213-221 Berkeley Street, Melbourne							
HO396	Former Observatory Site, Birdwood Ave, Melbourne	-	-	-	-	Yes	Yes	No

PS map ref	Heritage place	External paint controls apply?	Internal alteration controls apply?	Tree controls apply?	Outbuildings or fences not exempt under Clause 43.01-4	Included on the Victorian Heritage Register under the Heritage Act 2017?	Prohibited uses permitted?	Aboriginal heritage place?
						Ref No H1087		
HO499	Melbourne University Boat Club Shed, Boathouse Drive, Melbourne	-	-	-	-	Yes Ref No H682	Yes	No
HO525	19-21 Bourke Street, Melbourne	Yes	No	No	No	No	No	No
HO526	23-29 Bourke Street, Melbourne	Yes	No	No	No	No	No	No
HO527	35-37 Bourke Street, Melbourne	Yes	No	No	No	No	No	No
HO530	39-43 Bourke Street, Melbourne	Yes	No	No	No	No	No	No
HO531	51-53 Bourke Street, Melbourne	Yes	No	No	No	No	No	No
HO533	Salvation Army Temple, 65-71 Bourke Street, Melbourne	-	-	-	-	Yes Ref No H436	Yes	No
HO536	75-77 Bourke Street, Melbourne	Yes	No	No	No	No	No	No
HO1094	Former Hoyts Cinema Centre, 134-144 Bourke Street, Melbourne	-	-	-	-	Yes Ref No H2335	Yes	No
HO996	160-162 Bourke Street	Yes	No	No	No	No	No	No
HO997	164-166 Bourke Street	Yes	No	No	No	No	No	No
HO998	168-174 Bourke Street	Yes	No	No	No	No	No	No
HO1237 Interim control Expiry date: 29 May 2020	Shop, 171 Bourke Street, Melbourne Incorporated document: Hoddle Grid Heritage Review: Heritage Inventory, September 2018 Statement of Significance:	No	No	No	No	No	No	No

PS map ref	Heritage place	External paint controls apply?	alteration	Tree controls apply?	Outbuildings or fences not exempt under Clause 43.01-4	Included on the Victorian Heritage Register under the Heritage Act 2017?	Prohibited uses permitted?	Aboriginal heritage place?
	Hoddle Grid Heritage Review: Statements of Significance, September 2018							
HO1237 Interim control Expiry date: 29 May 2020	Shops, 173-175 Bourke Street, Melbourne Incorporated document: Hoddle Grid Heritage Review: Heritage Inventory, September 2018 Statement of Significance: Hoddle Grid Heritage Review: Statements of Significance, September 2018	No	No	No	No	No	No	No
HO999	179-183 Bourke Street	Yes	No	No	No	No	No	No
HO1000	180-182 Bourke Street	Yes	No	No	No	No	No	No
HO1001	193-199 Bourke Street	Yes	No	No	No	No	No	No
HO1239 Interim control	Shops and residences, 201-207 Bourke Street, Melbourne	No	No	No	No	No	No	No
Expiry date:	Incorporated document:							
29 May 2020	Hoddle Grid Heritage Review: Heritage Inventory, September 2018							
	Statement of Significance:							
	Hoddle Grid Heritage Review: Statements of Significance, September 2018							
HO1240 Interim control	Shops and residences, 209-215 Bourke Street, Melbourne	No	No	No	No	No	No	No
Expiry date:	Incorporated document:							
29 May 2020	Hoddle Grid Heritage Review: Heritage Inventory, September 2018							
	Statement of Significance:							

PS map ref	Heritage place	External paint controls apply?	Internal alteration controls apply?	Tree controls apply?	Outbuildings or fences not exempt under Clause 43.01-4	the Victorian Heritage	Prohibited uses permitted?	Aboriginal heritage place?
	Hoddle Grid Heritage Review: Statements of Significance, September 2018							
HO541	271-281 Bourke Street, Melbourne	Yes	No	No	No	No	No	No
HO980	David Jones Store (Former Buckley & Nunn) 294-312 Bourke Street and 285-295 Little Bourke Street, Melbourne	-	-	-	-	Yes Ref No H2153	Yes	No
HO768	David Jones Store (Former Coles) 299-307 Bourke Street and 276-286 Little Collins Street, Melbourne	-	-	-	-	Yes Ref No H2154	Yes	No
HO543	Royal Arcade, 331-339 Bourke Street, & 148 -150 Elizabeth Street & 308-316 Little Collins Street, Melbourne	-	-	-	-	Yes Ref No H23	Yes	No
HO545	349-357 Bourke Street, Melbourne	Yes	No	No	No	No	No	No
HO1004	415-419 Bourke Street	Yes	No	No	No	No	No	No
HO1005	418-420 Bourke Street	Yes	No	No	No	No	No	No
HO546	Former Kaye, Butchart & Co offices	Yes	No	No	No	No	No	No
	421 Bourke Street, Melbourne							
	Incorporated document:  Guildford and Hardware Laneways Heritage Study 2017: Heritage Inventory, November 2018 (Amended May 2019)							
	Statement of Significance:							
	Guildford and Hardware Laneways Heritage Study 2017: Statements of Significance, November 2018 (Amended May 2019)							
HO901	Eagle House, 473 Bourke Street, Melbourne	-	-	-	-	Yes	Yes	No

PS map ref	Heritage place	External paint controls apply?	Internal alteration controls apply?	Tree controls apply?		the Victorian Heritage	Prohibited uses permitted?	Aboriginal heritage place?
						Ref No H1807		
HO549	Former Gollin & Company Building, 561-563 Bourke Street, Melbourne	-	-	-	-	Yes Ref No H685	Yes	No
HO550	Old Bourke Street West Police Station & Cell Block, 621-633 Bourke Street, Melbourne The heritage place includes Pear tree, Bourke Street, Melbourne	-	-	-	-	Yes Ref No H655	Yes	No
HO551	St Augustines Catholic Church & former School, 635-653 Bourke Street, Melbourne	-	-	-	-	Yes Ref No H2	Yes	No
HO553	Former Melbourne Tramway and Omnibus Company Building, 669-675 Bourke Street & 20-38 Godfrey St, Melbourne	-	-	-	-	Yes Ref No H785	Yes	No
HO524	2-18 Bourke Street, Melbourne	Yes	No	No	No	No	No	No
HO529	32-38 Bourke Street, Melbourne	Yes	No	No	No	No	No	No
HO532	Job Warehouse (or Crossleys Building), 54-62 Bourke Street, Melbourne	-	-	-	-	Yes Ref No H435	Yes	No
HO534	66-70 Bourke Street, Melbourne	Yes	No	No	No	No	No	No
HO535	72-74 Bourke Street, Melbourne	Yes	No	No	No	No	No	No
HO537	Café Florentino,78-84 Bourke Street, Melbourne	-	-	-	-	Yes Ref No H493	Yes	No
HO538	86 Bourke Street, Melbourne	Yes	No	No	No	No	No	No
HO539	Former London Chartered Bank, 88-90 Bourke Street & 162 Exhibition Street, Melbourne	-	-	-	-	Yes Ref No H22	Yes	No

PS map ref	Heritage place	External paint controls apply?	Internal alteration controls apply?	Tree controls apply?	Outbuildings or fences not exempt under Clause 43.01-4	Included on the Victorian Heritage Register under the Heritage Act 2017?	Prohibited uses permitted?	Aboriginal heritage place?
HO1244 Interim control	Shops, residence and former bank 146-150 Bourke Street, Melbourne	No	No	No	No	No	No	No
Expiry date:	Incorporated document:							
29 May 2020	Hoddle Grid Heritage Review: Heritage Inventory, September 2018							
	Statement of Significance:							
	Hoddle Grid Heritage Review: Statements of Significance, September 2018							
HO1266 Interim control	Former Patersons Pty Ltd Building 152-158 Bourke Street, Melbourne	No	No	No	No	No	No	No
Expiry date:	Incorporated document:							
29 May 2020	Hoddle Grid Heritage Review: Heritage Inventory, September 2018							
	Statement of Significance:							
	Hoddle Grid Heritage Review: Statements of Significance, September 2018							
HO540	Former Bank of New South Wales, (Westpac Bank), 190-192 Bourke Street, Melbourne	-	-	-	-	Yes	Yes	No
	,,					Ref No H799		
HO1002 Interim Controls	Hoyts Mid City Cinemas, 194-200 Bourke Street, Melbourne	Yes	No	No	No	No	No	No
Expiry Date: 29	Incorporated document:							
May 2020	Hoddle Grid Heritage Review: Heritage Inventory, September 2018							
	Statement of Significance:							
	Hoddle Grid Heritage Review: Statements of Significance, September 2018							

PS map ref	Heritage place	External paint controls apply?	Internal alteration controls apply?	Tree controls apply?	Outbuildings or fences not exempt under Clause 43.01-4	Included on the Victorian Heritage Register under the Heritage Act 2017?	Prohibited uses permitted?	Aboriginal heritage place?
HO990	Former Commonwealth Bank, 219-225 Bourke Street, Melbourne	-	-	-	-	Yes Ref No H2264	Yes	No
HO1243 Interim control	Former Palmer's Emporium, 220 Bourke Street, Melbourne	No	No	No	No	No	No	No
Expiry date:	Incorporated document:							
29 May 2020	Hoddle Grid Heritage Review: Heritage Inventory, September 2018							
	Statement of Significance:							
	Hoddle Grid Heritage Review: Statements of Significance, September 2018							
HO542	Myer Melbourne (Former Myer Emporium) 314336 Bourke Street & 275-321 Lonsdale Street, Melbourne	-	-	-	-	Yes Ref No H2100	Yes	No
HO544	General Post Office, 338-352 Bourke Street, 188-218 Elizabeth Street & 323-337 Little Bourke Street, Melbourne	-	-	-	-	Yes Ref No H903	Yes	No
HO1206	Former Pellegrini & Co premises	Yes	No	No	No	No	No	No
	388-390 Bourke Street, Melbourne							
	Incorporated document:							
	Guildford and Hardware Laneways Heritage Study 2017: Heritage Inventory, November 2018 (Amended May 2019)							
	Statement of Significance:							
	Guildford and Hardware Laneways Heritage Study 2017: Statements of Significance, November 2018 (Amended May 2019)							
HO1207	414-416 Bourke Street, Melbourne	Yes	No	No	No	No	No	No

PS map ref	Heritage place	External paint controls apply?	Internal alteration controls apply?	Tree controls apply?	Outbuildings or fences not exempt under Clause 43.01-4	Included on the Victorian Heritage Register under the Heritage Act 2017?	Prohibited uses permitted?	Aboriginal heritage place?
	Incorporated document:							
	Guildford and Hardware Laneways Heritage Study 2017: Heritage Inventory, November 2018 (Amended May 2019)							
	Statement of Significance:							
	Guildford and Hardware Laneways Heritage Study 2017: Statements of Significance, November 2018 (Amended May 2019)							
HO1006 Interim Controls	Law Institute of Victoria (former London Assurance House), 468-470 Bourke Street, Melbourne	Yes	No	No	No		No	No
Expiry Date:	Incorporated document:							
29 May 2020	Hoddle Grid Heritage Review: Heritage Inventory, September 2018							
	Statement of Significance:							
	Hoddle Grid Heritage Review: Statements of Significance, September 2018							
HO547	Equity Chambers, 472 Bourke Street, Melbourne	-	-	-	-	Yes	Yes	No
						Ref No H2249		
HO1242 Interim control	Commercial building, 480 Bourke Street, Melbourne	No	No	No	No	No	No	No
Expiry date:	Incorporated document:							
29 May 2020	Hoddle Grid Heritage Review: Heritage Inventory, September 2018							
	Statement of Significance:							
	Hoddle Grid Heritage Review: Statements of Significance, September 2018							

PS map ref	Heritage place	External paint controls apply?	alteration	Tree controls apply?	Outbuildings or fences not exempt under Clause 43.01-4	Included on the Victorian Heritage Register under the Heritage Act 2017?	Prohibited uses permitted?	Aboriginal heritage place?
HO1241 Interim control	Former Victorian Amateur Turf Club, 482-484 Bourke Street, Melbourne	No	No	No	No	No	No	No
Expiry date:	Incorporated document:							
29 May 2020	Hoddle Grid Heritage Review: Heritage Inventory, September 2018							
	Statement of Significance:							
	Hoddle Grid Heritage Review: Statements of Significance, September 2018							
HO548	Goldsborough Mort Building, 516-526 Bourke Street &152-162 William Street, Melbourne	-	-	-	-	Yes Ref No H104	Yes	No
HO552	640-668 Bourke Street, Melbourne	Yes	No	No	No	No	No	No
HO554	Former Mail Exchange, 672-696 Bourke Street, Melbourne	-	-	-	-	Yes Ref No H881	Yes	No
HO479	Building No. 4 RMIT, Bowen Street, Melbourne	Yes	No	No	No	No	No	No
HO480	Building No. 2,3,5,6& 7 RMIT, Bowen Street, Melbourne	Yes	No	No	No	No	No	No
HO555	House 17 Casselden Place, Melbourne	-	-	-	-	Yes Ref No H2267	Yes	No
HO556	15-17 Celestial Ave, Melbourne	Yes	No	No	No	No	No	No
HO557	16-18 Celestial Ave, Melbourne	Yes	No	No	No	No	No	No
HO558	Museum of Chinese/Australian History, Cohen Place, Melbourne	Yes	No	No	No	No	No	No
HO559	Alcaston House, 2 Collins Street & 69-81 Spring Street, Melbourne	-	-	-	-	Yes Ref No H500	Yes	No

PS map ref	Heritage place	External paint controls apply?	Internal alteration controls apply?	Tree controls apply?	Outbuildings or fences not exempt under Clause 43.01-4		Prohibited uses permitted?	Aboriginal heritage place?
HO560	Anzac House, 4-6 Collins Street, Melbourne	-	-	-	-	Yes	Yes	No
						Ref No H415		
HO561	5-9 Collins Street, Melbourne	Yes	No	No	No	No	No	No
HO562	Portland House, 8 Collins Street, Melbourne	-	-	-	-	Yes	Yes	No
						Ref No H417		
HO563	Victor Horsley Chambers, 12 Collins Street, Melbourne	-	-	-	-	Yes	Yes	No
	Melbourne					Ref No H474		
HO564	14-16 Collins Street, Melbourne	Yes	No	No	No	No	No	No
HO1265 Interim	13-15 Collins Street, Melbourne	No	No	No	No	No	No	No
control	Incorporated document:							
Expiry date: 29 May 2020	Hoddle Grid Heritage Review: Heritage Inventory, September 2018							
	Statement of Significance:							
	Hoddle Grid Heritage Review: Statements of Significance, September 2018							
HO565	The Melbourne Club, 36-50 Collins Street,	-	-	-	-	Yes	Yes	No
	Melbourne					Ref No H30		
HO566	Melville House, 52-54 Collins Street, Melbourne	-	-	-	-	Yes	Yes	No
						Ref No H607		
HO567	Former Commercial Bank of Australia, 68-72	-	-	-	-	Yes	Yes	No
	Collins Street, Melbourne					Ref No H422		
HO568	71-87 Collins Street, Melbourne	Yes	No	No	No	No	No	No
HO569	74 Collins Street, Melbourne	Yes	No	No	No	No	No	No

PS map ref	Heritage place	External paint controls apply?	Internal alteration controls apply?	Tree controls apply?	Outbuildings or fences not exempt under Clause 43.01-4		Prohibited uses permitted?	Aboriginal heritage place?
HO572	86-88 Collins Street, Melbourne	Yes	No	No	No	No	No	No
HO573	107 Collins Street, Melbourne	Yes	No	No	No	No	No	No
HO574	Professional Chambers, 110-118 Collins Street, Melbourne	-	-	-	-	Yes Ref No H414	Yes	No
HO575	Austral Buildings, 115-119 Collins Street, Melbourne	-	-	-	-	Yes Ref No H472	Yes	No
HO576	St Michaels Uniting Church, 122-136 Collins Street, Melbourne	-	-	-	-	Yes Ref No H4	Yes	No
HO577	133-139 Collins Street, Melbourne	Yes	No	No	No	No	No	No
HO578	Scots Church, 140-154 Collins Street Melbourne	-	-	-	-	Yes Ref No H5	Yes	No
HO579	141-153 Collins Street, Melbourne	Yes	No	No.	No	No	No	No
HO580	Assembly Hall, 156-160 Collins Street, Melbourne	-	-	-	-	Yes Ref No H418	Yes	No
HO581	Formerly the Auditorium,167-173 Collins Street &172-180 Flinders Lane, Melbourne	-	-	-	-	Yes Ref No H416	Yes	No
HO582	162-168 Collins Street, Melbourne	Yes	No	No	No	No	No	No
HO583	Baptist Church, 170-174 Collins Street, Melbourne	-	-	-	-	Yes Ref No H6	Yes	No
HO584	175-177 Collins Street, Melbourne	Yes	No	No	No	No	No	No
HO585	176-180 Collins Street, Melbourne	Yes	No	No	No	No	No	No

PS map ref	Heritage place	External paint controls apply?	alteration	Tree controls apply?	Outbuildings or fences not exempt under Clause 43.01-4	the Victorian Heritage	Prohibited uses permitted?	Aboriginal heritage place?
HO586	181-187 Collins Street, Melbourne	Yes	No	No	No	No	No	No
HO846	182 Collins Street, Melbourne	Yes	No	No	No	No	No	No
HO587	Melbourne Athenaeum, 184-192 Collins Street, Melbourne	-	-	-	-	Yes Ref No H501	Yes	No
HO589	Regent Theatre, 191-197 Collins Street & 186-200 Flinders Lane, Melbourne	-	-	-	-	Yes Ref No H690	Yes	No
HO590	Manchester Unity Building, 220-226 Collins Street, & 91-107 Swanston Street, Melbourne	-	-	-	-	Yes Ref No H411	Yes	No
HO591	Former Fourth Victoria Building, 241-245 Collins Street, Melbourne	-	-	-	-	Yes Ref No H1542	Yes	No
HO592	Newspaper House Mosaic, 247-249 Collins Street, Melbourne	-	-	-	-	Yes Ref No H447	Yes	No
HO593	250-252 Collins Street, Melbourne	Yes	No	No	No	No	No	No
HO594	259-263 Collins Street, Melbourne	Yes	No	No	No	No	No	No
HO595	Former National Bank of Australasia Head Office, 271-285 Collins Street, Melbourne	-	-	-	-	Yes Ref No H2064	Yes	No
HO596	Block Arcade, 280-286 Collins Street & 96-102 Elizabeth Street, Melbourne	-	-	-	-	Yes Ref No H32	Yes	No
HO597	287-301 Collins Street, Melbourne	Yes	No	No	No	No	No	No
HO598	288-304 Collins Street, Melbourne	Yes	No	No	No	No	No	No

Former Commercial Bank of Australia, Banking Chamber & Entrance, 327-343 Collins Street,					Heritage Act 2017?		
Melbourne	-	-	-	-	Yes Ref No H35	Yes	No
338 Collins Street	Yes	No	No	No	No	No	No
340-342 Collins Street	Yes	No	No	No	No	No	No
Former Mercantile Bank, 345-349 Collins Street, Melbourne	-	-	-	-	Yes Ref No H467	Yes	No
ANZ Bank, 376-390 Collins Street and Former Safe Deposit Building, 90 Queen Street, Melbourne	-	-	-	-	Yes Ref No H34 & Ref No H451	Yes	No
Former National Mutual Life Association Building, 389-399 Collins Street & 59-69 Queen Street, Melbourne	-	-	-	-	Yes Ref No H36	Yes	No
ANZ Bank, 394-398 Collins Street & 73-83 Queen Street, Melbourne	-	-	-	-	Yes Ref No H33	Yes	No
400-402 Collins Street, Melbourne	Yes	No	No	No	No	No	No
401-417 Collins Street, Melbourne	Yes	No	No	No	No	No	No
Praemium House, former Atlas Assurance building, 404-406 Collins Street, Melbourne Incorporated document: Hoddle Grid Heritage Review: Heritage Inventory, September 2018 Statement of Significance: Hoddle Grid Heritage Review: Statements of	Yes	No	No	No	No	No	No
	338 Collins Street  340-342 Collins Street  Former Mercantile Bank, 345-349 Collins Street, Melbourne  ANZ Bank, 376-390 Collins Street and Former Safe Deposit Building, 90 Queen Street, Melbourne  Former National Mutual Life Association Building, 389-399 Collins Street & 59-69 Queen Street, Melbourne  ANZ Bank, 394-398 Collins Street & 73-83 Queen Street, Melbourne  400-402 Collins Street, Melbourne  401-417 Collins Street, Melbourne  Praemium House, former Atlas Assurance building, 404-406 Collins Street, Melbourne  Incorporated document:  Hoddle Grid Heritage Review: Heritage Inventory, September 2018	338 Collins Street  340-342 Collins Street  Former Mercantile Bank, 345-349 Collins Street, Melbourne  ANZ Bank, 376-390 Collins Street and Former Safe Deposit Building, 90 Queen Street, Melbourne  Former National Mutual Life Association Building, 389-399 Collins Street & 59-69 Queen Street, Melbourne  ANZ Bank, 394-398 Collins Street & 73-83 Queen Street, Melbourne  400-402 Collins Street, Melbourne  401-417 Collins Street, Melbourne  Praemium House, former Atlas Assurance building, 404-406 Collins Street, Melbourne Incorporated document:  Hoddle Grid Heritage Review: Heritage Inventory, September 2018  Statement of Significance: Hoddle Grid Heritage Review: Statements of	338 Collins Street  Yes  No  340-342 Collins Street  Former Mercantile Bank, 345-349 Collins Street, Melbourne  ANZ Bank, 376-390 Collins Street and Former Safe Deposit Building, 90 Queen Street, Melbourne  Former National Mutual Life Association Building, 389-399 Collins Street & 59-69 Queen Street, Melbourne  ANZ Bank, 394-398 Collins Street & 73-83 Queen Street, Melbourne  400-402 Collins Street, Melbourne  400-402 Collins Street, Melbourne  Yes  No  Praemium House, former Atlas Assurance building, 404-406 Collins Street, Melbourne  Incorporated document:  Hoddle Grid Heritage Review: Heritage Inventory, September 2018  Statement of Significance:  Hoddle Grid Heritage Review: Statements of	338 Collins Street  Yes  No  No  No  340-342 Collins Street  Yes  No  No  No  Former Mercantile Bank, 345-349 Collins Street, Melbourne  ANZ Bank, 376-390 Collins Street and Former Safe Deposit Building, 90 Queen Street, Melbourne  Former National Mutual Life Association Building, 389-399 Collins Street & 59-69 Queen Street, Melbourne  ANZ Bank, 394-398 Collins Street & 73-83 Queen Street, Melbourne  Yes  No  No  No  Praemium House, former Atlas Assurance building, 404-406 Collins Street, Melbourne  Incorporated document:  Hoddle Grid Heritage Review: Heritage Inventory, September 2018  Statement of Significance:  Hoddle Grid Heritage Review: Statements of	338 Collins Street  Yes  No  No  No  No  340-342 Collins Street  Yes  No  No  No  No  No  No  No  No  No  N	338 Collins Street  Yes No	338 Collins Street  Yes No

PS map ref	Heritage place	External paint controls apply?	Internal alteration controls apply?	Tree controls apply?	Outbuildings or fences not exempt under Clause 43.01-4		Prohibited uses permitted?	Aboriginal heritage place?
HO1009	409-413 Collins Street	Yes	No	No	No	No	No	No
HO610	Former AMP Building, 419-429 Collins Street &64-74 Market Street, Melbourne	-	-	-	-	Yes Ref No H421	Yes	No
HO609	422-428 Collins Street, Melbourne	Yes	No	No	No	No	No	No
HO1010 Interim Controls Expiry Date: 29 May 2020	Royal Insurance Group building, 430-442 Collins Street, Melbourne Incorporated document: Hoddle Grid Heritage Review: Heritage Inventory, September 2018 Statement of Significance: Hoddle Grid Heritage Review: Statements of Significance, September 2018	Yes	No	No	No	No	No	No
HO1012	464-466 Collins Street	Yes	No	No	No	No	No	No
HO611	Olderfleet Building, 471-477 Collins Street, Melbourne	-	-	-	-	Yes Ref No H37	Yes	No
HO902	Record Chambers, 479-481 Collins Street, Melbourne	-	-	-	-	Yes Ref No H38	Yes	No
HO903	South Australian Insurance Building, 483-485 Collins Street, Melbourne	-	-	-	-	Yes Ref No H39	Yes	No
HO612	Winfield Building, 487-495 Collins Street, Melbourne	-	-	-	-	Yes Ref No H40	Yes	No
HO904	Rialto Building, 497-503 Collins Street, Melbourne	-	-	-	-	Yes Ref No H41	Yes	No

PS map ref	Heritage place	External paint controls apply?	Internal alteration controls apply?	Tree controls apply?	Outbuildings or fences not exempt under Clause 43.01-4	Included on the Victorian Heritage Register under the Heritage Act 2017?	Prohibited uses permitted?	Aboriginal heritage place?
HO613	Former New Zealand Loan & Mercantile Company Ltd Building, 538-544 Collins Street, Melbourne	-	-	-	-	Yes Ref No H478	Yes	No
HO614	Former McPhersons Building 546-566 Collins Street & 27 Francis Street, Melbourne	-	-	-	-	Yes Ref No H942	Yes	No
HO1013	615-623 Collins Street	Yes	No	No	No	No	No	No
HO422	Linay Pavilion, Ward 7 and Ward 9, the Alfred Hospital, 55 Commercial Road, Melbourne	-	-	-	-	Yes Ref No H2295	Yes	No
HO1245 Interim control Expiry date: 29 May 2020	1-5 Coverlid Place, Melbourne Incorporated document: Hoddle Grid Heritage Review: Heritage Inventory, September 2018 Statement of Significance:	No	No	No	No	No	No	No
	Hoddle Grid Heritage Review: Statements of Significance, September 2018							
HO905	Dovers Building, 5-7 Drewery Lane, Melbourne	-	-	-	-	Yes Ref No H802	Yes	No
HO1014	9-13 Drewery Lane	Yes	No	No	No	No	No	No
HO1267 Interim control Expiry date: 29 May 2020	Warehouse, 11-15 Duckboard Place, Melbourne Incorporated document: Hoddle Grid Heritage Review: Heritage Inventory, September 2018 Statement of Significance: Hoddle Grid Heritage Review: Statements of Significance, September 2018	No	No	No	No	No	No	No

PS map ref	Heritage place	External paint controls apply?	Internal alteration controls apply?	Tree controls apply?	Outbuildings or fences not exempt under Clause 43.01-4		Prohibited uses permitted?	Aboriginal heritage place?
HO936	Underground Public Toilets, Elizabeth Street, Melbourne	-	-	-	-	Yes Ref No H2110	Yes	No
HO937	Underground Public Toilets, Elizabeth & Victoria Streets, Melbourne Womens Christian Temperance Union Drinking Fountain, Victoria Square, Elizabeth Street, Melbourne	-	-	-	-	Yes Ref No H2111 & Ref No H194	Yes	No
HO938	Hosies Hotel Mural,1-5 Elizabeth Street, Melbourne	-	-	-	-	Yes Ref No H2094 & part Ref No H1083	No	No
HO1246 Interim control	Excelsior House, 17-19 Elizabeth Street, Melbourne	No	No	No	No	No	No	No
Expiry date:	Incorporated document:							
29 May 2020	Hoddle Grid Heritage Review: Heritage Inventory, September 2018							
	Statement of Significance:							
	Hoddle Grid Heritage Review: Statements of Significance, September 2018							
HO1015	21-23 Elizabeth Street	Yes	No	No	No	No	No	No
HO1247 Interim control	Former Universal House, 25 Elizabeth Street, Melbourne	No	No	No	No	No	No	No
Expiry date:	Incorporated document:							
29 May 2020	Hoddle Grid Heritage Review: Heritage Inventory, September 2018							
	Statement of Significance:							

PS map ref	Heritage place	External paint controls apply?	alteration	Tree controls apply?	Outbuildings or fences not exempt under Clause 43.01-4	Included on the Victorian Heritage Register under the Heritage Act 2017?	Prohibited uses permitted?	Aboriginal heritage place?
	Hoddle Grid Heritage Review: Statements of Significance, September 2018							
HO615	55-65 Elizabeth Street, Melbourne	Yes	No	No	No	No	No	No
HO616	97-117 Elizabeth Street, Melbourne	Yes	No	No	No	No	No	No
HO617	Melbourne City Building, 112-118 Elizabeth Street, Melbourne	-	-	-	-	Yes Ref No H437	Yes	No
HO1016	215-217 Elizabeth Street	Yes	No	No	No	No	No	No
	Incorporated document:							
	Guildford and Hardware Laneways Heritage Study 2017: Heritage Inventory, November 2018 (Amended May 2019)							
	Statement of Significance:							
	Guildford and Hardware Laneways Heritage Study 2017: Statements of Significance, November 2018 (Amended May 2019)							
HO981	Shops, 195 Elizabeth Street, Melbourne	-	-	-	-	Yes	Yes	No
	Incorporated document:					Ref No H2155		
	Guildford and Hardware Laneways Heritage Study 2017: Heritage Inventory, November 2018 (Amended May 2019)							
	Statement of Significance:							
	Guildford and Hardware Laneways Heritage Study 2017: Statements of Significance, November 2018 (Amended May 2019)							
HO618	245-269 Elizabeth Street, Melbourne	Yes	No	No	No	No	No	No
	Incorporated document:							
			L					

PS map ref	Heritage place	External paint controls apply?	Internal alteration controls apply?	Tree controls apply?	Outbuildings or fences not exempt under Clause 43.01-4	Heritage	Prohibited uses permitted?	Aboriginal heritage place?
	Guildford and Hardware Laneways Heritage Study 2017: Heritage Inventory, November 2018 (Amended May 2019)							
	Statement of Significance:							
	Guildford and Hardware Laneways Heritage Study 2017: Statements of Significance, November 2018 (Amended May 2019)							
HO715	Mitchell House, 352-358 Lonsdale Street, Melbourne	-	-	-	-	Yes Ref No H2232	Yes	No
	Incorporated document:					1101110112202		
	Guildford and Hardware Laneways Heritage Study 2017: Heritage Inventory, November 2018 (Amended May 2019)							
	Statement of Significance:							
	Guildford and Hardware Laneways Heritage Study 2017: Statements of Significance, November 2018 (Amended May 2019)							
HO1017	299 Elizabeth Street	Yes	No	No	No	No	No	No
	Incorporated document:							
	Guildford and Hardware Laneways Heritage Study 2017: Heritage Inventory, November 2018 (Amended May 2019)							
	Statement of Significance:							
	Guildford and Hardware Laneways Heritage Study 2017: Statements of Significance, November 2018 (Amended May 2019)							
HO1018	303-305 Elizabeth Street	Yes	No	No	No	No	No	No
	Incorporated document:							

PS map ref	Heritage place	External paint controls apply?	Internal alteration controls apply?	Tree controls apply?	Outbuildings or fences not exempt under Clause 43.01-4	Included on the Victorian Heritage Register under the Heritage Act 2017?	Prohibited uses permitted?	Aboriginal heritage place?
	Guildford and Hardware Laneways Heritage Study 2017: Heritage Inventory, November 2018 (Amended May 2019)							
	Statement of Significance:							
	Guildford and Hardware Laneways Heritage Study 2017: Statements of Significance, November 2018 (Amended May 2019)							
HO1019	351-357 Elizabeth Street	Yes	No	No	No	No	No	No
	Incorporated document:							
	Guildford and Hardware Laneways Heritage Study 2017: Heritage Inventory, November 2018 (Amended May 2019)							
	Statement of Significance:							
	Guildford and Hardware Laneways Heritage Study 2017: Statements of Significance, November 2018 (Amended May 2019)							
HO1020	380 Elizabeth Street	Yes	No	No	No	No	No	No
HO1021	384 Elizabeth Street	Yes	No	No	No	No	No	No
HO1022	441-447 Elizabeth Street	Yes	No	No	No	No	No	No
HO1025	473-481 Elizabeth Street	Yes	No	No	No	No	No	No
HO1150	Former Veall's Building	Yes	No	No	No	No	No	No
	490-494 Elizabeth Street, Melbourne							
HO294	Former Melford Motors, 615-645 Elizabeth Street, Melbourne	-	-	-	-	Yes Ref No H2306	Yes	No
HO630	189-195 Exhibition Street, Melbourne	Yes	No	No	No	No	No	No

PS map ref	Heritage place	External paint controls apply?	Internal alteration controls apply?	Tree controls apply?	Outbuildings or fences not exempt under Clause 43.01-4	the Victorian Heritage	Prohibited uses permitted?	Aboriginal heritage place?
HO1026	30-40 Exhibition Street	Yes	No	No	No	No	No	No
HO1027	53-55 Exhibition Street	Yes	No	No	No	No	No	No
HO1028	104-110 Exhibition Street	Yes	No	No	No	No	No	No
HO631	Her Majesty's Theatre, 199-227 Exhibition Street & 84-98 Little Bourke Street, Melbourne	-	-	-	-	Yes Ref No H641	Yes	No
HO632	Comedy Theatre, 228-240 Exhibition Street, Melbourne	-	-	-	-	Yes Ref No H2273	Yes	No
HO633	266-272 Exhibition Street, Melbourne	Yes	No	No	No	No	No	No
HO635	Former Mickveh Yisrael Synagogue and School, 275-285 Exhibition Street, Melbourne	-	-	-	-	Yes Ref No H766	Yes	No
HO636	280-282 Exhibition Street, Melbourne	Yes	No	No	No	No	No	No
HO1029	309 Exhibition Street	Yes	No	No	No	No	No	No
HO861	355-359 Exhibition Street, Melbourne	Yes	No	No	No	No	No	No
HO637	Milton House, 21-25 Flinders Lane, Melbourne	-	-	-	-	Yes Ref No H582	Yes	No
HO1030	61-73 Flinders Lane	Yes	No	No	No	No	No	No
HO1270 Interim control	Swiss Club of Victoria, 87-89 Flinders Lane, Melbourne	No	No	No	No	No	No	No
Expiry date: 29 May 2020	Incorporated document:							
29 Way 2020	Hoddle Grid Heritage Review: Heritage Inventory, September 2018							
	Statement of Significance:							

PS map ref	Heritage place	External paint controls apply?	Internal alteration controls apply?	Tree controls apply?	Outbuildings or fences not exempt under Clause 43.01-4	the Victorian Heritage	Prohibited uses permitted?	Aboriginal heritage place?
	Hoddle Grid Heritage Review: Statements of Significance, September 2018							
HO1032	125-127 Flinders Lane	Yes	No	No	No	No	No	No
HO638	Warehouse, 129-131 Flinders Lane, Melbourne	-	-	-	-	Yes Ref No H428	Yes	No
HO1292 Interim control Expiry date: 29 May 2020	Former Bank of New South Wales, 137-139 Flinders Lane, Melbourne Incorporated document: Hoddle Grid Heritage Review: Heritage Inventory, September 2018 Statement of Significance: Hoddle Grid Heritage Review: Statements of Significance, September 2018	No	No	No	No	No	No	No
HO1033	141-143 Flinders Lane	Yes	No	No	No	No	No	No
HO639	167-173 Flinders Lane, Melbourne	Yes	No	No	No	No	No	No
HO640	197-203 Flinders Lane, Melbourne	Yes	No	No	No	No	No	No
HO642	Ross House, 247-251 Flinders Lane, Melbourne	-	-	-	-	Yes Ref No H627	Yes	No
HO643	253-265 Flinders Lane, Melbourne	Yes	No	No	No	No	No	No
HO645	267-279 Flinders Lane, Melbourne	Yes	No	No	No	No	No	No
HO647	325-347 Flinders Lane, Melbourne	Yes	No	No	No	No	No	No
HO648	Tavistock House, 383-387 Flinders Lane, Melbourne	-	-	-	-	Yes Ref No H787	Yes	No

PS map ref	Heritage place	External paint controls apply?	Internal alteration controls apply?	Tree controls apply?	Outbuildings or fences not exempt under Clause 43.01-4		Prohibited uses permitted?	Aboriginal heritage place?
HO641	234-236 Flinders Lane, Melbourne	Yes	No	No	No	No	No	No
HO644	258-260 Flinders Lane, Melbourne	Yes	No	No	No	No	No	No
HO646	302-308 Flinders Lane, Melbourne	Yes	No	No	No	No	No	No
HO1271 Interim control	Gordon Buildings, 384-386 Flinders Lane, Melbourne	No	No	No	No	No	No	No
Expiry date:	Incorporated document:							
29 May 2020	Hoddle Grid Heritage Review: Heritage Inventory, September 2018							
	Statement of Significance:							
	Hoddle Grid Heritage Review: Statements of Significance, September 2018							
HO1034	26-30 Flinders Street, Melbourne	Yes	No	No	No	No	No	No
HO1035	76-80 Flinders Street	Yes	No	No	No	No	No	No
HO766	Former Herald & Weekly Times Building, 46-74 Flinders Street and 2-8 Exhibition Street, Melbourne	-	-	-	-	Yes Ref No H1147	Yes	No
HO1272 Interim control	Dreman Building, 96-98 Flinders Street, Melbourne	No	No	No	No	No	No	No
Expiry date:	Incorporated document:							
29 May 2020	Hoddle Grid Heritage Review: Heritage Inventory, September 2018							
	Statement of Significance:							
	Hoddle Grid Heritage Review: Statements of Significance, September 2018							
HO1273 Interim control	Sunday School Union of Victoria,100-102 Flinders Street, Melbourne	No	No	No	No	No	No	No

PS map ref	Heritage place	External paint controls apply?	Internal alteration controls apply?	Tree controls apply?	Outbuildings or fences not exempt under Clause 43.01-4		Prohibited uses permitted?	Aboriginal heritage place?
Expiry date:	Incorporated document:							
29 May 2020	Hoddle Grid Heritage Review: Heritage Inventory, September 2018							
	Statement of Significance:							
	Hoddle Grid Heritage Review: Statements of Significance, September 2018							
HO1036	130-132 Flinders Street	Yes	No	No	No	No	No	No
HO1274 Interim	Epstein House, 134-136 Flinders Street, Melbourne	No	No	No	No	No	No	No
Expiry date:	Incorporated document:							
29 May 2020	Hoddle Grid Heritage Review: Heritage Inventory, September 2018							
	Statement of Significance:							
	Hoddle Grid Heritage Review: Statements of Significance, September 2018							
HO652	Duke of Wellington Hotel, 142-148 Flinders Street, Melbourne	-	-	-	-	Yes Ref No H1175	Yes	No
HO653	Former State Theatre, 150-162 Flinders Street, Melbourne	-	-	-	-	Yes Ref No H438	Yes	No
HO654	194-196 Flinders Street, Melbourne	Yes	No	No	No	No	No	No
HO655	St Pauls Cathedral Precinct, 198-202 Flinders Street, 24-40 Swanston Street & 197-205 Flinders Lane, Melbourne	-	-	-	-	Yes Ref No H18	Yes	No
HO649	Flinders Street Railway Station Complex, 207-361 Flinders Street, Melbourne and Underground Public Toilets, Flinders Street, Melbourne	-	-	-	-	Yes	Yes	No

PS map ref	Heritage place	External paint controls apply?	alteration	Tree controls apply?	Outbuildings or fences not exempt under Clause 43.01-4	the Victorian Heritage	Prohibited uses permitted?	Aboriginal heritage place?
						Ref No H1083 & Ref No H2148 & part Ref No H2094		
HO656	256-268 Flinders Street, Melbourne	Yes	No	No	No	No	No	No
HO658	292-298 Flinders Street, Melbourne	Yes	No	No	No	No	No	No
HO659	Commercial Travellers Association Building, 318-324 Flinders Street, Melbourne	-	-	-	-	Yes Ref No H934	Yes	No
HO1037	360-372 Flinders Street	Yes	No	No	No	No	No	No
HO660	390-398 Flinders Street, Melbourne	Yes	No	No	No	No	No	No
HO661	Former Customs House, 400 Flinders Street, Melbourne	-	-	-	-	Yes Ref No H1047	Yes	No
HO662	502-504 Flinders Street, Melbourne	Yes	No	No	No	No	No	No
HO1038	508-510 Flinders Street	Yes	No	No	No	No	No	No
HO1039	516-518 Flinders Street	Yes	No	No	No	No	No	No
HO1040	520-522 Flinders Street	Yes	No	No	No	No	No	No
HO1041	562-564 Flinders Street	Yes	No	No	No	No	No	No
HO483	RMIT Building No. 9, 1-55 Franklin Street, Melbourne	-	-	-	-	Yes Ref No H1506	Yes	No
HO663	Macs Hotel, 34-38 Franklin Street, Melbourne	-	-	-	-	Yes Ref No H51	Yes	No
HO1152	Former TAA Building	Yes	No	No	No	No	No	No

PS map ref	Heritage place	External paint controls apply?	Internal alteration controls apply?	Tree controls apply?	Outbuildings or fences not exempt under Clause 43.01-4	Included on the Victorian Heritage Register under the Heritage Act 2017?	Prohibited uses permitted?	Aboriginal heritage place?
	42-56 Franklin Street, Melbourne							
HO1042	63-67 Franklin Street	Yes	No	No	No	No	No	No
HO664	Currie and Richards Warehouse, 79-81 Franklin Street &3 Stewart Street, Melbourne	-	-	-	-	Yes Ref No H440	Yes	No
HO1153	Former Store 139-141 Franklin Street, Melbourne	Yes	No	No	No	No	No	No
HO1154	Former A G Healing Building 167-175 Franklin Street, Melbourne	Yes	No	No	No	No	No	No
HO1155	Café Building 211-213 Franklin Street, Melbourne	Yes	No	No	No	No	No	No
HO1157	Former A G Way Factory & Co (2) Rear 215-223 Franklin Street, Melbourne (Alternate address 186-190 A'Beckett Street, Melbourne)	Yes	No	No	No	No	No	No
HO1158	Former T A T Electric Co. factory 225-227 Franklin Street, Melbourne	Yes	No	No	No	No	No	No
HO1152	Former TAA Building 42-56 Franklin Street, Melbourne	Yes	No	No	No	No	No	No
HO1043	96-102 Franklin Street	Yes	No	No	No	No	No	No
HO1248 Interim control	Citipower (formerly Melbourne City Council Substation) 23-25 George Parade, Melbourne	No	No	No	No	No	No	No
Expiry date: 29 May 2020	Incorporated document: Hoddle Grid Heritage Review: Heritage Inventory, September 2018							

PS map ref	Heritage place	External paint controls apply?	alteration	Tree controls apply?	Outbuildings or fences not exempt under Clause 43.01-4	Included on the Victorian Heritage Register under the Heritage Act 2017?	Prohibited uses permitted?	Aboriginal heritage place?
	Statement of Significance:							
	Hoddle Grid Heritage Review: Statements of Significance, September 2018							
HO1044	4-6 and 8 Goldie Place	Yes	No	No	No	No	No	No
	Incorporated document:							
	Guildford and Hardware Laneways Heritage Study 2017: Heritage Inventory, November 2018 (Amended May 2019)							
	Statement of Significance:							
	Guildford and Hardware Laneways Heritage Study 2017: Statements of Significance, November 2018 (Amended May 2019)							
HO665	Former Penman & Dalziel warehouse	Yes	No	No	No	No	No	No
	55-57 Hardware Street, Melbourne							
	Incorporated document:							
	Guildford and Hardware Laneways Heritage Study 2017: Heritage Inventory, November 2018 (Amended May 2019)							
	Statement of Significance:							
	Guildford and Hardware Laneways Heritage Study 2017: Statements of Significance, November 2018 (Amended May 2019)							
HO667	Dynon's Building	Yes	No	No	No	No	No	No
	63-77 Hardware Lane, Melbourne							
	Incorporated document:							
	Guildford and Hardware Laneways Heritage Study 2017: Heritage Inventory, November 2018 (Amended May 2019)							

PS map ref	Heritage place	External paint controls apply?	Internal alteration controls apply?	Tree controls apply?	Outbuildings or fences not exempt under Clause 43.01-4	Included on the Victorian Heritage Register under the Heritage Act 2017?	Prohibited uses permitted?	Aboriginal heritage place?
	Statement of Significance:							
	Guildford and Hardware Laneways Heritage Study 2017: Statements of Significance, November 2018 (Amended May 2019)							
HO666	60-66 Hardware Street, Melbourne	Yes	No	No	No	No	No	No
	Incorporated document:							
	Guildford and Hardware Laneways Heritage Study 2017: Heritage Inventory, November 2018 (Amended May 2019)							
	Statement of Significance:							
	Guildford and Hardware Laneways Heritage Study 2017: Statements of Significance, November 2018 (Amended May 2019)							
HO1045	106-112 Hardware Street	Yes	No	No	No	No	No	No
	Incorporated document:							
	Guildford and Hardware Laneways Heritage Study 2017: Heritage Inventory, November 2018 (Amended May 2019)							
	Statement of Significance:							
	Guildford and Hardware Laneways Heritage Study 2017: Statements of Significance, November 2018 (Amended May 2019)							
HO668	11-13 Heffernan Lane, Melbourne	Yes	No	No	No	No	No	No
HO669	14-18 Heffernan Lane, Melbourne	Yes	No	No	No	No	No	No
HO1268 Interim control	Former Zander's No 2 Store, 11 Highlander Lane, Melbourne	No	No	No	No	No	No	No
Expiry date: 29 May 2020	Incorporated document:							

PS map ref	Heritage place	External paint controls apply?	alteration	Tree controls apply?	Outbuildings or fences not exempt under Clause 43.01-4	Included on the Victorian Heritage Register under the Heritage Act 2017?	Prohibited uses permitted?	Aboriginal heritage place?
	Hoddle Grid Heritage Review: Heritage Inventory, September 2018							
	Statement of Significance:							
	Hoddle Grid Heritage Review: Statements of Significance, September 2018							
HO1269 Interim	Warehouse, 11A Highlander Lane, Melbourne	No	No	No	No	No	No	No
control	Incorporated document:							
Expiry date: 29 May 2020	Hoddle Grid Heritage Review: Heritage Inventory, September 2018							
	Statement of Significance:							
	Hoddle Grid Heritage Review: Statements of Significance, September 2018							
HO1046	12-20 King Street	Yes	No	No	No	No	No	No
HO1250 Interim control	Former Melbourne Shipping Exchange, 25 King Street, Melbourne	No	No	No	No	No	No	No
Expiry date:	Incorporated document:							
29 May 2020	Hoddle Grid Heritage Review: Heritage Inventory, September 2018							
	Statement of Significance:							
	Hoddle Grid Heritage Review: Statements of Significance, September 2018							
HO671	27-31 King Street, Melbourne	Yes	No	No	No	No	No	No
HO1047	115-129 King Street	Yes	No	No	No	No	No	No
HO1048	131-135 King Street	Yes	No	No	No	No	No	No
HO678	239-241 King Street, Melbourne	Yes	No	No	No	No	No	No

PS map ref	Heritage place	External paint controls apply?	alteration	Tree controls apply?	Outbuildings or fences not exempt under Clause 43.01-4		Prohibited uses permitted?	Aboriginal heritage place?
HO670	Former Zanders No 3 Warehouse, 22-24 King Street, Melbourne	-	-	-	-	Yes Ref No H430	Yes	No
HO672	42-44 King Street, Melbourne	Yes	No	No	No	No	No	No
HO673	Former Levicks and Piper Wholesale Ironmongers Warehouse, 46-52 King Street, Melbourne	-	-	-	-	Yes Ref No H431	Yes	No
HO674	54-60 King Street, Melbourne	Yes	No	No	No	No	No	No
HO675	Former York Butter Factory, 62-66 King Street, Melbourne	-	-	-	-	Yes Ref No H396	Yes	No
HO676	120-138 King Street, Melbourne	Yes	No	No	No	No	No	No
HO677	Former F. Blight and Co. Warehouse, 234-244 King Street & 579-585 Lonsdale Street, Melbourne	-	-	-	-	Yes Ref No H66	Yes	No
HO679	248-250 King Street, Melbourne	Yes	No	No	No	No	No	No
HO1252 Interim control	Former Walton and Scott engineering works, 307-309 King Street, Melbourne	No	No	No	No	No	No	No
Expiry date:	Incorporated document:							
29 May 2020	Hoddle Grid Heritage Review: Heritage Inventory, September 2018							
	Statement of Significance:							
	Hoddle Grid Heritage Review: Statements of Significance, September 2018							
HO680	Shop and residence, 328-330 King Street, Melbourne	-	-	-	-	Yes Ref No H465	Yes	No

PS map ref	Heritage place	External paint controls apply?	alteration	Tree controls apply?	Outbuildings or fences not exempt under Clause 43.01-4	Included on the Victorian Heritage Register under the Heritage Act 2017?	Prohibited uses permitted?	Aboriginal heritage place?
HO681	Former Coops Shot Tower and Flanking Building, Knox Place, Melbourne	-	-	-	-	Yes Ref No H67	Yes	No
HO940	Cast Iron Urinal, La Trobe Street, Melbourne	-	-	-	-	Yes Ref No H2140	No	No
HO1275 Interim control Expiry date: 29 May 2020	Former Turn Verein Hall, later Grand United Order of Oddfellows Hall, 30-34 LaTrobe Street, Melbourne Incorporated document: Hoddle Grid Heritage Review: Heritage Inventory, September 2018 Statement of Significance: Hoddle Grid Heritage Review: Statements of Significance, September 2018	No	No	No	No	No	No	No
HO982	Francis Ormond Building (RMIT Building 1), 124-126 La Trobe Street, Melbourne	-	-	-	-	Yes Ref No H2157	Yes	No
HO481	Former Foresters Hall, 168-170 La Trobe Street, Melbourne	-	-	-	-	Yes Ref No H1495	Yes	No
HO1049	284-294 La Trobe Street	Yes	No	No	No	No	No	No
HO682	Welsh Church and Hall, 320 La Trobe Street, Melbourne	-	-	-	-	Yes Ref No H536	Yes	No
HO1208	Former John Dickinson & Co warehouse 337-339 LaTrobe Street, Melbourne Incorporated document:	Yes	No	No	No	No	No	No

PS map ref	Heritage place	External paint controls apply?	Internal alteration controls apply?	Tree controls apply?	Outbuildings or fences not exempt under Clause 43.01-4	Included on the Victorian Heritage Register under the Heritage Act 2017?	Prohibited uses permitted?	Aboriginal heritage place?
	Guildford and Hardware Laneways Heritage Study 2017: Heritage Inventory, November 2018 (Amended May 2019)							
	Statement of Significance:							
	Guildford and Hardware Laneways Heritage Study 2017: Statements of Significance, November 2018 (Amended May 2019)							
HO684	William Angliss College, 537-557 La Trobe Street and 552-578 Little Lonsdale Street, Melbourne	-	-	-	-	Yes Ref No H1507	Yes	No
HO941	William Angliss College (Balance), 537-557 La Trobe Street and 552-578 Little Lonsdale Street, Melbourne	Yes	No	No	No	No	No	No
HO685	Gordon House, 24-38 Little Bourke Street, Melbourne	-	-	-	-	Yes Ref No H443	Yes	No
HO923	Former Angliss & Co Stables, 40-44 Little Bourke Street, Melbourne	-	-	-	-	Yes Ref No H2028	Yes	No
HO686	93 Little Bourke Street, Melbourne	Yes	No	No	No	No	No	No
HO687	105-109 Little Bourke Street, Melbourne	Yes	No	No	No	No	No	No
HO688	108-110 Little Bourke Street, Melbourne	Yes	No	No	No	No	No	No
HO689	Sum Kum Lee, 112-114 Little Bourke Street, Melbourne	-	-	-	-	Yes Ref No H442	Yes	No
HO690	113-125 Little Bourke Street, Melbourne	Yes	No	No	No	No	No	No
HO691	116-118 Little Bourke Street, Melbourne	Yes	No	No	No	No	No	No
HO692	Chinese Mission Church, 196 Little Bourke Street, Melbourne	-	-	-	-	Yes	Yes	No

PS map ref	Heritage place	External paint controls apply?	alteration	Tree controls apply?	Outbuildings or fences not exempt under Clause 43.01-4	Included on the Victorian Heritage Register under the Heritage Act 2017?	Prohibited uses permitted?	Aboriginal heritage place?
						Ref No H2175		
HO693	Num Pon Soon Society Building, 200-202 Little Bourke Street, Melbourne	-	-	-	-	Yes Ref No H485	Yes	No
HO694	204-206 Little Bourke Street, Melbourne	Yes	No	No	No	No	No	No
HO695	212-220 Little Bourke Street, Melbourne	Yes	No	No	No	No	No	No
HO696	232-238 Little Bourke Street, Melbourne	Yes	No	No	No	No	No	No
HO697	Former Money Order Post Office and Savings Bank, 318 Little Bourke Street, Melbourne	-	-	-	-	Yes Ref No H623	Yes	No
HO1050	361-363 Little Bourke Street	Yes	No	No	No	No	No	No
	Incorporated document:							
	Guildford and Hardware Laneways Heritage Study 2017: Heritage Inventory, November 2018 (Amended May 2019)							
	Statement of Significance:							
	Guildford and Hardware Laneways Heritage Study 2017: Statements of Significance, November 2018 (Amended May 2019)							
HO1051	362-364 Little Bourke Street	Yes	No	No	No	No	No	No
	Incorporated document:							
	Guildford and Hardware Laneways Heritage Study 2017: Heritage Inventory, November 2018 (Amended May 2019)							
	Statement of Significance:							
	Guildford and Hardware Laneways Heritage Study 2017: Statements of Significance, November 2018 (Amended May 2019)							

PS map ref	Heritage place	External paint controls apply?	Internal alteration controls apply?	Tree controls apply?	Outbuildings or fences not exempt under Clause 43.01-4		Prohibited uses permitted?	Aboriginal heritage place?
HO1052	365-367 Little Bourke Street	Yes	No	No	No	No	No	No
	Incorporated document:							
	Guildford and Hardware Laneways Heritage Study 2017: Heritage Inventory, November 2018 (Amended May 2019)							
	Statement of Significance:							
	Guildford and Hardware Laneways Heritage Study 2017: Statements of Significance, November 2018 (Amended May 2019)							
HO1053	373-375 Little Bourke Street	Yes	No	No	No	No	No	No
HO1054	434-436 Little Bourke Street.	Yes	No	No	No	No	No	No
HO698	Federal Court of Australia, 442-460 Little Bourke Street, Melbourne	-	-	-	-	Yes Ref No H1476	Yes	No
HO699	493-495 Little Bourke Street, Melbourne	Yes	No	No	No	No	No	No
HO700	Rear of 558 Little Bourke Street, Melbourne	Yes	No	No	No	No	No	No
HO701	562-566 Little Bourke Street, Melbourne	Yes	No	No	No	No	No	No
HO1276 Interim	Shop, 37 Little Collins Street, Melbourne	No	No	No	No	No	No	No
control	Incorporated document:							
Expiry date: 29 May 2020	Hoddle Grid Heritage Review: Heritage Inventory, September 2018							
	Statement of Significance:							
	Hoddle Grid Heritage Review: Statements of Significance, September 2018							
HO1277 Interim control	Former Wenley Motor Garage, 39-41 Little Collins Street, Melbourne	No	No	No	No	No	No	No

Expiry date: 29 May 2020  Incorporated document: Hoddle Grid Heritage Review: Heritage September 2018  Statement of Significance: Hoddle Grid Heritage Review: State Significance, September 2018  HO1055  68-70 Little Collins Street  Shocko House (Former Godfrey's B							
September 2018  Statement of Significance:  Hoddle Grid Heritage Review: State Significance, September 2018  HO1055  68-70 Little Collins Street							1
Hoddle Grid Heritage Review: State Significance, September 2018  HO1055 68-70 Little Collins Street	ements of		1				
Significance, September 2018  HO1055 68-70 Little Collins Street	ements of						
HO1255 Interim Shocko House (Former Godfrev's B	Yes	No	No	No	No	No	No
control 188-194 Little Collins Street, Melbou		No	No	No	No	No	No
Expiry date: Incorporated document:							
29 May 2020  Hoddle Grid Heritage Review: Heritag September 2018	ge Inventory,						
Statement of Significance:							
Hoddle Grid Heritage Review: State Significance, September 2018	ements of						
HO702 281-283 Little Collins Street, Melbou	urne Yes	No	No	No	No	No	No
HO703 Yule House,309-311 Little Collins St	treet, -	-	-	-	Yes	Yes	No
Melbourne					Ref No H2233		
HO1210 Benjamin House	Yes	No	No	No	No	No	No
358-360 Little Collins Street							
Incorporated document:							
Guildford and Hardware Laneways I Study 2017: Heritage Inventory, Nove (Amended May 2019)							
Statement of Significance:							

PS map ref	Heritage place	External paint controls apply?	Internal alteration controls apply?	Tree controls apply?	Outbuildings or fences not exempt under Clause 43.01-4	the Victorian Heritage	Prohibited uses permitted?	Aboriginal heritage place?
	Guildford and Hardware Laneways Heritage Study 2017: Statements of Significance, November 2018 (Amended May 2019)							
HO1211	Former Rosenthal & Co premises	Yes	No	No	No	No	No	No
	362-364 Little Collins Street							
	Incorporated document:							
	Guildford and Hardware Laneways Heritage Study 2017: Heritage Inventory, November 2018 (Amended May 2019)							
	Statement of Significance:							
	Guildford and Hardware Laneways Heritage Study 2017: Statements of Significance, November 2018 (Amended May 2019)							
HO1056	392-396 Little Collins Street	Yes	No	No	No	No	No	No
HO705	Stalbridge Chambers, 435-443 Little Collins Street, Melbourne	-	-	-	-	Yes Ref No H502	Yes	No
HO1057	538-542 Little Collins Street	Yes	No	No	No	No	No	No
HO1278 Interim control	Warehouses, 577-583 Little Collins Street, Melbourne	No	No	No	No	No	No	No
Expiry date:	Incorporated document:							
29 May 2020	Hoddle Grid Heritage Review: Heritage Inventory, September 2018							
	Statement of Significance:							
	Hoddle Grid Heritage Review: Statements of Significance, September 2018							
HO1279 Interim control	Commercial building, 582-584 Little Collins Street, Melbourne	No	No	No	No	No	No	No

PS map ref	Heritage place	External paint controls apply?	alteration	Tree controls apply?	Outbuildings or fences not exempt under Clause 43.01-4		Prohibited uses permitted?	Aboriginal heritage place?
Expiry date:	Incorporated document:							
29 May 2020	Hoddle Grid Heritage Review: Heritage Inventory, September 2018							
	Statement of Significance:							
	Hoddle Grid Heritage Review: Statements of Significance, September 2018							
HO706	585-587 Little Collins Street, Melbourne	Yes	No	No	No	No	No	No
HO704	430-436 Little Collins Street, Melbourne	Yes	No	No	No	No	No	No
HO1280 Interim control Expiry date: 29 May 2020	Former Melbourne and Metropollitan Tramways Board Building, 616-622 Little Collins Street, Melbourne Incorporated document:	No	No	No	No	No	No	No
29 May 2020	Hoddle Grid Heritage Review: Heritage Inventory, September 2018							
	Statement of Significance:							
	Hoddle Grid Heritage Review: Statements of Significance, September 2018							
HO1058	25 Little Lonsdale Street	Yes	No	No	No	No	No	No
HO707	Former Oldfellows Hotel 33-39 Little Lonsdale Street, Melbourne	-	-	-	-	Yes Ref No H2266	Yes	No
HO1296 Interim control	Residences, 120-122 Little Lonsdale Street, Melbourne	No	No	No	No	No	No	No
Expiry date:	Incorporated document:							
29 May 2020	Hoddle Grid Heritage Review: Heritage Inventory, September 2018							
	Statement of Significance:							

PS map ref	Heritage place	External paint controls apply?	Internal alteration controls apply?	Tree controls apply?	Outbuildings or fences not exempt under Clause 43.01-4	Included on the Victorian Heritage Register under the Heritage Act 2017?	Prohibited uses permitted?	Aboriginal heritage place?
	Hoddle Grid Heritage Review: Statements of Significance, September 2018							
HO989	Former Leitrim Hotel, 128-130 Little Lonsdale Street, Melbourne	-	-	-	-	Yes Ref No H2242	Yes	No
HO1059	194-196 Little Lonsdale Street	Yes	No	No	No	No	No	No
HO1060	198-200 Little Lonsdale Street	Yes	No	No	No	No	No	No
HO708	Office, 202 Little Lonsdale Street, Melbourne	-	-	-	-	Yes Ref No H509	Yes	No
HO709	Heape Court Warehouse, Rear of 361-365 Little Lonsdale Street, Melbourne	-	-	-	-	Yes Ref No H826	Yes	No
	Incorporated document:					110111011020		
	Guildford and Hardware Laneways Heritage Study 2017: Heritage Inventory, November 2018 (Amended May 2019)							
	Statement of Significance:							
	Guildford and Hardware Laneways Heritage Study 2017: Statements of Significance, November 2018 (Amended May 2019)							
HO1061	372-378 Little Lonsdale Street	Yes	No	No	No	No	No	No
HO1281 Interim control	Shops 470-472 Little Lonsdale Street Incorporated document:	No	No	No	No	No	No	No
Expiry date: 29 May 2020	Hoddle Grid Heritage Review: Heritage Inventory, September 2018							
	Statement of Significance:							
	Hoddle Grid Heritage Review: Statements of Significance, September 2018							

PS map ref	Heritage place	External paint controls apply?	alteration	Tree controls apply?	Outbuildings or fences not exempt under Clause 43.01-4	Included on the Victorian Heritage Register under the Heritage Act 2017?	Prohibited uses permitted?	Aboriginal heritage place?
HO1282 Interim control	Residences, 474 Little Lonsdale Street, Melbourne	No	No	No	No	No	No	No
Expiry date:	Incorporated document:							
29 May 2020	Hoddle Grid Heritage Review: Heritage Inventory, September 2018							
	Statement of Significance:							
	Hoddle Grid Heritage Review: Statements of Significance, September 2018							
HO1062	523-525 Little Lonsdale Street	Yes	No	No	No	No	No	No
HO1253 Interim	53-57 Lonsdale Street, Melbourne	No	No	No	No	No	No	No
control	Incorporated document:							
Expiry date: 29 May 2020	Hoddle Grid Heritage Review: Heritage Inventory, September 2018							
	Statement of Significance:							
	Hoddle Grid Heritage Review: Statements of Significance, September 2018							
HO1063	326 Lonsdale Street	Yes	No	No	No	No	No	No
HO1212	Former F Lowe & Co store	Yes	No	No	No	No	No	No
	369-371 Lonsdale Street (rear)							
	Incorporated document:							
	Guildford and Hardware Laneways Heritage Study 2017: Heritage Inventory, November 2018 (Amended May 2019)							
	Statement of Significance:							
	Guildford and Hardware Laneways Heritage Study 2017: Statements of Significance, November 2018 (Amended May 2019)							

PS map ref	Heritage place	External paint controls apply?	Internal alteration controls apply?	Tree controls apply?	Outbuildings or fences not exempt under Clause 43.01-4	Included on the Victorian Heritage Register under the Heritage Act 2017?	Prohibited uses permitted?	Aboriginal heritage place?
HO716	Former Edward Keep & Co warehouse	Yes	No	No	No	No	No	No
	377-381 Lonsdale Street, Melbourne							
	Incorporated document:							
	Guildford and Hardware Laneways Heritage Study 2017: Heritage Inventory, November 2018 (Amended May 2019)							
	Statement of Significance:							
	Guildford and Hardware Laneways Heritage Study 2017: Statements of Significance, November 2018 (Amended May 2019)							
HO1254 Interim control	Lauren's House, 414-416 Lonsdale Street, Melbourne	No	No	No	No	No	No	No
Expiry date:	Incorporated document:							
29 May 2020	Hoddle Grid Heritage Review: Heritage Inventory, September 2018							
	Statement of Significance:							
	Hoddle Grid Heritage Review: Statements of Significance, September 2018							
HO1064	439-445 Lonsdale Street	Yes	No	No	No	No	No	No
HO718	Supreme Court Annexe, 455-469 Lonsdale Street, Melbourne	-	-	-	-	Yes Ref No H1478	Yes	No
HO721	Seabrook House, 573-577 Lonsdale Street, Melbourne	-	-	-	-	Yes Ref No H68	Yes	No
HO710	Former Black Eagle Hotel	-	-	-	-	Yes	Yes	No
	42-44 Lonsdale Street, Melbourne					Ref No H2265		
HO711	64-78 Lonsdale Street, Melbourne	Yes	No	No	No	No	No	No

PS map ref	Heritage place	External paint controls apply?	alteration	Tree controls apply?	Outbuildings or fences not exempt under Clause 43.01-4	the Victorian Heritage	Prohibited uses permitted?	Aboriginal heritage place?
HO712	Wesley Church Complex, 118-148 Lonsdale Street & 117-147 Little Lonsdale Street, Melbourne	-	-	-	-	Yes Ref No H12	Yes	No
HO713	Former Queen Victoria Hospital Tower & Perimeter fence, 180- 222 Lonsdale Street and 278-300 Swanston Street, Melbourne	-	-	-	-	Yes Ref No H956	Yes	No
HO714	St Francis Catholic Church, 326 Lonsdale Street, Melbourne	-	-	-	-	Yes Ref No H13	Yes	No
HO717	436-450 Lonsdale Street, Melbourne	Yes	No	No	No	No	No	No
HO719	472-474 Lonsdale Street, Melbourne	Yes	No	No	No	No	No	No
HO720	Former Residence & Shop, 556-558 Lonsdale Street, Melbourne	-	-	-	-	Yes Ref No H441	Yes	No
HO722	612-622 Lonsdale Street, Melbourne	Yes	No	No	No	No	No	No
HO1283 Interim control	Reed House formerly Southern Cross Assurance Co. 8-12 Market Street, Melbourne	No	No	No	No	No	No	No
Expiry date:	Incorporated document:							
29 May 2020	Hoddle Grid Heritage Review: Heritage Inventory, September 2018							
	Statement of Significance:							
	Hoddle Grid Heritage Review: Statements of Significance, September 2018							
HO723	Former Port of Melbourne Authority Building, 29-31 Market Street, Melbourne	-	-	-	-	Yes Ref No H965	Yes	No
HO724	Central Bonding Warehouses 15-19 McKillop Street, Melbourne	Yes	No	No	No	No	No	No

PS map ref	Heritage place	External paint controls apply?	Internal alteration controls apply?	Tree controls apply?	Outbuildings or fences not exempt under Clause 43.01-4	Included on the Victorian Heritage Register under the Heritage Act 2017?	Prohibited uses permitted?	Aboriginal heritage place?
	Incorporated document:							
	Guildford and Hardware Laneways Heritage Study 2017: Heritage Inventory, November 2018 (Amended May 2019)							
	Statement of Significance:							
	Guildford and Hardware Laneways Heritage Study 2017: Statements of Significance, November 2018 (Amended May 2019)							
HO725	Warehouse	Yes	No	No	No	No	No	No
	18-22 McKillop Street, Melbourne							
	Incorporated document:							
	Guildford and Hardware Laneways Heritage Study 2017: Heritage Inventory, November 2018 (Amended May 2019)							
	Statement of Significance:							
	Guildford and Hardware Laneways Heritage Study 2017: Statements of Significance, November 2018 (Amended May 2019)							
HO1065	14-30 Melbourne Place	Yes	No	No	No	No	No	No
HO726	Warehouses, 23-31 Niagara Lane, Melbourne	-	-	-	-	Yes	Yes	No
	Incorporated document:					Ref No H473		
	Guildford and Hardware Laneways Heritage Study 2017: Heritage Inventory, November 2018 (Amended May 2019)							
	Statement of Significance:							
	Guildford and Hardware Laneways Heritage Study 2017: Statements of Significance, November 2018 (Amended May 2019)							

PS map ref	Heritage place	External paint controls apply?	alteration	Tree controls apply?	Outbuildings or fences not exempt under Clause 43.01-4	Included on the Victorian Heritage Register under the Heritage Act 2017?	Prohibited uses permitted?	Aboriginal heritage place?
HO942	Warehouses,18 & 30 Oliver Lane, Melbourne	-	-	-	-	Yes Ref No H1135	Yes	No
HO1257 Interim control	Citipower (former MCC Substation) 10-14 Park Street, Melbourne	No	No	No	No	No	No	No
Expiry date:	Incorporated document:							
29 May 2020	Hoddle Grid Heritage Review: Heritage Inventory, September 2018							
	Statement of Significance:							
	Hoddle Grid Heritage Review: Statements of Significance, September 2018							
HO417	Cottages, Royal Freemasons Homes, 313 Punt Road and 31-75 Moubray Street, Melbourne	-	-	-	-	Yes Ref No H2271	Yes	No
HO943	Underground Public Toilets, Queen Street, Melbourne	-	-	-	-	Yes Ref No H2109	Yes	No
HO727	7-11 Queen Street, Melbourne	Yes	No	No	No	No	No	No
HO728	Lombard Building, 15-17 Queen Street, Melbourne	-	-	-	-	Yes Ref No H460	Yes	No
HO729	Alkira House, 18 Queen Street, Melbourne	-	-	-	-	Yes Ref No H397	Yes	No
HO1066	20-26 Queen Street	Yes	No	No	No	No	No	No
HO1067	37-41 Queen Street	Yes	No	No	No	No	No	No
HO1284 Interim control	SDA House, formerly Norwich Union Insurance building, 53-57 Queen Street, Melbourne	No	No	No	No	No	No	No
Expiry date:								

PS map ref	Heritage place	External paint controls apply?	Internal alteration controls apply?	Tree controls apply?	Outbuildings or fences not exempt under Clause 43.01-4		Prohibited uses permitted?	Aboriginal heritage place?
29 May 2020	Incorporated document:							
	Hoddle Grid Heritage Review: Heritage Inventory, September 2018							
	Statement of Significance:							
	Hoddle Grid Heritage Review: Statements of Significance, September 2018							
HO731	93-95 Queen Street, Melbourne	Yes	No	No	No	No	No	No
HO1068 Interim Controls	Former RACV Club, 111-129 Queen Street, Melbourne	Yes	No	No	No	No	No	No
Expiry Date: 29	Incorporated document:							
May 2020	Hoddle Grid Heritage Review: Heritage Inventory, September 2018							
	Statement of Significance:							
	Hoddle Grid Heritage Review: Statements of Significance, September 2018							
HO1069	118-126 Queen Street	Yes	No	No	No	No	No	No
HO1213	Scottish Amicable Building	Yes	No	No	No	No	No	No
	128-146 Queen Street, Melbourne							
	Incorporated document:							
	Guildford and Hardware Laneways Heritage Study 2017: Heritage Inventory, November 2018 (Amended May 2019)							
	Statement of Significance:							
	Guildford and Hardware Laneways Heritage Study 2017: Statements of Significance, November 2018 (Amended May 2019)							

PS map ref	Heritage place	External paint controls apply?	alteration	Tree controls apply?	Outbuildings or fences not exempt under Clause 43.01-4	the Victorian Heritage	Prohibited uses permitted?	Aboriginal heritage place?
HO1258 Interim control	Victoria Club Building, 131-141 Queen Street, Melbourne	No	No	No	No	No	No	No
Expiry date:	Incorporated document:							
29 May 2020	Hoddle Grid Heritage Review: Heritage Inventory, September 2018							
	Statement of Significance:							
	Hoddle Grid Heritage Review: Statements of Significance, September 2018							
HO1070	203-205 Queen Street	Yes	No	No	No	No	No	No
HO1071	217-219 Queen Street	Yes	No	No	No	No	No	No
HO732	Titles Office, 247-283 Queen Street, Melbourne	-	-	-	-	Yes Ref No H1529	Yes	No
HO733	Former Records Office, 287-297 Queen Street, Melbourne	-	-	-	-	Yes Ref No H1528	Yes	No
HO985	316-322 Queen Street	Yes	No	No	No	No	No	No
HO735	Bank of New South Wales, 375 Queen Street, Melbourne	-	-	-	-	Yes Ref No H90	Yes	No
HO734	Former Residence, 300 Queen Street, Melbourne	-	-	-	-	Yes Ref No H806	Yes	No
HO1160	Melbourne Terrace Apartments	Yes	No	No	No	No	No	No
	408-416 Queen Street, Melbourne							
HO791	Queens Bridge over Yarra River, Queensbridge Street, Melbourne	-	-	-	-	Yes Ref No H1448	Yes	No

PS map ref	Heritage place	External paint controls apply?	Internal alteration controls apply?	Tree controls apply?	Outbuildings or fences not exempt under Clause 43.01-4	the Victorian Heritage	Prohibited uses permitted?	Aboriginal heritage place?
HO100	Warehouse	Yes	No	No	No	No	No	No
	278 Queensberry St and rear part of 618-630 Elizabeth Street, Carlton							
HO1285 Interim	Lyceum Club, 2-18 Ridgway Place, Melbourne	No	No	No	No	No	No	No
control	Incorporated document:							
Expiry date: 29 May 2020	Hoddle Grid Heritage Review: Heritage Inventory, September 2018							
	Statement of Significance:							
	Hoddle Grid Heritage Review: Statements of Significance, September 2018							
HO1259 Interim control	Former Ridgway Terrace, 20 Ridgeway Place, Melbourne	No	No	No	No	No	No	No
Expiry date:	Incorporated document:							
29 May 2020	Hoddle Grid Heritage Review: Heritage Inventory, September 2018							
	Statement of Significance:							
	Hoddle Grid Heritage Review: Statements of Significance, September 2018							
HO944	Eight Hour Monument, Russell Street, Melbourne	-	-	-	-	Yes	No	No
						Ref No H2084		
HO945	Underground Public Toilets, Russell Street, Melbourne	-	-	-	-	Yes Ref No H2108	Yes	No
HO1072	42-44 Russell Street	Yes	No	No	No	No	No	No
HO919	Former Victoria Car Park, 103-107 Russell Street & 181-191 Little Collins Street, Melbourne	-	-	-	-	Yes Ref No H2001	No	No

PS map ref	Heritage place	External paint controls apply?	Internal alteration controls apply?	Tree controls apply?	Outbuildings or fences not exempt under Clause 43.01-4		Prohibited uses permitted?	Aboriginal heritage place?
HO1260 Interim	166 Russell Street, Melbourne	No	No	No	No	No	No	No
control	Incorporated document:							
Expiry date: 29 May 2020	Hoddle Grid Heritage Review: Heritage Inventory, September 2018							
	Statement of Significance:							
	Hoddle Grid Heritage Review: Statements of Significance, September 2018							
HO736	199-203 Russell Street, Melbourne	Yes	No	No	No	No	No	No
HO1073	288-294 Russell Street	Yes	No	No	No	No	No	No
HO487	Magistrates Court, 325-343 Russell Street, Melbourne	-	-	-	-	Yes Ref No H1010	Yes	No
HO484	City Watch House, 345-355 Russell Street, Melbourne	-	-	-	-	Yes Ref No H1006	Yes	No
HO486	Police Garage, 357-375 Russell Street, Melbourne	-	-	-	-	Yes Ref No H912	Yes	No
HO789	Old Melbourne Goal, 377 Russell Street, Melbourne	-	-	-	-	Yes Ref No H1553	Yes	No
HO485	Emily McPherson College, 379-405 Russell Street, Melbourne	-	-	-	-	Yes Ref No H1646	Yes	No
HO847	32-38 Russell Street, Melbourne	Yes	No	No	No	No	No	No
HO488	Police Headquarters Complex, 336-376 Russell Street, Melbourne	-	-	-	-	Yes Ref No H913	Yes	No
HO1095	Total House, 170-190 Russell Street, Melbourne	-	-	-	-	Yes	Yes	No

PS map ref	Heritage place	External paint controls apply?	alteration	Tree controls apply?	Outbuildings or fences not exempt under Clause 43.01-4	the Victorian Heritage	Prohibited uses permitted?	Aboriginal heritage place?
						Ref No H2329		
HO848	380 Russell Street, Melbourne	Yes	No	No	No	No	No	No
HO849	394 Russell Street, Melbourne	Yes	No	No	No	No	No	No
HO489	Shrine of Remembrance, 2-42 Domain Road, Melbourne	-	-	-	-	Yes Ref No H848	Yes	No
HO1234	St Kilda Road, Melbourne and Tram Shelter, Cnr St. Kilda Road & High Street, Melbourne	-	-	-	-	Yes Ref No H2359 & Ref No H1868 & part Ref No H1447 & part Ref No H2378	Yes	-
HO398	Domain Parklands and LaTrobe's Cottage, St Kilda Road and Domain Road and Dallas Brooks Drive, Melbourne	-	-	-	-	Yes Ref No H2304 & Ref No H1076 & part Ref No H1447	Yes	No
HO946	Marquis of Linlithgow Memorial, Kings Domain, St Kilda Road and Government House Drive and Anzac Avenue, Melbourne	-	-	-	-	Yes Ref No H366	No	No
HO947	Queen Victoria Memorial, Queen Victoria Gardens, St Kilda Road and Alexandra Avenue and Linlithgow Avenue, Melbourne	-	-	-	-	Yes Ref No H369	No	No
HO948	Boer War Monument, Kings Domain, St Kilda Road and Government House Drive, Melbourne	-	-	-	-	Yes Ref No H382	No	No

PS map ref	Heritage place	External paint controls apply?	Internal alteration controls apply?	Tree controls apply?	Outbuildings or fences not exempt under Clause 43.01-4	Included on the Victorian Heritage Register under the Heritage Act 2017?	Prohibited uses permitted?	Aboriginal heritage place?
HO400	Melbourne Grammar School, 345-369 & 355 St Kilda Road, 93-151 Domain St, 2-124 Bromby St &1-99 Domain Rd, Melbourne	-	-	-	-	Yes Ref No H19	Yes	No
HO490	Former Kellow Falkiner Showrooms, 375-385 St. Kilda Road, Melbourne	-	-	-	-	Yes Ref No H668	Yes	No
HO491	Majella, 473-475 St. Kilda Road, Melbourne	-	-	-	-	Yes Ref No H783	Yes	No
HO492	Royal Vic. Institute for the Blind, 557-563 St. Kilda Road & 1-23 Moubray Street, Melbourne	-	-	-	-	Yes Ref No H1002	Yes	No
HO949	Former Victorian Deaf and Dumb Institution, 583-597 St Kilda Road, Melbourne	-	-	-	-	Yes Ref No H2122	Yes	No
HO950	Overhead Water Tank, Spencer Street, Melbourne	-	-	-	-	Yes Ref No H2117	Yes	No
HO1074	2-8 Spencer Street	Yes	No	No	No	No	No	No
HO1075	10-22 Spencer Street	Yes	No	No	No	No	No	No
HO1076	66-70 Spencer Street	Yes	No	No	No	No	No	No
HO1077	122-132 Spencer Street	Yes	No	No	No	No	No	No
HO737	204-240 Spencer Street, Melbourne	Yes	No	No	No	No	No	No
HO1235	Shell House, 1 Spring Street, Melbourne	-	-	-	-	Yes Ref No H2365	Yes	-
HO738	The Former Campbell Residence, 53-65 Spring Street & 1-9 Collins Street, Melbourne	-	-	-	-	Yes Ref No H1945	Yes	No

PS map ref	Heritage place	External paint controls apply?	Internal alteration controls apply?	Tree controls apply?	Outbuildings or fences not exempt under Clause 43.01-4	Included on the Victorian Heritage Register under the Heritage Act 2017?	Prohibited uses permitted?	Aboriginal heritage place?
HO1262 Interim	Treasury Gate, 93-101 Spring Street, Melbourne	No	No	No	No	No	No	No
control	Incorporated document:							
Expiry date: 29 May 2020	Hoddle Grid Heritage Review: Heritage Inventory, September 2018							
	Statement of Significance:							
	Hoddle Grid Heritage Review: Statements of Significance, September 2018							
HO739	Hotel Windsor, 103-137 Spring Street &1-17 Bourke Street, Melbourne	-	-	-	-	Yes Ref No H764	Yes	No
HO175	Parliament House, (including grounds, works & fences), 110-160 Spring Street &1-11 Gisborne Street, Melbourne	-	-	-	-	Yes Ref No H1722	Yes	No
HO740	Princess Theatre, 163-181 Spring Street & 1-17 Little Bourke Street, Melbourne	-	-	-	-	Yes Ref No H93	Yes	No
HO1263 Interim	Park Tower, 199-207 Spring Street, Melbourne	No	No	No	No	No	No	No
control	Incorporated document:							
Expiry date: 29 May 2020	Hoddle Grid Heritage Review: Heritage Inventory, September 2018							
	Statement of Significance:							
	Hoddle Grid Heritage Review: Statements of Significance, September 2018							
HO741	261 Spring Street, Melbourne	Yes	No	No	No	No	No	No
HO1078	267-271 Spring Street	Yes	No	No	No	No	No	No
HO476	Royal Australasian College of Surgeons, 250-290 Spring Street &2-40 Victoria Parade, Melbourne	-	-	-	-	Yes Ref No H870	Yes	No

PS map ref	Heritage place	External paint controls apply?	Internal alteration controls apply?	Tree controls apply?	Outbuildings or fences not exempt under Clause 43.01-4	Included on the Victorian Heritage Register under the Heritage Act 2017?	Prohibited uses permitted?	Aboriginal heritage place?
HO911	Tramway Signal Cabin, Waiting Shelter & Conveniences, Swanston Street & Victoria Street, Melbourne	-	-	-	-	Yes Ref No H1686	Yes	No
HO744	Young and Jackson's Princes Bridge Hotel, 1-7 Swanston Street, cnr Flinders Street, Melbourne	-	-	-	-	Yes Ref No H708	Yes	No
HO745	Nicholas Building, 31-41 Swanston Street, Melbourne	-	-	-	-	Yes Ref No H2119	Yes	No
HO746	Melbourne Town Hall and Administration Building, 90-130 Swanston Street, Melbourne	-	-	-	-	Yes Ref No H1	Yes	No
HO747	Capitol House, 109-117 Swanston Street, Melbourne	-	-	-	-	Yes Ref No H471	Yes	No
HO748	Century Building,125-133 Swanston Street, Melbourne	-	-	-	-	Yes Ref No H2250	Yes	No
HO1079	135-137 Swanston Street	Yes	No	No	No	No	No	No
HO1294 Interim control	Sanders and Levy Building, 149-153 Swanston Street, Melbourne	No	No	No	No	No	No	No
Expiry date:	Incorporated document:							
29 May 2020	Hoddle Grid Heritage Review: Heritage Inventory, September 2018							
	Statement of Significance:							
	Hoddle Grid Heritage Review: Statements of Significance, September 2018							
HO1295 Interim control	Bank of Australasia (former) 152-156 Swanston Street, Melbourne	No	No	No	No	No	No	No
Expiry date:								

PS map ref	Heritage place	External paint controls apply?	Internal alteration controls apply?	Tree controls apply?	Outbuildings or fences not exempt under Clause 43.01-4	Included on the Victorian Heritage Register under the Heritage Act 2017?	Prohibited uses permitted?	Aboriginal heritage place?
29 May 2020	Incorporated document:							
	Hoddle Grid Heritage Review: Heritage Inventory, September 2018							
	Statement of Significance:							
	Hoddle Grid Heritage Review: Statements of Significance, September 2018							
HO1080	163-165 Swanston Street	Yes	No	No	No	No	No	No
HO1291 Interim control	Shop and residence, 215-217 Swanston Street, Melbourne	No	No	No	No	No	No	No
Expiry date:	Incorporated document:							
29 May 2020	Hoddle Grid Heritage Review: Heritage Inventory, September 2018							
	Statement of Significance:							
	Hoddle Grid Heritage Review: Statements of Significance, September 2018							
HO749	Former ANZ Bank, 219-225 Swanston Street, Melbourne	-	-	-	-	Yes Ref No H390	Yes	No
HO750	226-238 Swanston Street, Melbourne	Yes	No	No	No	No	No	No
HO751	State Library of Victoria, 304-328 Swanston Street and 179-181 LaTrobe Street, Melbourne	-	-	-	-	Yes Ref No H1497	Yes	No
HO1081	309-325 Swanston Street	Yes	No	No	No	No	No	No
HO752	Church of Christ, 327-333 Swanston Street & 178-190 Little Lonsdale Street, Melbourne	-	-	-	-	Yes	Yes	No
	·					Ref No H455		
HO482	Storey Hall, 344-346 Swanston Street, Melbourne	-	-	-	-	Yes Ref No H1498	Yes	No

PS map ref	Heritage place	External paint controls apply?	Internal alteration controls apply?	Tree controls apply?	Outbuildings or fences not exempt under Clause 43.01-4	Included on the Victorian Heritage Register under the Heritage Act 2017?	Prohibited uses permitted?	Aboriginal heritage place?
HO1082	401-403 Swanston Street	Yes	No	No	No	No	No	No
HO1083	407-409 Swanston Street	Yes	No	No	No	No	No	No
HO1084	411-423 Swanston Street	Yes	No	No	No	No	No	No
HO493	City Baths, 420-438 Swanston St, 39-41 Victoria St & 2-6 Franklin St, Melbourne	-	-	-	-	Yes Ref No H466	Yes	No
HO1085	427-433 Swanston Street	Yes	No	No	No	No	No	No
HO1249 Interim control Expiry date: 29 May 2020	Citipower, (former Melbourne City Council substation), 11-27 Tavistock Place, Melbourne Incorporated document:  Hoddle Grid Heritage Review: Heritage Inventory, September 2018  Statement of Significance:  Hoddle Grid Heritage Review: Statements of	No	No	No	No	No	No	No
HO790	Significance, September 2018  Princes Bridge over Yarra River, Swanston Street and St Kilda Road, Melbourne	-	-	-	-	Yes Ref No H1447 & part Ref No H1500 & part Ref No H2304 & part Ref No H2359	Yes	No
HO494	Royal Society of Victoria, 1-9 Victoria St & 2-8 LaTrobe St, Melbourne	-	-	-	-	Yes Ref No H373	Yes	No
HO495	Horticultural Hall, 31-33 Victoria St, Melbourne	-	-	-	-	Yes Ref No H520	Yes	No

PS map ref	Heritage place	External paint controls apply?	alteration	Tree controls apply?	Outbuildings or fences not exempt under Clause 43.01-4	Included on the Victorian Heritage Register under the Heritage Act 2017?	Prohibited uses permitted?	Aboriginal heritage place?
HO951	Royal Melbourne Regiment Drill Hall, 49-53 Victoria St, Melbourne	-	-	-	-	Yes Ref No H285	Yes	No
HO753	77-89 William Street & 460-462 Collins Street, Melbourne	Yes	No	No	No	No	No	No
HO1086	22-32 William Street	Yes	No	No	No	No	No	No
HO754	Queensland Building, 84-88 William Street, Melbourne	-	-	-	-	Yes Ref No H445	Yes	No
HO755	Scottish House, 90-96 William Street, Melbourne	-	-	-	-	Yes Ref No H606	Yes	No
HO756	The Australian Club, 98-110 William Street & 475-485 Little Collins Street, Melbourne	-	-	-	-	Yes Ref No H105	Yes	No
HO1180 Interim Controls	Former Dillingham Estates House, 114 – 128 William Street, Melbourne	Yes	No	No	No	No	No	No
Expiry Date:	Incorporated document:							
20/05/2020	Hoddle Grid Heritage Review: Heritage Inventory, September 2018							
	Statement of Significance:							
	Hoddle Grid Heritage Review: Statements of Significance, September 2018							
HO767	Former BHP House, 130-148 William Street & 503-523 Bourke Street, Melbourne		-	-	-	Yes Ref No H1699	Yes	No
HO757	Law Courts & Library of the Supreme Court, 210 William Street, Melbourne	-	-	-	-	Yes Ref No H1514 & Ref No H1477	Yes	No

PS map ref	Heritage place	External paint controls apply?	Internal alteration controls apply?	Tree controls apply?	Outbuildings or fences not exempt under Clause 43.01-4	Included on the Victorian Heritage Register under the Heritage Act 2017?	Prohibited uses permitted?	Aboriginal heritage place?
HO1087	259 William Street	Yes	No	No	No	No	No	No
HO1088	261 William Street	Yes	No	No	No	No	No	No
HO1231	Metropolitan Hotel	No	No	No	No	No	No	No
Interim Controls	263-267 William Street, Melbourne							
Expiry date: 29 May 2020								
HO758	Former Royal Mint, 280-318 William Street &	-	-	-	-	Yes	Yes	No
	391-429 LaTrobe Street & 388-426 Little Lonsdale Street, Melbourne					Ref No H770		
HO1161	Former Dominion Can Company Building	Yes	No	No	No	No	No	No
	386-412 William Street, Melbourne							
HO850	17-23 Wills Street, Melbourne	Yes	No	No	No	No	No	No
HO759	25-29 Wills Street, Melbourne	Yes	No	No	No	No	No	No



# Melbourne Planning Scheme

**Incorporated Document** 

Guildford and Hardware Laneways Heritage Study 2017: Heritage Inventory, November 2018 (Amended May September 2019)

#### Page 127 of 204

#### INTRODUCTION

All buildings contained in the Heritage Overlay of the Melbourne Planning Scheme are graded as 'significant', 'contributory' or 'non-contributory' (represented by a '-') within this document. This document also indicates whether they are located in a significant streetscape.

The property listings apply to various sites within the area bounded by La Trobe Street, Elizabeth Street, Little Collins Street and Queen Street Melbourne.

Within this area individual properties are listed alphabetically by street name and numerically with odd street numbers appearing first followed by even numbers.

In addition to this document, further information regarding each of these heritage buildings is recorded in the *Guildford and Hardware Laneways Heritage Study 2017: Statements of Significance, November 2018*(Amended September 2019) which is incorporated into the Melbourne Planning Scheme.

The performance standards applied by Council when considering relevant permit applications are dependent on the particular building grading and whether it is in a significant streetscape. These performance standards are set out in the "Heritage Places within the Capital City Zone" local policy at Clause 22.04 of the Melbourne Planning Scheme.

#### Page 128 of 204

### **BUILDING GRADINGS**

Street	Number	<b>Building Grading</b>	Significant Streetscape
Bourke Street	421	Significant	-
Bourke Street	388-390	Significant	-
Bourke Street	408	Contributory	-
Bourke Street	414-416	Significant	-
Elizabeth Street	195	Significant	-
Elizabeth Street	197-199	Contributory	-
Elizabeth Street	201-207	Contributory	-
Elizabeth Street	209-213	Contributory	-
Elizabeth Street	215	Significant	-
Elizabeth Street	217	Significant	-
Elizabeth Street	245-247	Contributory	-
Elizabeth Street	249-251	Significant	-
Elizabeth Street	253	Significant	-
Elizabeth Street	255	Significant	-
Elizabeth Street	257	Significant	-
Elizabeth Street	259	Significant	-
Elizabeth Street	261	Significant	-
Elizabeth Street	263	Contributory	-
Elizabeth Street	265-269	Significant	-
Elizabeth Street	273-281	Significant	-
Elizabeth Street	283-285	Contributory	-
Elizabeth Street	287-289	Significant	-
Elizabeth Street	291-293	Contributory	-
Elizabeth Street	295-297	Contributory	-
Elizabeth Street	299	Significant	-
Elizabeth Street	301	Contributory	-
Elizabeth Street	303-305	Significant	-
Elizabeth Street	307-311	Significant	-
Elizabeth Street	315-321	-	-
Elizabeth Street	323	Contributory	-
Elizabeth Street	325-327	Contributory	-
Elizabeth Street	329-335	Contributory	-
Elizabeth Street	337-339	-	-

## Page 129 of 204

Elizabeth Street	341-345	Contributory	-
Elizabeth Street	347	Contributory	-
Elizabeth Street	349	Contributory	-
Elizabeth Street	351-357	Significant	-
Goldie Place	4-8	Significant	-
Goldie Place	10-12	Contributory	-
Goldie Place	14-20	Contributory	-
Guildford Lane	5-13	Contributory	-
Guildford Lane	15-21	Contributory	-
Guildford Lane	23-25	-	-
Guildford Lane	27	-	-
Guildford Lane	29	Contributory	-
Guildford Lane	31	Contributory	-
Guildford Lane	33-35	Contributory	-
Guildford Lane	8-10	-	-
Guildford Lane	12-14	Contributory	-
Guildford Lane	16-18	Contributory	-
Guildford Lane	20-24	Contributory	-
Guildford Lane	26-28	Contributory	-
Guildford Lane	30	Contributory	-
Guildford Lane	32-34	Significant	-
Hardware Lane	13-15	Contributory	-
Hardware Lane	17-19	Significant	-
Hardware Lane	21-25	Contributory	-
Hardware Lane	27-31	Contributory	-
Hardware Lane	51-53	-	-
Hardware Lane	55-57	Significant	-
Hardware Lane	59-61	Contributory	-
Hardware Lane	63-77	Significant	-
Hardware Lane	54-58	Contributory	-
Hardware Lane	60-66	Significant	-
Hardware Lane	68-78	-	-
Hardware Street	106-112	Significant	-
Hardware Street	115-123	Contributory	-
La Trobe Street	337-339	Significant	-
Little Bourke Street	349-351	Contributory	-

#### Page 130 of 204

Little Bourke Street	353-359	Contributory	-
Little Bourke Street	361-363	Significant	-
Little Bourke Street	365-367	Significant	-
Little Bourke Street	369-371	Contributory	-
Little Bourke Street	377-379	Contributory	-
Little Bourke Street	383-385	-	-
Little Bourke Street	387	Significant	-
Little Bourke Street	393-397	Contributory	-
Little Bourke Street	401-405	Significant	-
Little Bourke Street	362-364	Significant	-
Little Bourke Street	370	Contributory	-
Little Bourke Street	372-378	Contributory	-
Little Bourke Street	380-384	Contributory	-
Little Bourke Street	386-392	Significant	-
Little Bourke Street	394-400	Contributory	-
Little Collins Street	358-360	Significant	-
Little Collins Street	362-364	Significant	-
Little Lonsdale Street	359	Significant	-
Little Lonsdale Street	361-365	Significant	-
Little Lonsdale Street	391	Contributory	-
Little Lonsdale Street	395-397	Contributory	-
Little Lonsdale Street	274-278	Contributory	-
Lonsdale Street	369-371	Significant	-
Lonsdale Street	377-381	Significant	-
Lonsdale Street	383-387	Contributory	-
Lonsdale Street	389-395	Contributory	-
Lonsdale Street	352-362	Significant	-
McKillop Street	15-19	Significant	-
McKillop Street	18-22	Significant	-
McLean Alley	24-26	-	-
McLean Alley	28	-	-
Niagara Lane	15-17	Contributory	-
Niagara Lane	19-21	Contributory	-
Niagara Lane	23-31	Significant	-
Queen Street	128-146	Significant	-
Rankins Lane	1-3	Contributory	-

#### Page 131 of 204

Rankins Lane	5-7	Contributory	-
Rankins Lane	9-15	Contributory	-
Rankins Lane	2-6	Contributory	-
Rankins Lane	8-14	Contributory	-
Somerset Place	13	Contributory	-
Somerset Place	17	Significant	-
Somerset Place	19	Contributory	-
Somerset Place	21-27	Contributory	-
Somerset Place	29-31	Contributory	-
Sutherland Street	15-21	Significant	-
Sutherland Street	25-31	Contributory	-
Warburton Lane	15-19	Contributory	-



# Melbourne Planning Scheme

# **Incorporated Document**

Guildford and Hardware Laneways Heritage Study 2017: Statements of Significance, November 2018 (Amended <a href="May-September">May-September</a> 2019)

This document is an incorporated document in the Melbourne Planning Scheme pursuant to Section 6(2)(j) of the Planning and Environment Act 1987

#### Contents

ELIZABETH STREET WEST PRECINCT	3
GUILDFORD & HARDWARE LANEWAYS PRECINCT	12
388-90 BOURKE STREET, MELBOURNE	24
414-16 BOURKE STREET, MELBOURNE	26
421 BOURKE STREET, MELBOURNE	28
245-69 ELIZABETH STREET, MELBOURNE	30
287-9 ELIZABETH STREET, MELBOURNE	
307-11 ELIZABETH STREET, MELBOURNE	35
32-34 GUILDFORD LANE, MELBOURNE	37
17-19 HARDWARE LANE, MELBOURNE	39
55-7 HARDWARE LANE, MELBOURNE	41
63-77 HARDWARE LANE, MELBOURNE	43
337-9 LA TROBE STREET, MELBOURNE	45
386-92 LITTLE BOURKE STREET, MELBOURNE	47
387 LITTLE BOURKE STREET, MELBOURNE	49
401-5 LITTLE BOURKE STREET, MELBOURNE	51
358-60 LITTLE COLLINS STREET, MELBOURNE	53
362-64 LITTLE COLLINS STREET, MELBOURNE	55
359 LITTLE LONSDALE STREET, MELBOURNE	57
369-71 LONSDALE STREET (REAR), MELBOURNE	59
377-81 LONSDALE STREET, MELBOURNE	61
15, 17 & 19 MCKILLOP STREET, MELBOURNE	63
18-22 MCKILLOP STREET, MELBOURNE	65
128-146 QUEEN STREET, MELBOURNE	67
17 SOMERSET PLACE, MELBOURNE	69
15 SUTHERLAND STREET, MELBOURNE	71

## **Elizabeth Street West Precinct (HO1204)**



#### Statement of Significance

#### What is Significant?

The Elizabeth Street West Precinct is located in the Melbourne Central Business District, concentrated on the west side of Elizabeth Street between La Trobe Street in the north and Bourke Street in the south. The precinct is not fully contiguous, comprising two separate sections of Elizabeth Street, with the separate southern section below Little Bourke Street. It also extends to the west to include the laneways, and properties abutting the laneways, of Zevenboom Lane, Heape Court and Somerset Place. While the northern and southern sections of the precinct are independently legible, they come together as two parts of a larger whole, being the broader retail and commercial precinct, complemented by the historically related laneways. Significant and contributory buildings in the precinct were constructed from the early 1850s through to the interwar period. This date range reflects the historical development and evolution of Elizabeth Street generally, and that of the sections of street included in the precinct particularly. The significant and contributory buildings also vary in their form, scale and footprint, which again reflects their dates of construction and original and historical uses.

#### How is it Significant?

The Elizabeth Street West Precinct is of local historical and aesthetic/architectural significance.

#### Why is it Significant?

The Elizabeth Street West Precinct is of historical significance. Elizabeth Street was an early north-south thoroughfare of the Hoddle Grid, built on the general alignment of the former Townend Creek. It was also historically at the low-lying centre of the Grid, marking the division between the east and west halves of the city. Elizabeth Street was the main north route out of the city, and the start of the road to Sydney and the goldfields, the Bendigo diggings in particular. The onset of the gold rush was in fact the catalyst for the rise of the street, at least in a commercial sense. It is now a physically evolved street, including within the precinct. Valued development ranges from the mid-nineteenth century, when smaller scale shops and businesses were established to service the north-bound traffic out of the city, and residents living in the western part of the CBD; through to the later nineteenth century and interwar period, when larger showrooms and grander commercial buildings were constructed. The later development variously accommodated motor bicycle and motor related businesses, garment and other manufacturers, and banks. For its first half century, Elizabeth Street was poorly managed in civic terms, and the subject of public derision and ridicule due to its poor drainage and frequent flooding. The poor drainage remained until the 1880s, when an underground brick drain was finally constructed, extending from Therry Street in the north to the Yarra River in the south. The laneways running parallel to Elizabeth Street are also of historical significance. While they provide evidence of a typical Melbourne laneway's role in servicing the rears of properties to the main street, they also retain evidence of their own nineteenth and early twentieth century development, including former factories and warehouses which were independent of Elizabeth Street and not of a retail nature. (Criterion A)

The Elizabeth Street West Precinct is of aesthetic/architectural significance. It includes a range of two and three storey Victorian, Edwardian and interwar commercial and retail buildings, anchored by some key corner buildings of individual significance, often designed by well-regarded architects. While many of the contributory buildings are typical rather than exceptional in terms of form and detailing, they nevertheless provide evidence of the physical evolution and function of the precinct, including the earlier buildings as evidenced in the fine grained terrace rows. Shopfronts have generally been replaced, but upper levels and parapets are largely intact to their early states. Boxed awnings extend over footpaths. Brick, rendered masonry and concrete are common materials. Moving away from Elizabeth

Street, the associated Zevenboom Lane, Heape Court and Somerset Place are also of aesthetic/architectural significance. These retain historic buildings which address the lanes, as well as those which contribute to the heritage character through their side or rear elevations. Valued development to the laneways ranges from the mid-nineteenth century through to the interwar period, and is evident in a rich and diverse collection of factories, warehouses and workshops. Face red brick is the dominant material in the lanes, complemented by bluestone, rendered masonry and concrete. Heape Court in particular is distinguished by its Victorian buildings and early fabric, and retains original bluestone kerbs, channels and flagstones. (Criterion E)

The Elizabeth Street West Precinct is additionally significant for retaining evidence of the typical retail and commercial buildings which were established in many commercial streets of inner Melbourne from the mid-nineteenth century. It has the principal characteristics of such development, and early retail strips, as seen in the fine grained terrace rows with shops at ground floor level, and office or residential spaces above. The upper levels are typically more intact than the ground floor shopfronts. Larger buildings, including banks and showrooms, also commonly anchor the street corners. (Criterion D)

#### **Key characteristics**

The following are the key characteristics of the precinct, which support the assessed significance:

- Density of development to both Elizabeth Street and the related laneways, including the fine grain of development with boundary to boundary construction, and no setbacks.
- Building heights to Elizabeth Street in the two-three storey range, with larger buildings such as the former Union Bank, Mitchell House and Wardrop's Building being notable exceptions.
- Variety of building forms and footprints, including some buildings of narrow proportions to the both Elizabeth Street and the laneways.
- Diverse architectural expression of buildings in Elizabeth Street in particular, denoting development from the mid-nineteenth century when the street accommodated small scale businesses which serviced residents in the western part of the city and north-bound traffic through to the late nineteenth century and interwar period when larger showrooms and banks were established.
- On Elizabeth Street, some buildings of individual significance are constructed to the street corners, with addresses to both street frontages.
- The distinctive character of each of the three laneways: Heape Court with a number
  of Victorian buildings, and original bluestone kerbs, channels and flagstones;
  Zevenboom Lane with its narrow dimensions and largely interwar character; and
  Somerset Place with its wider dimensions and more activated contemporary
  streetscape.
- Contributory building materials to Elizabeth Street include brick, rendered masonry and concrete; while to the laneways it is face red brick (most elevations are not overpainted), rendered masonry and concrete, and some bluestone.
- Contributory components of buildings to Elizabeth Street include intact upper levels, with detailed facades, punched window openings, and diverse parapet forms. Roof forms are typically not visible, but some original chimneys remain and can be seen from the street.
- Contributory components of buildings to the laneways include original side and rear elevations, as well as property frontages and facades; simple brick elevations denote the back-of-house activities of the Elizabeth Street premises.
- Other contributory components of the laneway buildings include some original window and door openings and timber joinery; fenestration expressed as punched openings in masonry walls rather than large expanses of glazing, with steel windows

being more typical of the interwar buildings; chamfered corners; and hoists and crane beams which provided access to upper levels of warehouses.

• There is a general absence of vehicle parking arrangements.



#### **Elizabeth Street West Precinct Property Schedule**

Address	Current name	Grading	Description	Comment*
195 Elizabeth Street	Freechoice Tobacconist	Significant	Two storey Victorian shop, 1853	Also significant to Somerset Place.
197-199 Elizabeth Street (16 Somerset Place)	Molony's Apartments	Contributory	Five storey garment manufactory, 1914	Formerly Wardrop's Tailors.
201-207 Elizabeth Street (20 Somerset Place)		Contributory	Three storey Victorian offices	Also contributory to Somerset Place; relates to bluestone elements only.
209-213 Elizabeth Street	Melbourne Tattoo Company	Contributory	Three storey interwar retail premises	Also contributory to Somerset Place.
215 Elizabeth Street (34 Somerset Place)	Pen City	Significant	Two storey Victorian retail premises	Also contributory to Somerset Place.
217 Elizabeth Street	Show & Tell Creative	Significant	Two storey Victorian retail premises	Also contributory to Somerset Place.
245-247 Elizabeth Street	Cuisine World	Contributory	Three-storey Victorian building in terrace row; façade has been altered	
249-251 Elizabeth Street	Outre Gallery	Significant	Three-storey Victorian building in terrace row	
253 Elizabeth Street	Gretel and Gretel	Significant	Three-storey Victorian building in terrace row	
255 Elizabeth Street	Great Earth Super Discount Health Shop	Significant	Three-storey Victorian building in terrace row	

Address	Current name	Grading	Description	Comment*
257 Elizabeth Street	24Seven Convenience	Significant	Three-storey Victorian building in terrace row	
259 Elizabeth Street	JB Hi-Fi Mobile Phones	Significant	Three-storey Victorian building in terrace row with ornamental gable end	
261 Elizabeth Street		Significant	Three storey Edwardian retail building	
263-269 Elizabeth Street	Michaels Camera Video and Digital	Significant	There are two buildings at this address:  Three storey Edwardian retail building, originally of two storeys (263); and three storey Edwardian retail building with corner tower, of 1915 (265-269)	The building at 263 Elizabeth Street is contributory.
273-281 Elizabeth Street (refer 352-362 Lonsdale Street below)	Discount Notebooks, Metro PC	(refer 352-362 Lonsdale Street)	(refer 352-362 Lonsdale Street)	
283-285 Elizabeth Street	Aussie Disposals	Contributory	Two storey Victorian shop, altered	
287-289 Elizabeth Street	JB Hi-Fi	Significant	Two storey Victorian shop, very ornate; to the rear is an interwar addition/workshop	Also contributory to Heape Court.
291-293 Elizabeth Street	Oriental Spoon	Contributory	Two storey Edwardian shop	Also contributory to Heape Court.


Address	Current name	Grading	Description	Comment*
295-297 Elizabeth Street	Mitchells Adventures	Contributory	Two storey c. 1920s shop	Also contributory to Heape Court.
299 Elizabeth Street	Modak Motorcycles	Significant	Three storey Victorian shop	Also contributory to Heape Court.
301 Elizabeth Street	G2 Korean BBQ	Contributory	Two storey c. 1970s principal elevation, with an early brick two-storey wall to the rear	The 1970s component to Elizabeth Street is non-contributory; with the rear contributory to Heape Court.
303-305 Elizabeth Street	Old Town White Coffee	Significant	Two storey Edwardian shop to Elizabeth Street, with earlier bluestone component to rear	The significant component is to the rear to Heape Court, with a contributory component to Elizabeth Street.
307-311 Elizabeth Street		Significant	Two storey interwar retail premises, 1926	Also contributory to Heape Court.
315-321 Elizabeth Street	The Meeting Place	Non-contributory	Three storey pub/entertainments venue (incorporating former interwar factory) remodelled c.1980s	
323 Elizabeth Street	Mars Leathers	Contributory	Two storey Victorian shop	Also contributory to Zevenboom Lane.
325-327 Elizabeth Street	Melbourne Convenience Store	Contributory	Two storey Victorian shop	Also contributory to Zevenboom Lane.
329-335 Elizabeth Street	Ithaca House	Contributory	Three storey c.1960s commercial building, with three/four-storey interwar building to rear	The 1960s component to Elizabeth Street is non-contributory; with the rear contributory to Zevenboom Lane.

Address	Current name	Grading	Description	Comment*
337-339 Elizabeth Street	Peter Stevens Motorcycles	Non- contributory	Two storey altered interwar	
341-345 Elizabeth Street	Peter Stevens Motorcycles	Contributory	Three storey interwar shop with unusual neoclassical design	
347 Elizabeth Street	City KTM	Contributory	Three storey interwar shop	
349 Elizabeth Street		Contributory	Two storey Edwardian shop	
351-357 Elizabeth Street	Resource Architecture	Significant	Five storey banking chambers, 1926	
349-351 Little Bourke Street		Contributory	Two storey interwar shop	Also contributory to Somerset Place
274-278 Little Lonsdale Street	Phillips Shirts	Contributory	Three storey interwar factory	Also contributory to Zevenboom Lane
359 Little Lonsdale Street	H D Development	Significant	Two storey interwar commercial and factory building with Victorian warehouse at rear	The significant component is the Victorian warehouse to the rear; with contributory component to Little Lonsdale Street and Heape Court.
361-365 Little Lonsdale Street	1000 Pound Bend	Significant	Early Victorian store to rear of two storey building to Little Lonsdale Street.	The property as it addresses Little Lonsdale Street is located outside the proposed precinct. Only the rear (VHR-listed) part of the property addressing Heape Court is included in the precinct, and it is significant.

Address	Current name	Grading	Description	Comment*
352-362 Lonsdale Street (also 273, 277 and 279-381 Elizabeth Street)	Mitchell House	Significant	Six storey interwar Moderne offices to the corner, with a four storey connected western component across Mitchell Lane, which is a Victorian warehouse with mid-twentieth century alterations	Corner building is included in the VHR, and is significant. The component west of Mitchell Lane is not in the VHR, and is contributory.
13 Somerset Place	Gallery One Three	Contributory	Four storey c.1920s warehouse	
17 Somerset Place		Significant	Three storey Edwardian warehouse	
19 Somerset Place		Contributory	Two storey mid-twentieth century	
21-27 Somerset Place	The Foundation for Young Australians	Contributory	Three storey interwar former warehouse	
29-31 Somerset Place		Contributory	Three storey Victorian former warehouse	

<sup>\*</sup>This column indicates where the rear or side of a building contributes to the historic character and significance of a laneway. In some cases, the front of a property has been modified or replaced, and has lost its heritage value, but the historic rear or side component to the laneway is retained. Unless otherwise stated in this column, the front or principal component of the subject property has heritage value.

# **Guildford & Hardware Laneways Precinct (HO1205)**



#### Statement of Significance

#### What is Significant?

The Guildford and Hardware Laneways Precinct is located in the Melbourne Central Business District. The precinct occupies parts of four city blocks bounded by La Trobe Street to the north, Bourke Street to the south, Queen Street to the west and Elizabeth Street to the east. The precinct has a comparatively high proportion of buildings of heritage value, and significant and contributory buildings in the precinct date from the 1850s through to the interwar period. While precinct development is diverse, many of the graded buildings are former factories and warehouses, with some more modest workshops, of the late nineteenth and early twentieth centuries. The precinct boundary is not contiguous, and in some cases the laneways stop at little streets or main streets and thoroughfares, before recommencing on the other side. The side and rear elevations of buildings of significant and contributory heritage value, can also be important precinct contributors. Where there is historic development to both sides of a laneway or street, including the fronts, sides or rears of properties, the precinct boundary generally incorporates the subject laneway or street. Laneways also provide a setting to the properties, again including property sides or rears. Lanes within the precinct also retain, to a greater or lesser degree, original bluestone kerbs, channels and flagstones.

#### How is it Significant?

The Guildford and Hardware Laneways Precinct is of historical, social and aesthetic/architectural significance to the City of Melbourne.

#### Why is it Significant?

The Guildford and Hardware Laneways Precinct is of historical significance. The laneway network within the precinct provides evidence of the evolution and growth of the central city within the structure of the large city blocks and rigid geometry of the 1837 Hoddle Grid. While the grid plan included main streets, and east-west running little streets, the lanes proliferated off this framework, generally in a north-south direction, as the city evolved and developed. The precinct and its laneways and little streets also demonstrate changing historical land uses, and retain building types which reflect these uses and evolving patterns of occupation and development in central Melbourne. The number and extent of lanes in the precinct is reflective of their significant growth in the CBD from the mid-nineteenth to the mid-twentieth century, with 235 named lanes in the broader city by 1935. The precinct's lanes historically serviced the rears of properties fronting other streets, and acted as thoroughfares through large city blocks. Their typical north-south alignment is reflective of the boundaries of the late 1830s and 1840s large Crown allotments. With increasing subdivision, density and changing land use patterns, many early lanes also evolved into distinct streets with their own character and property frontages. The changing names of some lanes attests to their evolving histories and land uses. Throughout much of the second half of the nineteenth century, small scale residential development and commercial activity was the overriding precinct land use. The former included modest cottages and dwellings, sometimes of sub-standard construction; while the latter included Melbourne's famous horse bazaars, numerous hotels and small scale workshops. From the late nineteenth century and into the early twentieth century, many earlier small buildings were demolished and replaced by larger factories and warehouses. The precinct's location, away from the main commercial areas to the south and east, also enabled this next phase of development, due to the relatively cheaper land values. Diverse businesses occupied the buildings, and included printers, publishers and stationers, bulk stores, manufacturing businesses, and light industry. Many of these buildings remain in the precinct. In the later twentieth century, a new wave of residents and businesses were attracted back to the precinct, as part of the City of Melbourne's revitalisation of the central city laneways. (Criterion A)

The Guildford and Hardware Laneways Precinct is of social significance. This largely derives from the popularity of the revitalised and vibrant laneways of the precinct, with residents and visitors attracted by the activated laneway streetscapes, street art, and numerous bars, cafes, night clubs, galleries and boutique retail outlets. The laneways are also valued by the community as unique public spaces within the CBD. (Criterion G)

The Guildford and Hardware Laneways Precinct is of aesthetic/architectural significance. The laneways in particular form distinctive streetscapes within the central city, their significant heritage character enhanced by the diverse collection of historic buildings, including former factories and warehouses, with some workshops, and their rich materiality. Face red brick is the dominant material, complemented by bluestone, rendered masonry and concrete. The heritage character also derives from the narrow footprint and dimensions of the lanes, given emphasis by the bordering buildings with tall and/or long facades and walls, with no setbacks. Some warehouses have elevated ground floors, and visible subbasements, which while being illustrative of original loading arrangements, also contribute to the distinctive aesthetic of some lanes. Lanes within the precinct retain to a greater or lesser degree original bluestone kerbs, channels and flagstones, which also contribute to the materiality and heritage character of the precinct. (Criterion E) The precinct is additionally important for demonstrating the principal characteristics of the laneway network of the broader city. The alignment and layout of the precinct's lanes reflects their origin within the formal Hoddle Grid, their proliferation within the original large city blocks, and their historic servicing and right-of-way roles. Importantly, the laneways of the precinct also largely retain their original arrangement, as evident in nineteenth century sources. (Criterion D)

#### **Key characteristics**

The following are the key characteristics of the precinct, which support the assessed significance:

- Laneways predominantly follow a north-south alignment, reflective of the boundaries
  of the large Hoddle Grid (Crown land) allotments of the late 1830s and 1840s.
- Density of laneways is reflective of their proliferation within the large city blocks from the mid-nineteenth century, following increased subdivision and changing land use patterns.
- Laneways include those which are distinct streets with property frontages; and those which have formed to the sides or rears of properties.
- Narrow proportions, emphasised by walls of buildings, provide a unique character to the laneways as public spaces.
- Contributory components of buildings to the precinct include side and rear elevations, as well as property frontages and facades.
- Contributory building materials include face red brick, bluestone, rendered masonry and concrete. Of note is the limited overpainting of original external walls.
- Windows and doors expressed as punched openings in masonry walls rather than large expanses of glazing.
- Original window and (to a lesser degree) door joinery, including nineteenth century timber elements, and more commonly steel windows from the interwar period.
- Buildings are typically constructed from boundary to boundary, with no setbacks.
- Heights of buildings vary but are generally within the one to four storey range, with some exceeding this.
- Other notable built form characteristics include elevated ground floors and visible basements; high parapets and very little visibility of roof forms; original signage and building names; chamfered corners; hoists and crane beams to warehouses, providing access to upper levels; and timber and concrete buffers.
- There is a general absence of vehicle parking arrangements.
- Contributory laneway materials include bluestone kerbs, channels and flagstones.



# **Guildford and Hardware Laneways Precinct Property Schedule**

# Block 1

Address	Name	Grading	Description	Comment*
8-10 Guildford Lane		Non-contributory	Three storey c.1980s apartments	
12-14 Guildford Lane		Contributory	Single storey interwar factory	
16-18 Guildford Lane		Contributory	Three storey interwar factory	Also contributory to Flanigan Lane.
20-24 Guildford Lane		Contributory	Four storey interwar factory	Also contributory to Flanigan Lane.
26-28 Guildford Lane		Contributory	Two single storey interwar workshops	Also contributory to Flanigan Lane.
30 Guildford Lane		Contributory	Two storey interwar warehouse	Also contributory to Flanigan Lane.
32-34 Guildford Lane		Significant	Single storey Edwardian bluestone workshop with interwar brick addition above	Also contributory to Flanigan Lane.
5-13 Guildford Lane		Contributory	There are four building components at this address. From east to west: two storey c. 1970s dwelling; two storey interwar factory; single storey interwar workshop; and single storey interwar workshop	The front of the c. 1970s dwelling is non-contributory.  All the buildings are also contributory to McLean Alley, excluding the 1970s dwelling.
15-21 Guildford Lane		Contributory	Three storey interwar factory	Also contributory to McLean Alley.
23-25 Guildford Lane		Non-contributory	Part three storey c. 1980s apartments	

Address	Name	Grading	Description	Comment*
27 Guildford Lane		Non-contributory	Part three storey c. 1980s apartments	
29 Guildford Lane		Contributory	Three storey interwar warehouse	Also contributory to McLean Alley.
31 Guildford Lane		Contributory	Three storey interwar warehouse	Also contributory to McLean Alley.
33-35 Guildford Lane	Regency House	Contributory	Three storey interwar factory	Also contributory to McLean Alley.
24-26 McLean Alley		Non-contributory	Part three storey c. 1980s apartments	
28 McLean Alley		Non-contributory	Part three storey c. 1980s apartments	
15-21 Sutherland Street	Probuild Constructions (Aust)	Significant	Bluestone former Bucks Head Hotel stables, 1853	This building is assessed as being of State significance.  Corner building with significant elevations to three building frontages.
25-31 Sutherland Street		Contributory	Two/three storey warehouses, c.1900	Corner building with contributory elevations to three frontages.

# Block 2

Address	Name	Grading	Description	Comment*
106-112 Hardware Street		Significant	Pair of four storey Victorian warehouses	
115-123 Hardware Street	Bianca Apartments	Contributory	Three storey Edwardian warehouse	Also contributory side elevation.
391 Little Lonsdale Street	CJ Lunchbar	Contributory	Two storey interwar factory	Also contributory to Hardware Street.
395-397 Little Lonsdale Street		Contributory	Three storey brick building with tilework to facade	Also contributory to rear lane (accessed off Hardware Street).

Block 3

Address	Name	Grading	Description	Comment*
4-6 and 8 Goldie Place	Breathe Yoga & Pilates	Significant	Pair of two storey Victorian warehouses	Note: the current Heritage Overlay map for HO1044 covers the address of 4-6 Goldie Place (one building). 8 Goldie Place is the other building in the pair, and should be included in the mapping for HO1044.  Also significant elevation to side lane (accessed off Goldie Place).
10-12 Goldie Place	Rare Steakhouse	Contributory	Two storey 1930s factory	
14-20 Goldie Place	Word Warehouse	Contributory (both buildings)	No. 14: two storey interwar factory  No 18-20: Two storey Edwardian factory	
54-58 Hardware Lane		Contributory	Three storey 1939-40 commercial building, with alterations	
60-66 Hardware Lane		Significant	Three two storey Victorian warehouses	
68-78 Hardware Lane		Non-contributory	Two storey c.1980s building	
51-53 Hardware Lane		Non-contributory	Three storey offices constructed 1974	
55-57 Hardware Lane		Significant	Three storey Victorian factory	

Address	Name	Grading	Description	Comment*
59-61 Hardware Lane		Contributory	Three storey Victorian factory with alterations	
63-77 Hardware Lane		Significant	Row of four storey Victorian warehouses	Note: there are four buildings in the row. The current Schedule to the Heritage Overlay lists the address as 63-67, which is incorrect; and the current HO667 mapping only applies to 63-67. It should be amended to cover all four building components.
362-364 Little Bourke Street (also 4 Warburton Alley)		Significant	Four storey Victorian offices, interwar addition to rear with c. 2000 alterations	Also significant to Warburton Alley, associated with Victorian building, and not the interwar rear addition.
370 Little Bourke Street		Contributory	Five storey interwar offices, with earlier components at rear	Also contributory to Warburton Alley.
372-378 Little Bourke Street Interim Control only for this property. Expiry Date: 30 June 2020		Contributory	Six storey interwar former factory/warehouse/office and shops to factory to Little Bourke Street.	
380-384 Little Bourke Street (46 Hardware Lane)		Contributory	Two storey Victorian hotel, 1869, with alterations	Includes single storey north wing which is not contributory.  Also contributory to Hardware Lane.
386-392 Little Bourke Street (43-49 Hardware Lane)	Hardware House	Significant	Six storey interwar offices	Also significant to Hardware Lane.

Address	Name	Grading	Description	Comment*
394-400 Little Bourke Street		Contributory	Two building components, including three storey Victorian warehouse (398-400 and c. 1925 three-storey warehouse/factory (394-396)	
377-381 Lonsdale Street (30 Niagara Lane)		Significant	Four storey Victorian commercial building	Note: the current mapping of HO716 is incorrect, with the HO map covering the non-contributory building to the east. The mapping should be amended to cover this building at the corner of Niagara Lane.  Significant to Niagara Lane; and also contributory to Warburton Alley.
383-387 Lonsdale Street		Contributory	Three storey interwar hotel	
389-395 Lonsdale Street		Contributory	Four storey interwar offices	The principal facade is not contributory, but the side to Hardware Lane is contributory, as is the rear to the lane off Hardware Lane.
15-17 Niagara Lane		Contributory	Four storey interwar factory	
19-21 Niagara Lane		Contributory	Three storey interwar factory	
23-31 Niagara Lane		Significant	Row of four two storey Victorian warehouses	Also significant to laneway off Niagara Lane.

Block 4

Address	Name	Grading	Description	Comment*
408 Bourke Street (9 Hardware Lane)		Contributory	Two storey post-war retail premises with three storey interwar office wing to rear/north side	Previous D grading applies to the whole of the building, including the post-war building component to the corner of Bourke Street, and the interwar three storey office wing to its north to Hardware Lane.  The building to corner of Bourke Street is non-contributory; three storey interwar office wing to north on Hardware Lane is contributory.
13-15 Hardware Lane	Roll'd	Contributory	Four storey interwar offices	
17-19 Hardware Lane	Cyclone House	Significant	Three storey interwar offices	
21-25 Hardware Lane	Campari House	Contributory	Three storey interwar offices	
27-31 Hardware Lane		Contributory	Three storey interwar offices	
353-359 Little Bourke Street		Contributory	Three storey Victorian factory/retail premises	Also contributory to Rankins Lane.
361-363 Little Bourke Street		Significant	Three storey interwar factory/commercial building	Also significant to Rankins Lane.
365-367 Little Bourke Street		Significant	Three storey Victorian warehouse and commercial building	Also significant to Warburton Lane.
369-371 Little Bourke Street	Grill'd Healthy Burgers	Contributory	Two storey interwar retail premises	Also contributory to Warburton Lane.

Address	Name	Grading	Description	Comment*
377-379 Little Bourke Street	O'Donahue's Building	Contributory	Three storey c.1922 shops and factory	
383-385 Little Bourke street		Non-contributory	Two storey brick c. 1940 shop and warehouse	
387 Little Bourke Street	Farrant's Building	Significant	Three storey interwar retail/manufacturing building	Also significant to Hardware Lane.
393-397 Little Bourke Street	Kirks Building	Contributory	Three storey interwar offices, substantially altered c. 1980s	Also contributory to Hardware Lane.
401-405 Little Bourke Street	Day & Sons warehouse	Significant	Four/five storey 1911-1936 red brick warehouse	
1-3 Rankins Lane		Contributory	Two storey Victorian factory	
5-7 Rankins Lane		Contributory	Three storey interwar factory	
9-15 Rankins Lane		Contributory	Three storey interwar factory	
2-6 Rankins Lane		Contributory	Four storey interwar warehouse	
8-14 Rankins Lane		Contributory	Three storey interwar warehouse	
15-19 Warburton Lane		Contributory	Two storey interwar factory	

\*This column indicates where the rear or side of a building contributes to the historic character and significance of a laneway. In some cases, the front of a property has been modified or replaced, and has lost its heritage value, but the historic rear or side component to the laneway is retained. Unless otherwise stated in this column, the front or principal component of the subject property has heritage value.

# Former Pellegrini & Co premises (HO1206) 388-390 Bourke Street, MELBOURNE

**Grading:** Significant

Place type: Commercial building

**Date(s):** 1929-30

Survey Date: April 2016

Intactness: Good



## **Statement of Significance**

#### What is Significant?

The building at 388-390 Bourke Street, Melbourne was constructed in reinforced concrete, apparently in two stages from May to November 1929. The initial owner was Pellegrini & Co, a company involved in the publishing and selling of Catholic literature and associated material. The architect was AA Fritsch. It is an eight storey building in the Commercial Palazzo style, with a high level of external intactness. It also displays key elements of the style including a vertical tripartite arrangement of base, shaft and capital, complemented by finely worked detailing.

#### **How is it Significant?**

The building at 388-390 Bourke Street, Melbourne is of aesthetic/architectural significance to the City of Melbourne.

#### Why is it Significant?

The building at 388-390 Bourke Street, Melbourne is of local aesthetic/architectural significance. It is a highly externally intact eight storey building which has been capably rendered in the Commercial Palazzo style. The key elements of the style are all on display, including a vertical tripartite arrangement of base, shaft and capital as evidenced in the massive ground floor base, with pilasters rising through the upper sections of the building to a stylised triangular parapet above a massive cornice. The design is invigorated by the incorporation of balconies at the third and sixth levels, and a free approach to classicized detailing. The architectural character of the building draws strength from the interplay of these elements above street level. The subject building is also an example of a taller commercial building constructed on a modest site in Melbourne in the interwar period. The group are typified by tall proportions deriving from their narrow sites, and reflect the increasing value of upper storeys brought about by the increased availability of elevators. (Criterion E)

# 414-416 Bourke Street, MELBOURNE (HO1207)

**Grading:** Significant

Place type: Commercial building

**Date(s):** 1928

Survey Date: April 2016

Intactness: Good





#### Statement of Significance

#### What is Significant?

The building at 414-416 Bourke Street, Melbourne was constructed in 1927-8, as a six-storey reinforced concrete building, with an additional two levels added in 1937-39. The building's occupants have varied over time, and have included hardware merchants, tailors and electrical goods manufacturers. It is a tall and narrow building in the interwar Palazzo style, where the heavy shopfront forms a base to five, largely unornamented levels above. The 'capital' takes the form of two ornate crowning levels with a deep, bracketed cornice below a simple stylised pediment. Windows are largely free of detailing with balconies to the street providing interest, with the upper and lower balconies deriving from different building programmes. The ground floor is also largely intact to its original state, and retains separate entries to the ground and upper levels, and original joinery.

### How is it Significant?

The building at 414-416 Bourke Street, Melbourne is of aesthetic/architectural significance to the City of Melbourne.

### Why is it Significant?

The building at 414-416 Bourke Street, Melbourne is of local aesthetic/architectural significance. Despite its construction in two phases almost 15 years apart, the building is a remarkably coherent example of an Interwar Palazzo building. It is distinguished by the ground floor shopfront which forms a base to the five, largely unornamented levels above. The top two more ornate crowning levels, with a deep bracketed cornice below a simple stylised pediment, form the 'capital'. The façade's understated references to classical architecture reflect the then contemporary trend towards stripped classical and other, more Modern, forms of expression. The building is also noteworthy for the intactness of the ground floor façade, with separate entrances and a large display window, the whole being handsomely resolved in an understated classicised manner with pilasters rising to an entablature at first floor level. (Criterion E) It is additionally significant as an example of a taller commercial building constructed on a modest site in Melbourne in the interwar period. These buildings are typified by tall proportions deriving from their narrow sites, and are characteristic of the period prior to the consolidation of modest sites to form more generous development parcels, on which larger multi-storey buildings were later constructed. (Criterion D)

# Former Kaye, Butchart & Co offices (HO546) 421 Bourke Street, MELBOURNE

**Grading:** Significant

Place type: Commercial building

Date(s): c.1863, 1919-1920 Survey Date: April 2016

Intactness: Good





## Statement of Significance

#### What is Significant?

The subject building at 421 Bourke Street was constructed as a two-storey building in c.1863, with the third level added in 1919-20. The first owners were Kaye, Butchart & Co., stock and station agents, and since 1975 Kozminski jewellers have occupied the building. It is a three-storey rendered masonry building, on a long rectilinear plan. The Bourke Street façade has a classical form and order, with the floor levels emphasised by bracketed cornicing and each level exhibiting different but complimentary detailing. The long west elevation addresses McKillop Street and, although more simply detailed than the façade to Bourke Street, has window openings to all levels including original fenestration above the ground floor. The façade has been overpainted, but is broadly sympathetic to the early character of the building.

#### How is it Significant?

No 421 Bourke Street, Melbourne, is of historical and aesthetic/architectural significance to the City of Melbourne.

#### Why is it Significant?

The subject building is of local historical significance. It was constructed in c.1863 for Kaye, Butchart & Co., one of Melbourne's earliest stock and station agents. Described as a house and offices, the combination of residence and commercial use in a single building was common in the city in this early period. The classical form and detailing of the building was reflective of the success of the early stock agents, and of the stature of the first owners, one of whom, William Kaye, was a member of the Legislative Council. Horse breeder George Petty was another early owner, and his association with the property demonstrates the importance of historical localised activity in this area of the central city, which was the focus of Melbourne's horse bazaars and horse trading. The historical significance also derives from an association with renowned jewellery retailers, Kozminski, who moved into the premises in 1975 and continue to operate from the property today. [Criterion A] The subject building is also of local aesthetic/architectural significance. It is substantially externally intact to its 1919-20 form, and is an elegantly proportioned and well resolved commercial building in the Classical Revival mode. It is notable for its use of superposed orders in which different systems of classical ornament (known as orders) are used at each floor level. While not on a grand scale, the expression to Bourke Street including the imposing ground floor entrance, combined with the building's depth to McKillop Street, imbue the building with Other significant details and elements include the high plinth, some prominence. symmetrically arranged ground floor façade, arched fenestration to all levels, and heavy horizontal cornicing to each floor. [Criterion E]

# **Shops and residences (HO618)**

# 245-269 Elizabeth Street, MELBOURNE

**Grading:** Contributory (245-7 & 263) & Significant (249-61 & 265-269)

Place type: Shops and residences

Date(s): 245-59 - 1897

261 -1898 263, 1913 269, 1915

Survey Date: April 2016

Intactness: Good





#### Statement of Significance

#### What is Significant?

The buildings at 245-269 Elizabeth Street, Melbourne, comprise a collection of shop and retail premises dating from 1897 to 1915. The buildings, save for 245-7 and 263 Elizabeth Street are generally externally intact, albeit with changes to the ground floor facades and shopfronts, and some over-painting. The terrace row at 245-259 Elizabeth Street, was constructed in 1897 and includes six highly ornamented three-storey masonry buildings in the English Queen Anne or Elizabethan revival manner. The building at 261 Elizabeth Street dates from 1898, is also highly ornate and in the English Queen Anne or Elizabethan manner, distinguished by a high Elizabethan gable. No 263 Elizabeth Street dates from 1913, and was originally two storeys, with a later generally sympathetic extra level added. It is a simply detailed rendered masonry building. Michael's Building at 269 Elizabeth Street, is a 1915 three-storey corner building of stuccoed reinforced concrete. It has an oriel bay to the corner and multiple window bays to the adjoining facades. Overall, the buildings present with a generally consistent three-storey scale to Elizabeth Street.

#### How is it Significant?

The buildings at 245-269 Elizabeth Street, Melbourne, are of historical and aesthetic/architectural significance to the City of Melbourne.

### Why is it Significant?

The buildings at 245-269 Elizabeth Street, Melbourne, as a group are of local historical significance. Dating from 1897 to 1915, the group demonstrates the historical evolution of shop and retail premises in this area of Elizabeth Street, in the late nineteenth through to the early twentieth centuries. Prior to that, from the early 1850s, Elizabeth Street had accommodated small scale businesses which serviced travellers to Sydney and the Bendigo goldfields, before evolving by the mid-1860s into a retail and service street for the city. In the 1880s, the subject properties were all occupied by two-storey buildings, but by the late 1890s, some of the current more substantial and ornate three-storey buildings were under construction. This change can in part be attributed to civic improvements to the street's drainage and flooding problems, and the consequent increase in the street's status and reputation. (Criterion A) The subject buildings are also of local aesthetic/architectural significance. As a group, they represent a generally externally intact collection of ornate late Victorian commercial and retail buildings, augmented by early twentieth century development. The former comprises the 1897 terrace row at 245-259 Elizabeth Street, being three-storey masonry buildings in the English Queen Anne or Elizabethan revival manner, with highly ornamented and handsome facades and original detailing including parapeted balustrades, raised piers, a main cornice entablature of vermiculated panels, and a broad foliated frieze with alternating motifs between first and second floors. The slightly later 1898 building at 261 Elizabeth Street is also highly ornate and particularly striking, distinguished by its prominent Elizabethan gable, bayed cornice line, extended cement parapet piers and orbs, date panel to the parapet ('1898'), and tall arched fenestration at the third level. From the later period, the 1915 Michael's Building is a prominent corner development, enhanced by its oriel corner bay with round cupola-like tower, and large multipaned window bays. It is also a somewhat austere building in its appearance, and devoid of the applied ornamentation and decoration of earlier commercial buildings. The involvement of noted architects is additionally significant, including David Askew in the design of 261 Elizabeth Street, and Arthur Purnell in 269 Elizabeth Street. The buildings' collective presentation and appearance to Elizabeth Street gain strength from the generally consistent three-storey scale, bookended by the highly articulated corner building. (Criterion E)

# 287-9 Elizabeth Street, MELBOURNE (HO1204)

**Grading:** Significant

Date(s): c1894

Survey Date: April 2016



### Statement of Significance

#### What is Significant?

The premises at 287-9 Elizabeth Street was constructed in c. 1894 and occupied by ironmongers John Cooper & Sons until the 1930s. The ironmongery of John Cooper & Sons was established in Elizabeth Street from as early as 1880, with Cooper possibly having previously traded in a partnership on Bourke Street which dissolved in 1879. In 1889 John Cooper was killed in a road accident, but the firm continued under his name. His estate papers noted that as well as the premises in Elizabeth Street, he was in occupation of a stable and shed in Guildford Street and a building in a lane off Little Lonsdale Street, the 1850s warehouse in Heape Court (rear 361-365 Little Lonsdale Street, also in the subject precinct). By the mid-1890s, the company listing in the Sands & McDougall Directory described the business as 'iron, steel, timber and cement merchants [and] general ironmongers, wholesale and retail.' The ironmongery continued to operate through the early decades of the twentieth century, and were known for their Bunyip Forest Devil plough.

In the mid-1880s, Cooper & Co. were listed in the rate books as being in occupation of a brick warehouse and shop, valued at a NAV £300 at the subject site, then known as 191

Elizabeth Street. In 1893, it was reported that a fire had broken out in the single-storey brick offices and store, causing considerable damage. The rate books are somewhat unclear about the construction of the existing building, but it is likely to have been soon after this fire. In 1894, the year after the fire, the property was valued in the rate books at a NAV of £400, an increase from £300 the previous year. In 1900, the building is described as a brick shop of two flats (floors). In 1915, the property was again described, as a brick shop and store, of two floors, with a NAV of £325. John Cooper & Sons grew to have agents in Sydney and Brisbane, and an engineering works in Alexandria. The company operated in New South Wales into the 1970s.

The subject building is a comparatively early example of the revival of Baroque architectural expression. This style emerged in the last decades of the nineteenth century and reached an early high water mark locally in the design of the former Teachers' College building, University of Melbourne (Public Works Department, under JH Marsden, 1888). However, the recession of the 1890s suppressed further experiments in the mode. The style would reemerge after 1900 as the fully-formed Edwardian Baroque of the Melbourne City Baths (J Clark with EJ Clark, 1903-4) and the Flinders Street Station (JW Fawcett & HPC Ashworth, 1901-11).

The subject building, constructed in c. 1894 as a two-storey ironmonger's shop with storerooms at the upper level, was designed by, little-known architect, Henry J Henderson. The verandah and shopfronts at ground floor level have been substantially altered and currently retain little original fabric; however, at its upper levels the building is more intact to its late Boom-period style. As constructed, the building adopted an understated Baroque expression, incorporating panels of face brick offset against, occasionally florid, architectural detailing realised in render. The building has been overpainted which limits the extent to which the original play of materials remains legible. Nonetheless, the upper façade continues to generate architectural interest through a layering of architectural detail. Four pilasters sit proud of the facade rising and flaring to terminate at a string course below the parapet. These divide the upper facade into three distinct bays. The outer (northern and southern bays) are capped by complex floriated panels at the parapet. The central section rises to a massive par enroulement pediment flanked by complex scrolls and incorporating a semicircular ornamental ventilator to the attic space. Window joinery at first floor level has been altered although the upper highlight windows of the original arrangement appear to survive. An interwar addition/workshop is located to the rear.

#### How is it Significant?

The building at 287-9 Elizabeth Street, constructed in c. 1894s for ironmongers John Cooper & Sons, is of local aesthetic/architectural significance.

#### Why is it Significant?


The building is of aesthetic/architectural significance. While the ground floor and verandah have been altered, the façade to Elizabeth Street is more intact to its upper levels. It is here that the building displays its understated Baroque expression, representing an early example of the mode which is notable for its association with a commercial rather than an institutional use. Significantly the facade incorporates a rich collection of architectural details, some quite florid in their expression, and finished at the top by a massive pediment.

## 307-11 Elizabeth Street, MELBOURNE (HO1204)

**Grading:** Significant

**Date(s):** 1927

Survey Date: April 2016



#### Statement of Significance

#### What is Significant?

The building at 307-311 Elizabeth Street was constructed in 1927, at the corner of Little Lonsdale Street. Prior to this, the property was occupied by two nineteenth century buildings, including a brassworking operation, and a watchmaker. These incorporated a brick shop and a brick shop and store, both owned by James O'Leary. The watchmaker continued into the early 1910s, accompanied by a leather manufacturer. The Sands & McDougall directory of 1910 also lists the rear building as being occupied by a pawnbroker, Joshua Langley. In 1919, motor cycle manufacturers, Stillwell & Parry moved onto the property. The partnership of Walter Stillwell and George Stillwell, which had operated from 378 Lonsdale Street, was dissolved in 1916, with Leslie Parry joining George Stillwell to form Stillwell & Parry. During this period, an increasing number of motor car and motor cycle related businesses began occupying premises in Elizabeth Street to the north of Little Bourke Street.

In 1926, an application was made to the City of Melbourne for a permit to construct a motor showroom, to the value of £3,200. At this time, the property was owned by H & E Kinnear. The new showroom was for the use of Stillwell & Parry, and was designed by architect, Leslie M Perrott, who was an enthusiastic advocate for the use of concrete, having written the book, Concrete Homes, in 1925. The building was illustrated in the Argus in October 1926, which noted that 'the elevation in concrete and brick adds a distinctive note to this rapidly advancing section of the city.' The company installed a petrol pump at the premises.

In 1927 the property, still owned by Kinnear, was valued at a NAV of £1,000. Stillwell & Parry also managed a competitive motorcycle racing team, and remained at the Elizabeth Street premises until the company was dissolved in 1940. In 1944, the building was occupied as an army depot, and from the 1950s, by an electrical appliance retailer. Its use by defence services included as a 'hospitality bureau' for American service personnel in 1942 and as an office for the War Graves Service in 1946. While the association with George Stillwell is not confirmed, the Stillwell family generally were prominent in Australian motor racing and motor car circles through the twentieth century.

The former Stillwell & Parry showrooms comprises a substantial, two-storey showroom with large areas of glazing to Elizabeth and Little Lonsdale streets. The building is distinguished by abstracted classical detailing in bas relief to its upper façade. The side elevation extends the classicised approach along Little Lonsdale Street before reverting to a more conventional warehouse form, incorporating plain face brick and steel-framed windows, towards its rear. Both street elevations have been overpainted in white although the contrasting textures of face brick and concrete remain legible. At the shopfront, original window joinery, notably, leadlight to highlight windows, has been removed, although the original arrangement is evident in an early illustration of the building. Nonetheless, low sills and open areas of modern glazing survive allowing the early appearance and use to be understood. The original form and materiality of the building also remains legible from the rear laneway where brickwork, concrete lintels and steel-framed windows survive unpainted and largely unaltered. Despite some changes and over-painting of key facades, the building remains substantially intact and legible to its original state.

#### How is it Significant?

The building at 307-311 Elizabeth Street, constructed in 1927, is of local historical and aesthetic/architectural significance.

#### Why is it Significant?

Historically, the building is associated with Stillwell & Parry, motor cycle manufacturers, who used the premises as their showroom. This association and use occurred in the period when an increasing number of motor car and motor cycle related businesses began occupying premises in this area of Elizabeth Street, a use which largely remains. Architecturally, the subject building is a large corner building which, although overpainted, legibly retains the contrasting textures of face brick and concrete as intended by its concrete enthusiast architect, Leslie M Perrott. Early descriptions complimented its elevations in concrete and brick. The building is otherwise substantially externally intact, and distinguished by its abstracted classical detailing in bas relief to the upper façade, and large ground floor showroom windows, albeit modified.

# 32-34 Guildford Lane, MELBOURNE (HO1205)

Grading: Significant

Date(s): 1908, c1920

Survey Date: April 2016



## Statement of Significance

#### What is Significant?

The 1894 MMBW detail plan no 1017 shows this corner site as being no 44 Guildford Lane, and occupied by a small brick building, described as a brick house occupied by James Marsh in the 1896 municipal rate books. Within ten years, this building had been demolished, and the rate books record the then unnumbered property as 'land'. In 1908, a permit was obtained by prominent builder Clements Langford for the construction of a 'stone factory' at the site. Langford was the builder of a number of significant buildings in Melbourne, including the former Gollin & Company Building in Bourke Street, of 1902; the former E S & A Bank in Swanston Street, of 1928; and the final stages of St Patricks Cathedral, including the towers and spire, in 1926-33.

The 1910 municipal rate books list this stone factory building, with Langford also the owner of the brick house at no 30 and the occupier of the stone house at no 33. Both properties at nos 30 and 32 were valued at a NAV of £16. In 1915, the property was described as a brick workshop and store at no 30-34 Guildford Lane, valued at NAV of £20. Five years later, the brick workshop was valued at a NAV of £100, indicating that improvements had been undertaken at the site. These works likely include the construction of the brick second level to what appears to have been a single-storey stone building. Although Langford is listed as

the owner and occupier of the building in 1920, by 1924, electrical engineers Nilsen Cromie were at the site.

The two building programmes – 1908 construction and c.1920 second floor addition - remain legible in the factory building. The ground floor façade and lower sections of the side and rear elevations to Flanigans Lane, survive from the original construction. These are of random dressed bluestone laid in courses. An original ground floor window to Guildford Lane, incorporating red brick quoins and segmental-arched head windows, also survives. The adjacent entry has been altered, largely through the introduction of a deep steel lintel to support the upper level. Bluestone walls to the corner of Guildford and Flanigan Lanes incorporate a canted corner with a corbel detail above, intended to reduce the damage from vehicle impacts. Above these original elements, face brick walls in English bond were constructed in c.1920. Early features, including upper level windows and landing doors to Guildford Lane, survive. Windows from the second programme of works also survive along the Flanigan Lane elevation. Segmental-arched ground floor windows retain c.1920 cast iron bars and joinery over bluestone sills from 1908. Windows to the upper level addition are similar but incorporate brick sills. The upper level of the side elevation has been painted and some early signage survives but the building is largely intact and legible to its c.1920 state.

#### How is it Significant?

No 32 Guildford Lane is of local historical and aesthetic/architectural significance.

## Why is it Significant?


The building is historically significant for its association with prominent builder Clements Langford. He constructed the building in 1908 as a factory, undertook later improvements, and owned it and an adjoining property until at least 1920. This was in the period when Langford was a sought-after Melbourne builder, and it is assumed that the subject building supported his construction activities, as a workshop or store. Aesthetically, while the building has been modified and extended, albeit at an early period, it is a robust and prominent corner building in the precinct, marking the western entry to the historic part of Guildford Lane. Its corner position is emphasised by the chamfered detail to the stonework at ground floor level in the south-west corner of the building. The ad hoc combination of materials and details, including the unusual coming together of face stonework and brick walling is another distinguishing feature of the building. The resulting character and architectural expression is evolved, rather than designed, but nevertheless has resulted in a distinctive building in the precinct.

# Cyclone House (HO1205) 17-19 Hardware Lane, MELBOURNE

**Grading:** Significant

**Date(s):** 1930

Survey Date: April 2016



#### Statement of Significance

#### What is Significant?

Cyclone House was constructed for the Cyclone Fence and Gate Co. in 1930 after the sale and subdivision of the former Kirk's Bazaar land and creation of the extension of Hardware Lane in the mid-1920s. The company relocated to the new offices and showrooms, along with Chambers and Bennetts. The Cyclone Woven Wire Fence Company was established in 1898 by Leonard Tasman Chambers and William Eastwood Thompson, who had obtained the rights to manufacture American 'cyclone' fencing. In addition to manufacturing the American designs, the company also designed products for Australian customers. Such was the growth of the company, that by the 1920s it had established factories in Melbourne, Adelaide, Sydney and Perth. The company was known for woven wire and wrought iron gates, which became common in Australian suburbs in the mid-twentieth century.

The company's occupation of its building, however, was short-lived, with the company putting it up for auction in 1935. It appears that the building was not sold at this time, but the

Australian Broadcasting Corporation (ABC) took up a lease for part of the building for use as temporary studios 'for the broadcasting of plays and other entertainments.' Cyclone House was again put up for sale in 1946, and was described in the auction notice as 'a modern, three-storey reinforced concrete office building'. The building sold for £11,000. The ABC continued to occupy Cyclone House into the 1970s, and the building housed its concert and production departments.

#### **Description**

Cyclone House is a formal three-storey building which is remarkably intact to its 1930 state, and combines a range of, occasionally diverse, features into a single, substantial whole. The building has a symmetrical, rendered façade, flanked by jettied bays rising through the upper levels to produce a tripartite expression. Each bay is capped by a stylised triangular pediment rising above a simple parapet. The name 'Cyclone House' is realised in rendered lettering to the parapet. Windows are largely original and multi-paned, with decorative panels to spandrels incorporating novel geometric devices. At its roof level, the building retains an early water tower, again featuring the 'Cyclone' name, and flagpole which would have formed a local landmark prior to taller and more intensive development east of Elizabeth Street during the later twentieth century. Overall, it displays an unusual composition with understated references to Scottish Baronial and Collegiate Gothic forms, overlaid with an applique of classical and Moderne motifs.

#### How is it Significant?

Cyclone House, constructed in 1930 at 17-19 Hardware Lane, is of local historical and aesthetic/architectural significance.

#### Why is it Significant?

The building is significant for its initial association with the highly successful Cyclone Fence and Gate Co, which had been established in 1898. The company produced the much sought after 'cyclone' wire fencing, a product which had been invented in America. The Cyclone Fence and Gate Co also manufactured the then popular woven wire and wrought iron gates. Despite its success, the company did not occupy the building for long, with the Australian Broadcasting Commission moving into the premises in the pre-WWII period and maintaining its association until the 1970s. Aesthetically, the scale and quality of the building is testament to the then success of the Cyclone Fence and Gate Co. It has an unusual architectural expression, with a composition drawing from a range of sources, including English, classical and Moderne antecedents. The building is also highly intact externally, and unusually retains an early named water tower at roof level.

# Former Penman & Dalziel warehouse (HO665) 55-57 Hardware Lane, MELBOURNE

**Grading:** Significant **Place type:** Warehouse

**Date(s):** 1887-8

Survey Date: April 2016

Intactness: Fair





## Statement of Significance

# What is Significant?

The building at 55-57 Hardware Lane was built as part of a group of three warehouses in 1887-8, for furniture manufacturer Penman and Dalziel. It is a four-storey rendered masonry former warehouse, with a tall narrow massing on a long rectilinear plan, and a basement level. The façade has been modified, including through the application of render over original face brickwork, however the building retains its distinctive gabled and parapeted form, and rough face bluestone plinth at ground level. While the ground floor level has been altered, the original arrangement of lower floors with ground floor elevated to facilitate loading remains legible. Fenestration at the upper levels also remains broadly intact to its early state with large central landing doors to each level flanked by sliding sash windows. The rear of the building as seen from Goldie Place is more intact and retains its face brick exterior and original windows.

#### **How is it Significant?**

No 55-57 Hardware Lane, Melbourne, is of historical and aesthetic/architectural significance to the City of Melbourne.

#### Why is it Significant?

The building at 55-57 Hardware Lane is of local historical significance. It is one of an important collection of nineteenth century warehouse and mercantile buildings in Hardware Lane. Constructed in 1887-8, to a design by noted architect Alfred Dunn, the building was one of five warehouses built in Hardware Lane and the adjoining Goldie Place, for the furniture making company of Penman and Dalziel. The company remained associated with the warehouses until 1910, and in 1937 were noted as one of Melbourne's early 'skilled craftsmen' and 'leading names' in fine furniture manufacture. (Criterion A) The subject building is also of local aesthetic/architectural significance. While it has been altered, the building retains its distinctive gabled and parapeted form, rough face bluestone plinth, broadly original arrangement of lower floors with elevated ground floor to facilitate loading, and broadly intact fenestration and openings to the upper levels. It is also one of a more extensive row of tall and gabled nineteenth century warehouse forms in Hardware Lane, and makes a significant contribution to the warehouse character of the lane. (Criterion E)

# Dynon's Buildings (HO667) 63-77 Hardware Lane, MELBOURNE


**Grading:** Significant **Place type:** Warehouse

**Date(s):** 1889

Survey Date: April 2016

Intactness: Good





#### Statement of Significance

#### What is Significant?

The buildings at 63-77 Hardware Lane represent four out of the original five warehouses, which were designed by William Pitt for china and glass merchant, John Dynon, and constructed in 1889. The group of four, known as Dynon's Buildings, are tall and narrow bichrome brick warehouses, notable for their arcuated facades and striking parapets, the latter with raised pedimental devices and oriels. The architectural detailing to the arched window heads and stringcourses is accentuated in cream face brick against a red brick base; and original bluestone plinths and the majority of window and door openings also survive.

#### How is it Significant?

The buildings at 63-77 Hardware Lane, Melbourne, are of historical and aesthetic/architectural significance to the City of Melbourne.

#### Why is it Significant?

The buildings at 63-77 Hardware Lane, Melbourne, known as Dynon's Buildings, are of local historical significance. The buildings, constructed in 1889 to a design by William Pitt, are part of an important collection of nineteenth century warehouse and mercantile buildings in In replacing earlier and smaller buildings on the site, they are demonstrative of the late nineteenth century growth in warehousing activity in this part of Melbourne. Hardware Lane also assumed much of its current historic character during Melbourne's Boom of the late 1880s. (Criterion A). Dynon's Buildings are significant for their association with renowned architect, William Pitt. They were designed by Pitt at the height of his architectural output and influence, when he was responsible for some of the exemplars of the 1880s Boom Style in Melbourne. Pitt was known for eclectic designs and compositional flamboyance, and his industrial and mercantile commissions while typically more subdued were also very capably handled, as with the subject buildings. (Criterion H) Nos 63-77 Hardware Lane are also of local aesthetic/architectural significance. The buildings are substantially externally intact, and retain their original tall and narrow warehouse form and detailing, including arched window heads and stringcourses accentuated in cream face brick against a red brick base, heavy bluestone plinths, striking parapets with raised pedimental devices and oriels, and the majority of the original window and door openings. The groups also form part of a more extensive row of tall and gabled nineteenth century brick warehouses in Hardware Lane, and make a significant contribution to the warehouse character of the lane. (Criterion E)

# Former John Dickinson & Co warehouse (HO1208) 337-339 La Trobe Street, MELBOURNE

**Grading:** Significant **Place type:** Warehouse

Date(s): 1923-24

Survey Date: April 2016

Intactness: Good



## **Statement of Significance**

# What is Significant?

The building at 337-339 La Trobe Street, Melbourne, was built in 1923-4, and is the former warehouse of stationers, John Dickinson & Co. It is a substantially externally intact three storey red brick building on a rectilinear plan, with a gablet roof in galvanised steel. While its character is largely utilitarian, and the La Trobe Street facade has understated detailing, the building retains key elements of its design including its face brick expression; broad pilasters with bull-nosed bricks to corners which rise the full height of the building to a simple parapet; a projecting cornice and dentils realised in overpainted concrete; and above the principle entry a shallow awning in painted concrete with broad corbelled brick brackets. The window frames and glazing to the principle façade have been modified, but the original pattern of large openings with concrete lintels and brick sills survives. The west elevation to Flanigan Lane has segmental arched window openings which largely retain original frames and sashes and brickwork details.

#### How is it Significant?

The building at 337-339 La Trobe Street, Melbourne, is of historical and aesthetic/architectural significance to the City of Melbourne.

#### Why is it Significant?

The building at 337-339 La Trobe Street, Melbourne, is of local historical significance. It was purpose built by the renowned stationary company, John Dickinson & Co. The company was a leading international paper and stationery brand, established in Britain in 1803 by John Dickinson, who made many pioneering discoveries in papermaking. The building provides evidence of the expansion of the company in the early twentieth century, into Australia and New Zealand, whereby they built warehouses and factories in Sydney, Melbourne, Wellington and Auckland. The building continued its association with the firm until 1958. (Criterion A) The subject building is also of aesthetic/architectural significance. While it is of largely utilitarian interwar character, the building is enhanced by its high level of external intactness, unpainted brick walled expression, understated architectural details and overall scale. The wide pilasters which rise through the principal façade, dentilated cornice to the top level, and unusual awning device above the principle albeit somewhat narrow entrance at ground floor level, enliven its appearance. It is also a mature example of late Edwardian warehouse design constructed in the period immediately before reinforced concrete would replace red brick as the preferred material for warehouse construction. (Criterion E) The building is additionally a good representative example of a warehouse, and a rare red brick building of this age in this area of La Trobe Street. (Criterion D)

# Hardware House (HO1205) 386-392 Little Bourke Street, MELBOURNE

**Grading:** Significant

**Date(s):** c1926

Survey Date: April 2016



# **Statement of Significance**

#### What is Significant?

In August 1924, the Hardware Club purchased the site of the Governor Arthur Hotel at 386-392 Little Bourke Street for £17,750. The hotel had been unlicensed since 1916. The Hardware Club was originally formed in the mid-1890s as a social club for members of the hardware trade. Within a year it had 148 members, and within ten years, it boasted over 1,000 members.

The new club premises, known as Hardware House, was designed by architect J V Ward and constructed by the Concrete Building Company. During excavations of the site, the adjoining building at 394 Little Bourke Street collapsed. The resulting demolition of what was known as Endicott's Building saw textile workers in the adjoining White's knitting and white work factory in Goldie Place temporarily out of work due to the risk of brick walls collapsing on the warehouse. The new club building was opened in October 1926 at a ceremony performed by the Lord Mayor, Sir William Brunton, a member of the Hardware Club. The six-storied Hardware House comprised 'dining, card and reading rooms,

bathrooms, billiard room, library, lounge and a suite of offices', with 'sample rooms' on the sixth floor for use by members. In the mid-1980s, Hardware House became an exclusive and popular nightclub named, somewhat ironically, the Hardware Club.

Hardware Lane took its name from Hardware House. The lane was created as an extension of Wrights Lane, following subdivision of the former Kirks Horse Bazaar property. Hardware Lane was also at the forefront of contemporary laneway renewal in the central city, being a popular nightspot from the 1970s, with restaurants, bistros and clubs moving into its buildings.

Hardware House occupies a prominent corner in the precinct. Externally, the reinforced concrete building adopts a straightforward multi-storey composition with glazed shopfronts at ground floor level and five more massive floors above, capped by an overhanging bracketed cornice. The ground floor retains the broad form of its two original shopfronts with original leadlight glazing to highlight windows. Lower lights have been altered. The corner to the intersection is notable for a decorative canted corner and corbelled first floor designed to reduce vehicle impacts. The upper floors are largely without ornament, apart from rendered signage spelling 'Hardware House' to the Little Bourke Street façade accompanied by simple circular decorative devices to pilasters along to both frontages. Window joinery to the upper levels has been altered although the original pattern of fenestration and the broad character of the building survives. An additional level has been added to the building in the relatively recent past.

#### How is it Significant?

Hardware House at 386-392 Little Bourke Street is of local historical and aesthetic/architectural significance.

#### Why is it Significant?

The building, which dates from 1926, is historically significant as a purpose-built former club house associated with members of the hardware trade. Its scale is demonstrative of the importance of hardware traders to the City of Melbourne. Hardware House, together with Farrant's Building across Little Bourke Street, also illustrates the redevelopment of this area of the precinct after the closure of Kirk's Horse Bazaar, and is significant for bestowing its name on the adjacent Hardware Lane, an early and popular example of laneway renewal in central Melbourne. Aesthetically, the building is a large and prominent corner building in the precinct; it is also substantially externally intact. While a simple but well-resolved design, it provides evidence of the widespread adoption of concrete as the material of choice for multistorey buildings during the interwar period. The ground floor façade retains original leaded highlight windows to the shopfronts, and a chamfered corner entrance.

# Farrant's Building (HO1205) 387 Little Bourke Street, MELBOURNE

**Grading:** Significant

**Date(s)**: 1926

Survey Date: April 2016



## Statement of Significance

#### What is Significant?

Farrant's Building was constructed in 1926 for saddle manufacturer Farrant's, a firm which had been in operation since the late 1880s. The building was constructed after the closure and demolition of Kirks Horse Bazaar, although the company had occupied a small shop on the site from the mid-1890s. The business was one of many selling horse-related products and providing horse-related services, which were associated with this area of Melbourne and its proximity to the horse bazaars. The company advertised that it sold 'riding saddles, bridles, harness [and] collars', with 'no factory made goods'.

With the subdivision and sale of land after the closure of the horse bazaar in 1925-1926, Farrant's applied to the City of Melbourne to construct a three-storey building at the Little Bourke Street site, to the corner of Hardware Lane, to a value of £3,700. The building incorporated two ground floor shops fronting the newly created extension to Hardware Lane. Farrant's remained at the site at least until the early 1950s, although parts of the building were variously occupied by other businesses including a leather goods merchant, manufacturers' agents and embroiders.

Constructed in 1926, the three-storey Farrant's Building comprises three-storey retail and manufacturing premises. Presumed to be of masonry construction, it is rendered to produce an understated interwar classical expression with corners realised as stylised columns rising to abstracted capitals below a shallow parapet and triangular pediment. The name, Farrant's Building, is in realised rendered lettering at second floor level. At ground floor level, the forms of a canted corner entry (with the upper storeys forming a short cantilever) and of early shopfronts survive. However, original window joinery has typically been lost at ground floor level. At the upper levels, original window arrangements survive throughout and incorporate unusual and decorative arrangements of fixed and casement windows providing light and air to the manufacturing spaces. Despite alterations at ground floor level and overpainting more broadly, the form and character of Farrant's Building survives.

### How is it Significant?

Farrant's Building at 387 Little Bourke Street, was constructed in 1926 for saddle manufacturer Farrant's, and is of local historical and aesthetic/architectural significance.

### Why is it Significant?

The building is historically significant for its association with the commercial horse-related products and services businesses which were concentrated in this area of the precinct. These businesses evolved in connection with the local horse bazaars, particularly in the nineteenth century. Unusually, Farrant's opted to construct this building towards the end of that period, and subsequently maintained their operation into the 1950s. Together with Hardware House across Little Bourke Street, Farrant's Building also illustrates the redevelopment of this area of the precinct after the closure of Kirk's Horse Bazaar. Aesthetically, the building is a substantially externally intact and well-resolved corner commercial building. Its large original windows to the upper levels, with unusual and decorative arrangements of fixed and casement windows, were designed to provide light and air into the original manufacturing spaces. While it has an understated interwar classical expression, details of note include corners realised as stylised columns rising to abstracted capitals below a shallow parapet and triangular pediment, the rendering of the name 'Farrant's Building' at second floor level, and the canted corner entry.

# Former Day & Sons warehouse (HO1205) 401-405 Little Bourke Street, MELBOURNE

**Grading:** Significant **Place type:** Warehouse

Date(s): 1911, 1936 modifications

Survey Date: April 2016

Intactness: Good





# Statement of Significance

### What is Significant?

The former Day & Sons warehouse at 401-405 Little Bourke Street, was constructed in 1911 and extended in 1936. It is located on the south side of Little Bourke Street, with the east elevation to Kirks Lane. The face brick building has a rectilinear plan, and is of four storeys with a semi-basement, and rooftop elements at a small setback. It presents an asymmetrical façade to Little Bourke Street reflecting the different structural arrangements of the two building components.

Consistent with commercial design of the period, the building is expressed as a tripartite arrangement, broadly modelled on fifteenth or sixteenth century palazzi with unornamented intermediate floors about a heavy base floor and below an overhanging cornice or 'capital' level. In Australia, buildings of this form are occasionally described as Commercial Palazzi,

however the subject building is devoid of classical detailing and references to buildings of the Italian Renaissance largely derive from its tripartite form rather than its ornamentation.

The semi-basement level is rendered in a rusticated manner to produce a heavy base to the composition. Brick pilasters, broadly recalling classical columns rise to abstracted, dentilated capitals. The upper level sits over a rendered string course and is capped by an ornamental parapet. The cornice, parapet (and a section of the facade below the parapet) are rendered, providing the upper level with a contrast to the brick intermediate floors below, and giving emphasis to the building's crown. Rooftop elements appear to date from the 1936 works (they are visible in 1940) but do not affect the façade composition. The eastern elevation is without ornament, presenting simple, punched window openings to the laneway. Original steel framed windows to this elevation have been replaced.

The current entry arrangement on the western side of the north façade appears to date from c.1980s, albeit the altered arrangements continue to utilise existing openings and the works have not affected the rhythm of the original fenestration. External rendered elements have been overpainted and timber windows to the façade have been altered,. The external expression of the façade otherwise survives with face brickwork and rendered detailing intact.

# How is it Significant?

The warehouse at 401-405 Little Bourke Street, is of historical and aesthetic/architectural significance to the City of Melbourne.

### Why is it Significant?

The warehouse at 401-405 Little Bourke Street, constructed in 1911 for saddlery merchants and ironmongers, William Day and Sons, with significant modifications undertaken in 1936, is of local historical significance. The building is significant for its historical association with the commercial horse-related products and services businesses which were concentrated in this area of the central city. The businesses were in historical proximity to the renowned horse bazaars, including the long running Kirk's Bazaar, after which the adjoining lane is named. Day and Sons were one of a number of like-minded businesses in the area, which flourished from the nineteenth century, although unusually the company continued to operate from at least part of the building into the 1970s. The warehouse is also of aesthetic/architectural significance. While the original 1911 building was extended and modified in 1936, the works were relatively early in the history of the building, and undertaken by Day and Sons. The works were well resolved architecturally and in execution, with regard to the building's form and understated stripped classical expression. The building balances a classical sense of composition with the use of limited and particularly stylised classical detailing. The face brickwork of the building also stands out in the Little Bourke Street context. Buildings of this type additionally demonstrate an affinity with the emergent Modern School while continuing to offer the familiarity of classically-based architecture.

# Benjamin House (HO1210) 358-360 Little Collins Street, MELBOURNE

**Grading:** Significant

Place type: Commercial buildings Date(s): Pre-1869, 1871, 1929

Survey Date: April 2016

Intactness: Good





# **Statement of Significance**

### What is Significant?

The commercial building (former warehouse) at 358-360 Little Collins Street, incorporates building components from pre-1869, 1871 and 1929. The latter works are most evident in the current building form and expression, including the five-storey height, Moderne-style façade, and large windows to the east elevation above ground floor level. The earlier building is principally evidenced in the bluestone ground floor wall to the east elevation. The façade to Little Collins Street incorporates a balconette at first floor level, and wide but shallow pilasters softened by surface modelling and horizontal banding, which overlay the frame and rise through the upper storeys to a low parapet. The upper section of the façade has a gestural string course incorporating ovoid mouldings and a stylised suggestion of dentilation. The parapet is stepped at its ends, with fluting to its central section. This suite of decorative devices is repeated at a cantilevering ground floor verandah; spandrel incorporate further decorative panels. The remnant bluestone east wall, constructed before 1869, comprises rock-faced bluestone laid in random courses, and original openings and fenestration at ground floor level.

### How is it Significant?

The commercial building at 358-360 Little Collins Street, is of aesthetic/architectural significance to the City of Melbourne.

### Why is it Significant?

The commercial building at 358-360 Little Collins Street, incorporating building components from pre-1869, 1871 and 1929, is of local aesthetic/architectural significance. Although an evolved building, it is substantially intact to its 1929 form and expression, including the Moderne-style façade and detailing. The building is also a dominant historical form in this area of Little Collins Street. The design of the 1929 building was influenced by innovations coming out of Chicago through late nineteenth and early twentieth centuries. It draws on the then new form of fireproof building in which steel frames supported the upper levels, eliminating the need for thick, load-bearing brick walls; and an applique of understated classical or Art Deco detailing applied to the exterior. The building is typical of this form of fashionable ornamentation on a Chicagoan frame, as it emerged in Australia in the 1920s, with in this case a simple frame of reinforced concrete enlivened by a shallow applique of abstracted detailing to produce an understated, sculptural result. The earlier bluestone fabric to the east elevation, while not a prominent feature of the building as viewed from Little Collins Street, nevertheless contributes to an understanding of the evolved form and history of the building, and adds texture to the side wall to Gills Alley. Surviving bluestone sections of buildings, such as this, also provide important evidence in the central city context of early building practice and stonemasonry in particular. (Criterion E)


# Former Rosenthal & Co premises (HO1211) 362-364 Little Collins Street, MELBOURNE

**Grading:** Significant

**Place type:** Commercial building **Date(s):** 1868, 1872, 1882, 1923

Survey Date: April 2016

Intactness: Good



# **Statement of Significance**

### What is Significant?

The four-storey commercial building, and former warehouse, at 362-364 Little Collins Street, was constructed in stages commencing in 1868 with later works in 1872, 1882 and 1923. The latter works are most evident in the current four-storey form and Commercial Palazzo expression to Little Collins Street. The (albeit modified) shopfront and verandah provide a base for the middle component of the façade, where moulded panels rise through the upper sections subtly dividing the façade into three slender fenestrated bays. Segmental-arched windows are at first floor level, with rectangular windows with simple architraves at second floor level. The middle component of the façade terminates at a massive bracketed cornice,

with the upper section in the form of an attic storey comprising three multi-paned windows beneath a string course and a stylised dentilated detail to the parapet.

## How is it Significant?

The commercial building at 362-364 Little Collins Street, is of aesthetic/architectural significance to the City of Melbourne.

# Why is it Significant?

The commercial building at 362-364 Little Collins Street, constructed in stages commencing in 1868 with later works in 1872, 1882 and 1923, is of local aesthetic/architectural significance. Although an evolved building, it is substantially intact to its 1923 form and expression to Little Collins Street, with an interwar façade in the Commercial Palazzo mode, and stylised Italianate detailing. While the building is more modest, and less architecturally ambitious than broadly comparable interwar Commercial Palazzo buildings in the central city, it shares the tendency for architectural enrichments which were occasionally flamboyant, and typically confined entirely to facades. The alterations at ground floor level have diminished the legibility of the tripartite arrangement, however the vigour of the design above the verandah remains evident in the largely intact façade. (Criterion E)

# 359 Little Lonsdale Street (Victorian factory/warehouse at rear only) (HO1204)

**Grading:** Significant

**Date(s):** c1889

Survey Date: April 2016



# Statement of Significance

### What is Significant?

The property at 359 Little Lonsdale Street comprises a 1920s commercial and factory/warehouse building fronting Little Lonsdale Street, and a c. 1889 three-storey brick warehouse at the rear, fronting Heape Court.

The whole of the property was owned by William Ryan, but originally comprised a number of buildings. The front half of the site to Little Lonsdale Street was previously occupied by the Letter Kenny Arms Hotel, which had operated from the site from as early as 1870. To the rear of the hotel building, and accessed from Heape Court, were two cottages. At the time of Ryan's death in 1881, the site was described as comprising the brick and bluestone hotel and two brick cottages.

The cottages remained at the rear of the hotel until 1888, when they were demolished and replaced by a 'brick store [of] 3 floors.' This warehouse, which is the subject three-storey brick building, was owned and occupied by furniture makers Nunan Bros, and was used as their factory. The company produced dining tables, sideboards and chairs at Heape Court, for sale from their premises at 248-258 Swanston Street.

The warehouse and hotel to Little Lonsdale Street are shown on the MMBW detail plan of 1894. In 1916, the Letter Kenny Hotel was one of the over 1,000 hotels in Victoria which

were closed as part of the work of the Licences Reduction Board, undertaken in the 1900s-1910s. The former hotel was sold as part of an executor's realising auction in 1919. By 1923, the hotel building had been demolished and a two-storey motorcycle warehouse and showroom was constructed. Both the rear three-storey warehouse and the new building were occupied by occupied by motorcycle accessories retailers Bradshaw, Mitchell Pty Ltd.

The former c. 1889 Nunan Bros factory/warehouse survives as a remarkably externally-intact three-storey masonry building constructed to the boundaries of its laneway site (Heape Court). Its external expression derives from utilitarian face brick walls in English bond. Fenestration comprises a regular arrangement of simple segmental-arched head window openings with bluestone sills. Original sliding sash windows typically survive throughout. Generous segmental-arched landing doors at the southern end of the Heape Courte elevation provide access for goods to and from the internal floor levels. The movement of goods to upper levels was facilitated by an external hoist and an original crane beam survives at roof level. Cast iron bars to ground floor windows and original or early joinery to the principal entry also survive. Apart from corbelled brick detailing to upper levels at the south-eastern corner of the building, the warehouse is without ornament. Even this detail derives from the practical need to avoid vehicle impacts at ground floor level rather than a desire for decorative effect.

It is likely that the hipped roof of the warehouse was originally clad in slate. This has been replaced in modern steel. The building has been painted at ground floor level although the original face brick expression at the upper levels survives. Beyond this, the building survives, externally, in good condition and a high level of intactness and integrity to its original state.

### How is it Significant?

The c. 1889 three-storey brick warehouse at the rear of 359 Little Lonsdale Street, which fronts Heape Court, is of local historical and aesthetic/architectural significance.

### Why is it Significant?

Historically, the building dates from the late 1880s, and is a surviving example of an externally intact utilitarian building of this period, associated with historic laneway development to the west of Elizabeth Street. It is also a significant and prominent contributor to the surviving Victorian-era buildings of Heape Court.

Architecturally, while it is a utilitarian building, it is a representative example of a 1880s factory/warehouse in the central city. It is unembellished, but still retains the key elements associated with its original design and use, including regular segmental-arched head windows with bluestone sills and original sliding sashes; segmental-arched landing doors to provide access to and from the internal floors; external hoist and crane beam at roof level; cast iron bars to ground floor windows; and original or early joinery to the principal entry.

# Former F Lowe & Co store (HO1212) 369-371 Lonsdale Street (rear), MELBOURNE

**Grading:** Significant

Place type: Warehouse/stores

**Date(s):** 1888

Survey Date: April 2016

Intactness: Fair





# Statement of Significance

# What is Significant?

The 1888 warehouse at the rear of 369-371 Lonsdale Street, Melbourne is a two-storey face brick building with a hipped roof form, where the front (east side) of the building addresses Whitehart Lane, and the rear (west side) backs onto Warburton Alley. Although of generally conventional construction and materials, the building has an acutely angled and distinctive form at its eastern end where it meets the Y-shaped alignment of Whitehart Lane. This has given rise to a building with a narrow vertical wall at the point of the angle; a return on the east side to the principal façade, expressed as a high gabled wall; and on the south side the side elevation. The building retains original window openings, but not original fenestration. The narrow wall at the point of the angle has been modified over time, showing evidence of repairs and rebuilding. The ground floor on the east elevation has also been modified, including through the introduction of a steel roller (garage) door.

### How is it Significant?

The 1888 warehouse at the rear of 369-371 Lonsdale Street, Melbourne is of historical and aesthetic/architectural significance to the City of Melbourne.

### Why is it Significant?

The 1888 warehouse at the rear of 369-371 Lonsdale Street, Melbourne is of local historical significance. Its unusual form is a direct result of the allotment's long historical association with the Y-shaped alignment of the northern end of Whitehart Lane. The building has been 'moulded' to fit with the early subdivision pattern. Interestingly, the angled allotment is well documented in early historical sources, as is the Y-shaped alignment of Whitehart Lane. In this case, both the property and the historical sources also come together to shed light on an early and unusual subdivision within the laneways network. (Criterion A) The building, while not representing refined architectural design, is nevertheless locally significant for its physical form and expression. The sharply angled plan, with narrow vertical wall at the point of the angle, and the diagonal high gabled wall of the east façade, present a striking appearance to the laneway. Together with the subject allotment, the property also provides a contrast to the otherwise rigid geometry of the evolved Hoddle Grid. The distinction of the building within its context is readily apparent, and has long been the case, as is evident in the 1934 image at. (Criterion E)

# Former Edward Keep & Co warehouse (HO716) 377-381 Lonsdale Street, MELBOURNE

**Grading:** Significant **Place type:** Warehouse

Date(s): 1888-1889, substantially rebuilt 1899

Survey Date: April 2016

Intactness: Good





# **Statement of Significance**

## What is Significant?

The building at 377-381 Lonsdale Street, was originally constructed in 1889 for Edward Keep & Co, and substantially rebuilt in 1899 following a fire. The building is an imposing four-storey former warehouse, on a long rectilinear plan. It presents to Lonsdale Street with a four-storey rendered façade, incorporating boldly massed elements in a tripartite arrangement. The latter include a heavy base at ground floor level with smooth rusticated columns and bold trabeation above; giant-order pilasters rising through the first and second floor facades, to Corinthian order capitals and a decorated arch above second floor windows; a bracketed string course above the second floor, and an upper level attic storey crowned by another, more substantial cantilevering bracketed cornice. The less ornate but still highly intact western elevation to Niagara Lane comprises mostly red faced brickwork with concrete buffers (rubbing rails) at ground floor level; surviving crane beams and catheads over loading doors; and an elevated entablature and pediment at the mid-point of the elevation.

### How is it Significant?

The building at 377-381 Lonsdale Street is of historical and aesthetic/architectural significance to the City of Melbourne.

### Why is it Significant?

The building at 377-381 Lonsdale Street, originally constructed in 1889 for Edward Keep & Co and substantially rebuilt in 1899 following a fire, is of local historical significance. Keep, with his son and nephew, ran a prosperous hardware operation in the central city in the nineteenth century, with the success of their operation demonstrated in the imposing building they constructed, and then rebuilt, in the latter years of the century. They were also one of a number of hardware merchants historically located in this area of the city, as evidenced in the nearby Hardware Lane (and street) and Hardware House, purpose built for members of the hardware industry. The subsequent, and long-term use of the property by paper merchants, James Spicer & Sons, later Spicer & Detmold, followed by Rank Xerox from the 1960s, is another association with a local historical trend. Small-scale printers, publishers and stationers moved into the laneways and warehouses from the late nineteenth century, and continued well into the twentieth century. (Criterion A) The subject building is also of local aesthetic/architectural significance. It is a highly externally intact former warehouse of the late nineteenth century, with a handsome and skilfully resolved rendered façade to Lonsdale Street, presenting as an imposing and prominent building in an understated Mannerist expression. The Lonsdale Street façade retains its original tripartite arrangement and bold expressive elements including giant-order pilasters with Corinthian order capitals, decorated arches above second floor windows, and an upper level attic storey crowned by a substantial cantilevered bracketed cornice. The four-storey brick west elevation, to Niagara Lane, is also imposing. It too is highly intact, retaining original fenestration, basalt sills, concrete buffers at ground floor level, and surviving crane beams and cat-heads over loading doors. The elevation is strongly composed, with the juxta positioning of rectangular and arched forms and openings, and a raised entablature and pediment at an intermediate point.

# Central Bonding Warehouses (HO724) 15, 17 & 19 McKillop Street, MELBOURNE

**Grading:** Significant **Place type:** Warehouse

**Date(s):** 1854/1860

Survey Date: April 2016

Intactness: Fair





### Statement of Significance

### What is Significant?

The buildings at 15, 17 and 19 McKillop Street are a row of three 1850s/1860 warehouses. They are of stone construction, overpainted, with some brick walling; and of four storeys, or three storeys plus a semi-basement. The row present as simply detailed parapeted buildings constructed of basalt rubble, with string moulds delineating each level, and topped by a low pediment. Window openings decrease in size with the increasing façade height, although the windows have been modified from the original or early form. The ground floor facades vary in their form and treatment, but are all modern fabric, including large windows and folding glazed doors.

### How is it Significant?

The buildings at 15, 17 and 19 McKillop Street are of historical and aesthetic/architectural significance to the City of Melbourne.

### Why is it Significant?

The buildings at 15, 17 and 19 McKillop Street, constructed in 1854 for John Pinney Bear, and extended in 1860, are of local historical significance. They are among a relatively small number of 1850s stone warehouses which survive in the city, are demonstrably early buildings within the central city context, and important signifiers of early construction and mercantile activity. The association with Bear is also of note. He was a Member of the Legislative Council in Victoria, established the Melbourne Banking Corporation, was a Director of the National Bank, and also a successful vigneron with an association with the (Criterion A) The buildings are also of local historic winery, Chateau Tahbilk. aesthetic/architectural significance. Despite modifications, the former warehouses retain their overall early appearance and form, including their simply detailed parapeted basalt rubble facades, with string moulds delineating each level, and topped by a low pediment. Their presentation is enhanced by their primitive rubble construction. They are also robust building forms to McKillop Street, and enrich the heritage character of the street. (Criterion E)

# Warehouse (HO725)

# 18-22 McKillop Street, MELBOURNE

**Grading:** Significant **Place type:** Warehouse

Date(s): 1888-9

Survey Date: April 2016

Intactness: Good



# Statement of Significance

### What is Significant?

The subject building (pair of warehouses) at 18-22 McKillop Street was constructed in 1888-9, over four floors with a semi-basement level. It has a rendered masonry façade to McKillop Street, and face brick side elevations. The building takes the broad form of an Italian palazzo with a base surmounted by a straightforward façade, capped by a cornice or attic storey. Fenestration across the four levels is deep-set and comprises alternating simple segmental-arched heads and arch-headed windows, with key stone mouldings. The base takes the form of a simple rendered plinth around basement windows. The two building components can be read via a narrow centrally located vertical recess to the façade. Window openings at ground floor level have been altered although the elevated arrangement, to facilitate the loading of carts, remains legible.

### How is it Significant?

The subject building (pair of warehouses) at 18-22 McKillop Street is of historical and aesthetic/architectural significance to the City of Melbourne.

### Why is it Significant?

The subject building (pair of warehouses) at 18-22 McKillop Street is of local historical significance. The building was constructed in 1889 for merchant firm, Alston & Payne, to a design by Thomas Watts & Sons. It is part of an important collection of late nineteenth century warehouse and mercantile buildings in this area of the central city. In replacing the earlier wood and iron stables that previously occupied the site, the subject building is demonstrative of the localised late nineteenth century growth in warehousing activity. Early occupants such as the Oriel Printing Company and Marcus Ward wholesale stationers, followed by letterpress and offset printers, Arbuckle, Waddell and Fauckner, who occupied the building from the early 1900s into the 1970s, is another important association with a local historical trend. Small-scale printers, publishers and stationers moved into the central city laneways and warehouses from the late nineteenth century, and continued well into the twentieth century. (Criterion A) The subject building is also of local aesthetic/architectural significance. It is a substantially externally intact and competently executed example of a late 1880s warehouse in the Italianate style. While conservative in design, it has subtle refinements in its understated ornamentation. When the building was constructed, the Italianate mode was well understood and had become the preferred mode for developers, speculators and builders. Commercial buildings such as this typically took the form of simple masonry boxes with a largely standardised applique of classical detail, which in the subject building is evidenced in the alternating simple segmental-arched headed and arch-headed windows; cornice level and attic storey; architraves, keystones and impost moulds; and deep-set fenestration. The typical warehouse function can also be read in the elevated arrangement of openings at ground floor level, which facilitated the loading of carts. (Criterion E)

# Scottish Amicable Building (HO1213) 128-146 Queen Street, MELBOURNE

**Grading:** Significant **Place type:** Offices **Date(s):** 1964-65

Survey Date: April 2016

Intactness: Good



# Statement of Significance

## What is Significant?

The Scottish Amicable Life Assurance Building at 128-146 Queen Street, was constructed in 1964-5 to a design by Yuncken Freeman. It is a large 13-storey commercial office building on the east side of Queen Street, with a façade expressed as a slender concrete lattice elevated above the street on a collonade of pilotis. Above ground floor level, a strict geometry dominates, made up of repeating horizontal and vertical rows of narrow rectangular pre-cast concrete moulded panels, with glazing and spandrels set deep into the reveals. The deep set windows also provide integrated sun shading. At ground floor level, the building has been modified, but retains evidence of the original recessed and set down glazed wall which formed a shallow, covered and accessible collonade at the interface of the private and public realms. Although a canopy has been added at street level, the original

design intent remains legible, and the building overall retains a high level of external intactness to its façade.

### How is it Significant?

The Scottish Amicable Life Assurance Building at 128-146 Queen Street, is of historical and aesthetic/architectural significance to the City of Melbourne.

### Why is it Significant?

The Scottish Amicable Life Assurance Building, constructed in 1964-5 for the Scottish Amicable Life Assurance Society is of local historical significance. The company, which was founded in Glasgow in 1826 and arrived in Australia in 1886, purchased the subject site in Queens Street in 1964, for the construction of their Australian head office. commissioned architects, Yuncken Freeman, to design the new building, in the period when the practice was increasingly noted for their corporate and commercial designs, including buildings and company headquarters for a number of large insurance firms. Scottish Amicable remained in building until at least 1989. The building is also significant for its association with the historical post-war period in Melbourne, when commercial architecture began to recover after the war, and numerous multi-storey office buildings and headquarters Successful firms embraced Modernist architecture, and sought were constructed. expression through the new corporate towers which symbolised progress, modernity, efficiency and power. (Criterion A) The Scottish Amicable Building, which retains a substantially externally intact façade to Queens Street, is also of aesthetic/architectural It is an innovative and early example of the return to more massive construction, and a departure from the wholly-glazed expression of office buildings of the previous decade. While its rigid geometry and the incorporation of an entry forecourt (the colonnade) reveal its roots in the International Style, its three dimensional quality, achieved through more assertive textures and the use of sculptural, moulded pre-cast concrete rather than a flat glass exterior, provides a successful Modernist outcome. It is also of aesthetic significance for its strong but 'polite' presentation to Queens Street, where the building was required to conform with local height restrictions. This is amply demonstrated in images from the 1960s, including in works by renowned architectural photographer, Wolfgang Sievers. (Criterion E)

# 17 Somerset Place, MELBOURNE (HO1204)

**Grading:** Significant **Date(s):** c. 1907-8

Survey Date: April 2016



### Statement of Significance

# What is Significant?

The three-storey brick warehouse at 17 Somerset Place was built in c. 1907-8 for Joseph Kennedy by contractors Peters & Hetherington of King Street. The building replaced a single-storey brick foundry, which had occupied the site from as early as 1888. This foundry was owned by James Kennedy and occupied by James Stevenson until the mid-1890s, when the site was occupied by Robert McPherson and the brick building used as a workshop. In 1907 the site was owned by Joseph Kennedy, and described as a brick workshop, valued at a NAV of £24. In March 1907, a notice of intention to build was submitted to the City of Melbourne by Kennedy, to construct a three-storey brick store off Little Bourke Street.

The following year, although it was still described as a brick workshop, the value of the property had increased to a NAV of £116. The new building can be seen on the Mahlstedt fire insurance plan of 1910. The plan shows the building as having two doors on the front elevation, and two to the side elevation. The building was occupied by carpet and upholstery importers, Bradshaw and Allan who remained at the site into the 1950s.

The c. 1907-8 three-storey brick warehouse at 17 Somerset Place is built to the boundaries of its laneway site, and adopts an unusually small footprint presenting a frontage of less than seven metres to the street. Constructed in face brick, the façade retains its original pattern of fenestration. The original arrangement of segmental-arch headed windows and landing entries at each level generally survives, as does an original crane beam above central landing doors at each floor level. A second point of entry from the laneway allowing separate access to upper levels from the street also survives. Another pedestrian entry remains evident along a laneway to the south elevation of the warehouse.

Some door and window joinery has been replaced and other minor works have occurred. However, these alterations have had limited impact overall on the form and character of the building. The façade has been over-painted in red although the original hawthorn brick expression remains legible along the access way to its south. It is likely that the roof was originally clad in slate but is currently clad in modern corrugated steel. The former warehouse survives as a substantially intact but unusually narrow warehouse structure.

## How is it Significant?

The three-storey brick warehouse at 17 Somerset Place, built in c. 1907-8, is of local aesthetic/architectural significance.

## Why is it Significant?


The building is of aesthetic/architectural significance. While it is a utilitarian building, it is distinguished by its vertical proportions and unusually narrow footprint, for the building type. The large original segmental-arch headed windows to the Somerset Place elevation further distinguish the building, enlivening its presentation to the laneway. Despite some overpainting, the original hawthorn brick expression to the south elevation remains. The building also retains other key elements associated with its original design and use, including the original crane beam above the central landing doors at each floor level. A second point of entry in the façade is also original, and provided separate access to the upper levels from the street.

# **Bucks Head Hotel stables (HO1205)**

# 15 Sutherland Street, MELBOURNE

Grading: Significant Date(s): c. 1853

Survey Date: April 2016



### Statement of Significance

# What is Significant?

The bluestone walled building at 15 Sutherland Street is a remnant of the former Bucks Head Hotel stables, constructed in c. 1853. The Bucks Head Hotel was established in Little Lonsdale Street in 1848. Eventually the evolved hotel complex spanned McLean Alley to the north of the hotel, and remained a linked site with the stables until the 1950s.

The 'new and spacious hotel' was opened by Roderick McKenzie, and attached to the premises were most 'most excellent stables and bullock yards'. In 1851, William Lamont placed advertisements in the *Argus* newspaper to inform that he had 'rented the stables at the rear of the Buck's Head Hotel' for operation as livery stables (not the current building). Lamont emphasised that 'the attention paid to and the accommodation provided [for] horses will be first-rate'. Livery stables were commercial enterprises; horse owners paid to accommodate their horses on a short or long term basis. The form of Lamont's livery stables is unknown, but it appears that the venture was successful enough to enable construction of a more substantial bluestone structure.

By 1852, the hotel was under the management of John McLean, after whom McLean Alley is named. In February 1853, McLean gave notice to the City of Melbourne of his intention to build public stables at the rear of the Bucks Head Hotel, near Little Lonsdale Street. The Bibbs plan of 1857) shows the layout of the stables, with the chamfered corner entry at the site's south-east corner. The stables building and rear of the hotel can also be seen in a c. 1860 photograph by Charles Nettleton, with a high bluestone wall and ridged hipped roof visible. The 1861 municipal rate books describe the hotel complex as comprising 'bar, cellar, 15 rooms, shed [and] stables.' It appears the stables were not always used for livery purposes, and their operation as such likely depended on demand by hotel patrons. An auction notice for the hotel in 1872 noted the rear yard with its 'stabling, outhouses', and the 'valuable property at the rear ... with substantial bluestone buildings thereon, which might be adopted for storey or factory.' A subsequent sale notice of 1881 described this rear building as a 'brick and stone store, of three flats well and substantially built. Also stabling for 15 horses.' It is unclear if alterations had been made to the building between 1872 and 1881, although the inclusion of brick and 'three flats' in the description indicates some change.

The 1894 MMBW detail plan identifies that the building was still a stable (denoted by an 'S'), and also shows that it included loft spaces. The 1901 Sands & McDougall directory listing for Sutherland Street identifies William Gunn as occupying livery stables. Gunn operated the stables until c. 1905, when the building was taken over by ironmongers and merchants, John Cooper & Sons, as a store and stable. The hotel lost its license in 1913, during the period of the Licences Reduction Board (1900s-1910s). In the 1930s, a number of newspaper articles identified the bluestone building as an early stables, sometimes erroneously associating it with Cobb & Co. coaches. A somewhat nostalgic article in the article *Argus* of 1934 described the building:

Across the lane at the back of the house [hotel] is a small stable ... still fitted with the original wood horse stalls, hay loft and iron rings in the wall for tethering horses. In spite of its modern use as a motor spraying shop it is one of the quaintest pieces of early Melbourne ...

The hotel complex was put up for sale in 1951, and the hotel was demolished and replaced with a car park. The former livery stables survived and are now used as a site office. The former Bucks Head Hotel stables survive as a bluestone-walled volume with elevations to Sutherland Street, Guildford Lane and McLean Alley. Externally, the building is substantially intact to its c. 1853 state, with internal elements such as stabling and haylofts apparently removed and replaced with modern fabric. Original external walls survive and are largely comprised of random undressed bluestone. Some dressed stone has been used to create a canted corner at the intersection of Guildford Lane and Sutherland Street and the principle entry at the intersection of McLean Alley and Sutherland Street, although the masonry work is generally executed in a simple and unrefined manner. Some modest changes to the exterior have been undertaken, notably, the introduction of a wide window to the McLean Alley elevation and a more modest window to Sutherland Street. However, these changes have had little impact on the blunt and somewhat primitive expression of the building. Its original role as a rudimentary, walled compound of an unusually early construction date in the CBD remains legible.

### How is it Significant?

The former Bucks Head Hotel livery stables at 15 Sutherland Street is of historical and aesthetic/architectural significance to the State of Victoria.

### Why is it Significant?

The building is historically significant as a rare surviving mid-nineteenth century livery stables in the central city, with a construction date of 1853. It is the earliest building identified in the Guildford and Hardware Laneways Precinct; and an early surviving building in the CBD context. It was associated with the 1848 Bucks Head Hotel, which operated until 1913, and as such is a reminder of early commercial development in the city. It is also demonstrative of the significance of stables operations, including the commercial enterprise associated with livery stables. Unusually, the building's importance as a 'piece' of old Melbourne was recognised in a 1934 newspaper article. Aesthetically, while a structure of simple cubic massing and monolithic appearance, it is nevertheless a robust building with a strong corner form to Guildford Lane and Sutherland Street, and a chamfered corner to Sutherland Street and McLean Alley. Its high bluestone walls make a significant contribution to the character of the adjacent laneways. The chamfered corner to the south-east of the building is also original, and denotes the entrance to the original pitched central yard. The entrance was in turn strategically located across the alley from the Bucks Head Hotel. Despite some alterations, notably the introduction of modern glazing, the building is remarkably externally intact to its original mid-1850s form.