Management report to Council

Agenda item 6.4

Inner Melbourne Action Plan (IMAP) 2016-2026

Council

Presenter: Kate Vinot, Director City Strategy and Place Group

31 May 2016

Purpose and background

- 1. The purpose of this report is to seek endorsement of the Inner Melbourne Action Plan (Plan) 2016-2026 (refer Attachment 2).
- 2. IMAP is a collaborative partnership between the Cities of Melbourne, Port Phillip, Stonnington, Yarra and Maribyrnong. The first Plan was adopted in 2005 and its final year of implementation was 2015.
- 3. A review of the existing 2005-2015 Plan commenced in February 2014. This review was overseen by the IMAP Implementation Committee, which comprises elected officials and executive staff. Councillor Ong and Geoff Lawler, Director City Operations, are this Council's representatives on the Implementation Committee.
- 4. The draft Plan was presented at Councillor Forum on 1 December 2015 by the IMAP Executive Officer. Councillors were invited to provide comments on the draft Plan during December 2015.
- 5. The draft Plan was released for community feedback from 27 January to 29 February 2016.

Key issues

- 6. Twenty three submissions were received during the community engagement period. These submissions generally supported the partnership approach and the proposed joint actions of the five councils.
- 7. Minor changes have been made to the draft plan as a result of the feedback received. Attachment 3 details IMAP's response to the submissions.
- 8. The Plan 2016-2026 has now been submitted to the five IMAP councils for endorsement. All five councils are required to endorse the plan for it to be formally adopted. Any changes proposed by a member council will require the plan to go through a further round of council approvals.
- 9. The Plan is made up of five goals and 27 strategies which are consistent with City of Melbourne policy. Permanent working groups will be established and will be responsible for implementing each of the five goals. Individual projects to support each goal will be identified in consultation with Councillors and senior officers and will require approval by the five member councils.

Recommendation from management

- 10. That Council:
 - 10.1. Endorses the Inner Melbourne Action Plan 2016-2026 (Attachment 2).
 - 10.2. Notes that the Inner Melbourne Action Plan Committee may authorise minor editorial changes to the Action Plan 2016-2026 (Attachment 2) prior to publication.

Attachments:

- 1. Supporting Attachment (Page 2 of 87)
- 2. Inner Melbourne Action Plan for Council approval (Page 3 of 87)
- 3. Summary of submissions (Page 65 of 87)

Supporting Attachment

Legal

1. There are no direct legal implications in the adoption of the recommendation from management.

Finance

- 2. Council's current expenditure on the IMAP is \$95,000 per annum. This includes an equal share of staff costs for the IMAP Executive Officer and an equal contribution towards IMAP projects. On occasion, IMAP councils may agree to top up funds for a particular project, which is approved on a one-off basis. IMAP also receives external grants for particular projects and occasionally receives additional contributions from external project partners.
- 3. All IMAP Councils contribute the same amount annually. The IMAP Implementation Committee annually review and approve a rolling 3 year implementation plan, which allocates funding to approved projects and identifies future priorities.
- 4. IMAP 2016-2026 provides for greater consultation with member Councils through the ongoing working groups. In addition, the annual request for funding will also include detail on project funding and in-kind support requirements which can be allocated through Council's Annual Plan and Budget.

Conflict of interest

5. No member of Council staff, or other person engaged under a contract, involved in advising on or preparing this report has declared a direct or indirect interest in relation to the matter of the report.

Stakeholder consultation

- 6. The draft IMAP 2016-2026 was released for community engagement from 27 January to 29 February 2016 through the Connect Stonnington website.
- 7. The IMAP, City of Melbourne, City of Maribyrnong, City of Yarra and City of Port Phillip websites directed community members to Connect Stonnington to provide feedback. Member councils promoted the draft plan on social media and LinkedIn.
- 8. There were 594 page visits and the draft was downloaded 213 times. Twenty three people or organisations made a submission through the website or by email.

Relation to Council policy

9. The goals and strategies in IMAP 2016-2026 are generally consistent with Council policies.

Environmental sustainability

 The goals and strategies in IMAP 2016-2026 respond to environmental sustainability issues and opportunities, particularly goal 5 (Leadership in achieving environmental sustainability and climate change adaption).



Revised Draft (April 2016) Inner Melbourne Action Plan 2016-2026

Inner Melbourne Action Plan Making Melbourne More Liveable











[Page intentionally	/ left blank]
---------------------	---------------

Preamble

"The map of our urban futures is a source of optimism and anxiety, excitement and reflection, vision and uncertainty. As this century of cities evolves, the essential requirements of city competitiveness, those of growth, skills, enterprise and trade have now been coupled with the need for sustainability, resilience and liveability; transparency and governance; innovation, culture, distinctiveness, and adaptability, amongst the many more qualities that we demand of the city in order to shelter, entertain, inspire and encourage us."

The ability of cities to attract investment, manage their growth, and deliver quality of life will define the character and ultimately the success of the 'metropolitan century'. ^b

Rosemary Feenan, Head of Global Research Programmes ^a, JLL Cities Research Centre; and Greg Clark, Chairman ^b: *The Business of Cities 2015*

Melbourne - a liveable city

Liveability, in its broadest sense, refers to the sum of the factors that add up to a community's 'quality of life'. Liveable communities are regarded as safe, attractive, socially cohesive and inclusive, and environmentally sustainable, with affordable and diverse housing linked via public transport, walking, and cycling to employment, education, public open space, local shops, health and community services, and leisure and cultural opportunities.¹

For some years, Melbourne has remained at or near the top of the globally significant league table of 'world's most liveable cities'. It is clear that Melbourne's liveability starts from a high base, and undoubtedly has exemplary characteristics and investments that realise 'liveable city' attributes. However, it cannot support liveability in the longer term while it remains one of the world's highest CO₂ emitters per capita. All tiers of government, corporations and the private sector have a definitive responsibility to support initiatives to deliver a low carbon society.

The challenge for the inner Melbourne region is to maintain the liveability whilst accommodating high levels of growth. The Inner Melbourne Councils need to collaborate to both anticipate and respond to the changes that lie ahead. Managing the delivery of physical, social and environmental infrastructure for inner Melbourne under increasing growth and demographic change requires new and innovative models which maximise efficiencies in land use, design and cost of services, and respond to changing community expectations.

Respecting Inner Melbourne's established urban structure and character

Melbourne is a constantly evolving city. New enterprises, transformative land uses, emerging technologies, and incremental urban renewal are reshaping substantial areas across the inner city.

Twenty-first-century inner Melbourne retains the 'subtle layering' of many of its formative 19th century characteristics. This includes established residential neighbourhoods, valued heritage places, and urban structure comprised of 'main streets', local streets and laneways. Many architectural eras have been preserved within this structure, and within a sequence of larger and smaller public spaces that tie it all together.

This enduring urban structure comprises remarkably stable precincts that interact to create the region's familiar yet distinctive features, giving inner Melbourne its special character, authenticity and significance. These consistent architectural, social and cultural patterns make inner Melbourne internationally recognisable, and this identity continues to influence the activities, development and people's perception and enjoyment of the city. These prevailing characteristics include:

¹ How Liveable is Melbourne? Conceptualising and testing urban liveability indicators, Research Paper 3, Badland et al, McCaughey VicHealth Community Wellbeing Unit, February 2015

² Measured through the Mercer Quality of Living Survey and the Economist Intelligence Unit's Liveability Survey

Page 6 of 87

- The fine grain of the inner urban subdivision pattern which provides a highly walkable intricate structure that subtly contrasts with larger scale elements, such as the major park systems and bays;
- Major streets and boulevards which set up the valuable proximities between the city centre, rivers, public parks, streets and activity centres that are essential components of Melbourne's connectivity;
- 'High streets' along local transport spines which support diverse and distinctive strip development with retail, commercial and service activities, providing a framework for coexisting, mixed use economic and social activity and access throughout the region;
- Local streets and laneways that are significant for their varying orientation, scale and complexity on a local basis, and which further subdivide the street blocks, providing more frontages to smaller properties and a finer grain of access routes;
- A diverse architectural legacy comprising both heritage precincts and contemporary urban developments;
- A network of activity centres supported by transport routes that form the focus for more intense activity and greater development density, enabling the 'green suburbs' behind them to retain much of their characteristic streetscapes and scale;
- The expansive parks and gardens which are renowned for their environmental integrity, scale and diversity, landscape character and recreational provision; and
- The waterfronts of Port Phillip Bay and Hobson's Bay and the Yarra River and Maribyrnong River corridors, now treasured for their civic-oriented frontages and recreational assets.³

Inner Melbourne - Planning for the next decade and beyond.

Inner Melbourne's fantastic physical, economic, cultural and social attributes will need to be adapted as the city faces ongoing growth. The city structure, its infrastructure and its people will need to be highly resilient both to the presses of higher urban densities and to changing social, economic and environmental circumstances. For the inner city region to maintain and improve its world-renowned 'liveability, it will be necessary to:

- Deliver supportive social infrastructure for urban growth;
- Direct urban consolidation around transportation networks, and increasing capacity and connections;
- Develop a sustainable public realm that supports more intensively inhabited and mixed-use environments;
- Work together to manage transitions in the regional economy; and
- Ensure that development is undertaken from the perspective of creating great places, with strong identity, local economies and diverse, connected communities;
- Maintain a commitment to preserving and promoting heritage precincts that enrich our lives and attract international and interstate tourists.

By taking actions that are both creative and integrated across the inner Melbourne region, we will be able to preserve, repair and create new urban forms and activities that strengthen inner Melbourne's character, economy and society.

Page | 4 Inner Melbourne Action Plan – April 2016 (Draft Plan for Council Approval)

³ Modified extracts from *Liveable, Walkable Melbourne,* 2006

Page 7 of 87

Table of Contents

Prea	mble	
	Respecting Inner Melbourne's established urban structure and character	
	Inner Melbourne – Planning for the next decade and beyond.	
Table	e of Contents	5
1.0	About IMAP	7
1.1	What is the Inner Melbourne Action Plan (IMAP)?	7
1.2	What area does IMAP cover?	8
2.0	The Metropolitan Policy Context	9
2.1	State Government Policies	9
2.2	The local policy context	12
3.0	Our Challenges – Protecting and enhancing inner Melbourne's liveability	14
4.0	Our Vision	15
5.0	Our Mission	15
5.1	How we will achieve our Mission and Goals	16
6.0	How we would like inner Melbourne to be in ten years' time	17
7.0	Governance	20
7.1	The IMAP implementation framework	
	7.1.1 The IMAP Implementation Committee	
7.2	IMAP Working Groups and Project Teams	
7.3	Selecting future IMAP projects	
7.0	7.3.1 Project Criteria	
	7.3.2 Business case template	25
7. 4	Monitoring and reporting on Liveability Indicators	25
8.0	Our Plan –Goals, Outcomes and Strategies.	27
Goal	1 - A globally significant, strong and diverse economy	30
Goal 2	2 - A connected transport network that provides real travel choices	36
Goal 3	3 - Diverse, vibrant, healthy and inclusive communities	44
Goal 4	4 - Distinctive, high quality neighbourhoods and places	50
Goal	5 - Leadership in achieving environmental sustainability and climate change adaptation	56

Page 8 of 87

List of Figures

Figure 1 page 8 The IMAP Region

Figure 2 page 10 An expanded central city. Source Plan Melbourne

Figure 3 page 12 Councils integrated planning framework

Figure 4 page 21 IMAP governance

Figure 5 page 23 IMAP project selection process

Schedules

Schedule 1 page 61 Monitoring regional outcomes

Glossary

Affordable housing Housing units that are affordable by that section of society

whose income is below the median household income. Includes

public and community housing; social housing

CLUE Census of land use and employment

Community infrastructure Includes facilities and services for healthcare, aged care,

education/ training, passive/active sport and recreation facilities, maternal and childcare, community meeting spaces,

libraries, disability services etc

Creative industry sector Includes architects, arts and culture, design, film and TV, music,

software development and electronic publishing enterprises

ESD Environmental sustainable design

EUA Environmental upgrade agreements

IMAP Implementation Committee The Cities of Melbourne, Port Phillip, Stonnington, Yarra and

Maribyrnong have each set up identically constituted Special Committees in accordance with the Local Government Act 1989

which meet as one committee

Inner Melbourne The area administered by the municipalities of Melbourne, Port

Phillip, Stonnington, Yarra and Maribyrnong

Knowledge city Urban areas that base their ability to create wealth on the

generation and exchange of ideas and the leverage of knowledge networks [City of Melbourne Knowledge Sector

Strategy 2014-18]

RMF Regional management forum

State government The Victorian State Government, its departments and agencies

1.0 About IMAP

1.1 What is the Inner Melbourne Action Plan (IMAP)?

The Inner Melbourne Action Plan (IMAP) is unique in bringing local councils and government stakeholders together to develop and deliver regionally based actions. The municipalities of Melbourne, Port Phillip, Stonnington, Yarra and Maribyrnong are the partner Councils that make up the membership of the IMAP group.

IMAP sets out five goals that the inner Melbourne Councils have collectively agreed need to be realised to:

- improve inner Melbourne's liveability;
- respond to the challenges of rapid growth; and
- ensure Melbourne continues to be an internationally renowned, global city.

IMAP seeks to respond to the long term directions set out in the State Government's Metropolitan Planning Strategy, Plan Melbourne . Whilst IMAP has a particular focus on actions that can be completed within the next 5-10 years, the goals set out in this plan are necessarily ones which will take a longer timeframe to be fully realised.

The first Inner Melbourne Action Plan was adopted by IMAP members in December 2005. Through the structure of the IMAP Implementation Committee, a special committee established under section 86 of the Local Government Act, the five councils have worked together to pursue a range of actions aimed at making Melbourne more liveable.

This new Action Plan was prepared by the IMAP Councils in 2015, following a review of the previous plan and taking into account the significant changes to the social, economic, environmental and policy context that have occurred since IMAP was first created a decade ago, together with consideration of the likely challenges and opportunities facing the region in the coming decades.

The overall vision of this Plan is to make the inner Melbourne region more liveable. This plan sets out a series of outcomes that the IMAP Council believe will need to be achieved in order for this goal to be realised. The plan sets out five goals and twenty-seven strategies all of which are geared towards realising the vision and outcomes. The IMAP Councils will vigorously pursue these strategies over the coming decade, as well as advocating with one voice on common issues facing inner Melbourne.

IMAP principally focuses on regional actions that deliver agreed regional outcomes. Through IMAP, each stakeholder is expected to receive benefits that they could not achieve by acting alone. Elements of the IMAP program will rely on partnerships with the State Government, government agencies or private providers of public services such as public transport companies. This collaborative approach will continue to challenge existing structures of government, administration and resourcing arrangements.

IMAP's partnership approach builds on the existing goodwill between inner Melbourne Councils and other stakeholders who are all collectively working to ensure Melbourne responds positively to the challenges of growth and improving the quality of life for residents, workers and visitors alike.

1.2 What area does IMAP cover?

The IMAP area covers the municipalities of Melbourne, Port Phillip, Yarra, Stonnington and Maribyrnong. It is aligned with the Central Melbourne subregion identified in Plan Melbourne (refer figure 1).

Figure 1 – The IMAP region.



2.0 The Metropolitan Policy Context

2.1 State Government Policies

Melbourne's metropolitan plan (Plan Melbourne) sets out the longer term directions for the future growth of our city. It is a 'whole of government' plan that is intended to set the agenda for the forward planning of all of government programs and services, as well as set priorities for state investment.

Plan Melbourne provides an overarching framework which will be given effect through a variety of means such as:

- Determining state priorities for infrastructure investment (for example the 'Getting On With It' infrastructure program);
- Providing overall direction to all State government departments and agencies for their forward planning and budget prioritisation purposes;
- Providing an overarching spatial framework to guide how all metropolitan planning schemes should facilitate changes on land use and development across the city;
- Providing direction for the use of government owned land and co-ordination of urban renewal programs;
- Establishing sub-regions of Local Government to work with the State to help drive delivery of the plan.

Plan Melbourne foreshadows significant population and economic growth in central Melbourne in the coming decades. It identifies congestion, affordability, accessibility and climate change as amongst the greatest and increasing pressures facing the entire city, especially central Melbourne.

The Central subregion of Melbourne (i.e. the IMAP region) is expected to accommodate *at least one million jobs and one million people* over the next 40 years, and Plan Melbourne emphases the importance of getting the planning of this central region right:

'To ensure Melbourne's expanded central city becomes Australia's largest business centre, we will need to connect, manage and grow the existing and emerging high-density, mixed-use neighbourhoods within the Central Subregion. This subregion warrants a specific approach in order to capture benefits from agglomeration, while at the same time managing the costs of growth.

These neighbourhoods, although clearly distinct from each other and from the central city, form a key part of the Central Subregion and are an essential part of the 'Melbourne experience' for visitors and locals.'⁴

⁴ Page 4, Victorian Government., Plan Melbourne Metropolitan Planning Strategy., 2014

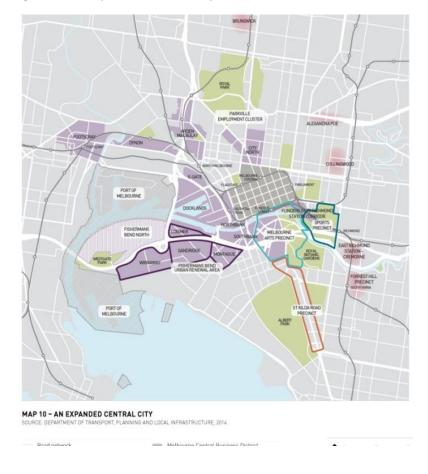
The key elements of Plan Melbourne that have shaped the priorities of the Inner Melbourne Action Plan are set out below:

Delivering jobs and investment

Plan Melbourne supports a concentration of jobs and economic productivity in central Melbourne via expansion of the central city and development of employment nodes in:

- The Parkville national employment cluster;
- A series of health and education precincts,
- The Footscray Metropolitan Activity Centre;
- The Port of Melbourne, and;
- The state-significant Western industrial precinct.

Figure 2 An expanded central city. Source: Plan Melbourne



Housing choice and affordability

Plan Melbourne promotes the following housing outcomes:

- High density housing across an expanded Capital City Zone as well as substantial new housing in urban-renewal precincts, activity centres, employment clusters and near railway stations.
- Improving the quality and amenity of residential apartments;
- Delivering 'world's best' urban renewal;

- Increasing housing choices for older people, families and key workers by facilitating growth in the social housing sector;
- Accelerating investment in affordable housing.

A more connected Melbourne

Plan Melbourne identifies the creation of sufficient commuter capacity on public transport and road networks as a significant challenge for Melbourne's transportation system. It identifies that public transport will continue to be the best means of getting increasing numbers of people to work and other activities in the central city.

The following outcomes are promoted in Plan Melbourne:

- Moving towards a metro-style rail system;
- Improving tram travel times, capacity and reliability;
- Extending the tram network into urban renewal areas;
- Strengthening bus services in and around central Melbourne;
- Maintaining freight and logistics capacity, whilst balancing this with the need to protect local amenity and liveability;
- Supporting walking and cycling in central Melbourne;
- Strategic removal of level crossings;
- Making neighbourhoods pedestrian-friendly;
- Creating a network of high quality cycle links.

Liveable Communities and Neighbourhoods

Plan Melbourne emphasises the quality of our city's buildings, streets and places as essential components of Melbourne's liveability. It promotes:

- Creation of neighbourhoods in which a range of local services may be accessed within 20 minutes of home;
- Creation of more public open spaces, and increased vegetation cover particularly in suburbs that are expected to experience population growth;
- Protection of Melbourne's heritage urban character and waterways;
- Strengthening the City's cultural and architectural identity, including boulevards, cultural and sporting precincts;
- Planning for social infrastructure to meet the needs of growing communities.

Environment and Water

Plan Melbourne seeks to transform Melbourne into a more sustainable city. The following outcomes are promoted in Plan Melbourne:

- The protection and restoration of biodiversity values;
- Protecting the waterways and Port Phillip Bay;
- Integrating whole-of-water-cycle management into urban development;
- Reducing energy consumption and transitioning to clean energy.

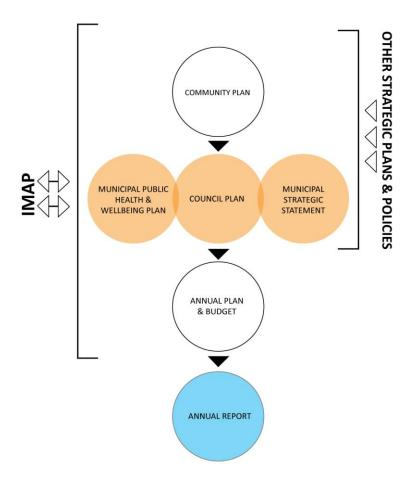
Update

The refresh of Plan Melbourne focuses on climate change, housing affordability and updating Plan Melbourne to reflect current transport commitments and priorities. Plan Melbourne 2016 will reflect these changes.

2.2 The local policy context

Each Council-member of IMAP works within a common integrated planning framework which has the following elements:

Figure 3 Council's integrated planning framework



The Council Plan (including a strategic resources plan)— A four-year plan that sets the outcomes that Council aims to achieve during its electoral term, and the resources that are required to achieve these outcomes.

The Municipal Strategic Statement (MSS)- Part of the municipal planning scheme, the MSS sets the strategic land use planning objectives for the municipality. The MSS must give effect to State planning policy (including Plan Melbourne) and it provides the broad local policy basis for making decisions under a planning scheme. It also provides the strategic basis for the application of zones, overlays and particular provisions in the municipal planning scheme.

Page 15 of 87

The Municipal Public Health and Wellbeing Plan – A municipal plan which outlines action to prevent or minimise public health dangers, as well as to enable people living in the municipality to achieve maximum health and wellbeing.

Other strategic plans and policies – Each council prepares a suite of plans and policies that are specific to a particular service, neighbourhood and/or local priority. These might take the form of a local structure plan, a plan for specific infrastructure (open space or cycling for example) or a specific service plan (youth or aged care for example).

Annual budgets – Each municipality is required to prepare and adopt an annual plan and budget which describes the services, initiatives and major initiatives to be funded including service performance outcome indicators for monitoring performance.

Annual reports: The annual report outlines the council's performance for the year as measured against the council plan and budget.

(*A number of IMAP councils also have a Community Plan which takes an even longer term view of the municipality and its priorities. Such plans describe the community's longer term vision and aspirations and these plans are used to inform priorities in the Council's short and medium term planning and budgeting processes.)

The Inner Melbourne Action Plan sits alongside and complements this local planning framework. These various local plans will inform, and be informed by the activities of IMAP over time. For example, the IMAP program relies upon resources allocated by each Council through its planning and budgeting process, and in turn the outcomes of the IMAP project are given effect through subsequent actions via budget decisions, planning scheme amendments, etc.

3.0 Our Challenges - Protecting and enhancing inner Melbourne's liveability

Managing the impacts of population growth and urban renewal across the Inner Melbourne region will be the single biggest challenge facing inner Melbourne over the coming decades.

Inner Melbourne is expected to accommodate at least one million jobs and one million people over the next 40 years. Managing this growth in a manner that enables our city to function efficiently whilst also protecting and enhancing its liveability will require the following to be addressed:

- Improving the diversity, design and affordability of housing across the region;
- Improving public transport, facilitating walking and cycling, reducing congestion and the impact of freight activities;
- Achieving a thriving, resilient and sustainable economy that is competitive on a global scale.
- Fostering jobs and investment in the knowledge economy and creative industry sectors, and in activity centres outside the CBD;
- Promoting Melbourne's tertiary sector to overseas students;
- Encouraging visitors to the region;
- Increasing the provision of health, education and community infrastructure to meet future demand;
- Enhancing quality of life and wellbeing of residents and workers in inner Melbourne via means such as community support programs, sport and recreation, arts and culture;
- Planning for diverse and changing community needs including young adults, older residents, people from culturally and linguistically diverse backgrounds, etc.;
- Protecting, enhancing and funding improvements to open spaces and the public realm;
- Tackling environmental sustainability and climate change adaptation.

4.0 Our Vision

Inner Melbourne will continue to improve its internationally-renowned liveability whilst responding to the challenges of rapid growth. This will be achieved by promoting the following goals:

- A globally significant, strong and diverse economy;
- A connected transport network that provides real travel choices;
- Diverse, vibrant, healthy and inclusive communities;
- Distinctive, high quality neighbourhoods and places;
- Leadership in achieving environmental sustainability and climate change adaptation.

5.0 Our Mission

The IMAP Implementation Committee and their respective Councils will pursue the following mission to achieve IMAP's vision and goals:

- We will have one voice in respect to our shared priorities and projects.
- We will pursue projects of regional scale and significance.
- We will undertake research and development on issues facing our region.
- We will share resources.

5.1 How we will achieve our Mission and Goals

The IMAP Councils have a clear vision and goals that we want to achieve for inner Melbourne to both respond to growth challenges and enhance the social economic and environmental wellbeing of the inner Melbourne community. We will achieve this mission and goals by working together and with others.

We will **advocate** for a range of actions including:

- Developing progressive urban renewal strategies that address the liveability outcomes set out in this plan;
- Enhancing the transport system so that it meets the access and mobility needs of residents, workers and visitors;
- Improving a range of State and Federal government policies, legislation, funding, programs and services.

We will collaborate to **deliver strategies**, **policies and regional scale projects** that benefit inner Melbourne. By working together and with others, the IMAP Councils can bring together considerable collective expertise to undertake projects that benefit the whole of inner Melbourne in an efficient and cost-effective way. This will occur in a number of ways, including:

- Preparing regional plans on capital investment issues that cross municipal boundaries for example community and recreational services, wayfinding, walking, cycling, public transport, waterways, open space networks, etc.;
- Establishing common planning and design standards for a range of land use, transport, community, economic and environmental issues. This will be particularly important in relation to ensuring that the potential benefits of urban renewal are achieved;
- Creating pilot projects to test new ideas and ways of doing things –trying new ideas and sharing our knowledge.

We will **undertake research and development** initiatives and gather data that will improve how we understand, plan, and manage the inner city. We will partner with State and Federal Government, Universities and other research organisations in this pursuit. This work will challenge current practices as well as create efficiencies and reduce duplication across organisations. It will also enable new ideas and initiatives to be incubated, to the benefit of not only inner Melbourne but other - Councils and regions.

We will **share resources**. This will occur in a number of ways, including:

- Creating common research platforms, 'think tanks', data sets and monitoring programs for a
 range of economic, social and environmental indicators. This could range from extending the
 Census of Land use and Employment (CLUE) through to data capture on issues such as
 environmental trends, housing and homelessness; and combining to monitor community
 opinion, etc.;
- Identifying regional delivery models that could be utilised by the partner Councils
- Exploring opportunities for IMAP Councils to improve efficiency and reduce duplication through sharing staff, systems, facilities, programs and services.

[Page intentionally left blank]

6.0 How we would like Inner Melbourne to be in ten years' time

The IMAP Councils will pursue strategies which contribute towards improving the liveability of inner Melbourne over the coming decade. We will strive to help realise the following outcomes for inner Melbourne:

GOAL 1

A globally significant, strong and diverse economy.

Inner Melbourne has a growing 'knowledge economy' sector which is of international significance.

(Refer Strategy 1.1)

A series of distinct and specialist economic clusters operate across inner Melbourne making a significant contribution to the nation's GDP and intellectual capital.

(Refer Strategy 1.2)

Inner Melbourne is internationally recognised as one of the world's best tourism and major events destinations

(Refer Strategy 1.3 and 1.4)

GOAL 2

A connected transport network that provides real travel choices.

Growth in Inner Melbourne is supported by the delivery of transport infrastructure that increases accessibility, supports sustainable travel behaviour and is integrated with urban development.

(Refer Strategy 2.1)

The public transport network is modernised and integrated together to maximise people's ability to access opportunities across Inner Melbourne.

(Refer Strategy 2.2)

Inner Melbourne is an internationally renowned cycling and walking region that is well connected by a network of convenient, comfortable, safe and direct walking and bike riding routes.

(Refer Strategy 2.3 and 2.4)

The impact of through traffic on Inner Melbourne's road network has been substantially reduced.

(Refer Strategy 2.5 and 2.6)

Freight movements are confined to a discrete network of routes which accommodates growing freight needs without the need to travel on the broader road-based transport network, particularly residential neighbourhoods.

(Refer Strategy 2.7)

GOAL 3

Diverse, vibrant, healthy and inclusive communities.

The supply of affordable housing has increased substantially in inner Melbourne.

(Refer Strategy 3.1)

Apartments and all new and refurbished homes in inner Melbourne offer high quality, environmentally sustainable and diverse housing options.

(Refer Strategy 3.2)

Community infrastructure, open space, regional sporting and recreation facilities and services have been substantially enhanced and developed to meet the needs of a rapidly growing resident and working population.

(Refer Strategy 3.3, 3.4 and 3.5)

Residents, workers and visitors in inner Melbourne report a strong sense of safety, health, social and local connection and inclusion.

(Refer Strategy 3.6)

GOAL 4

Distinctive, high quality neighbourhoods and places.

Inner Melbourne enjoys an enhanced, integrated, high quality public space network that builds on the region's open space legacy, creates social connections and access to nature and serves the growing population.

(Refer Strategy 4.1)

Inner Melbourne's enhanced network of park, public spaces and streets provide an essential element of the inner city's sustainability and liveability.

(Refer Strategy 4.2)

New urban development across inner Melbourne sets benchmarks for its design quality, innovation, contribution to the public realm and high standard of amenity that are internationally recognised.

(Refer Strategy 4.3.and 4.4)

Inner Melbourne's major public spaces and waterfront destinations project a positive and distinctive image of inner Melbourne, are well designed to accommodate significant visitation and major events and are well served by transport infrastructure that connects them into the city.

(Refer Strategy 4.5)

Inner Melbourne's existing heritage fabric and distinctive precincts have been protected and enhanced to contribute to a strong sense of place and identity for the region.

(Refer Strategy 4.3, 4.4 and 4.5)

GOAL 5

Leadership in achieving environmental sustainability and climate change adaptation.

Inner Melbourne is a 'water sensitive' city with substantial reduction in potable water consumption and substantially improved quality of water entering our waterways.

(Refer Strategy 5.1 and 5.2)

Inner Melbourne is a national leader in achieving greenhouse gas emission reductions, with average emissions across the region reduced each year.

(Refer Strategy 5.3 and 5.4)

The inner Melbourne community is resilient to the impacts of climate change.

(Refer Strategy 5.5)

7.0 Governance

7.1 The IMAP implementation framework

Implementation of IMAP is overseen by a special purpose 'IMAP Implementation Committee⁵', supported by an Executive Forum, working groups and project teams. The focus of this Committee is to oversee the implementation of the IMAP, so that the five member-councils can effectively collaborate to pursue agreed goals and outcomes. This model will result in a sharing of leadership, expertise and resources, as well as significantly reducing duplication of effort across the region.

7.1.1 The IMAP Implementation Committee

The Committee meets regularly to provide a coordinated decision-making process to facilitate the implementation of IMAP. The Committee comprises an elected member and senior executive from each of the 5 Councils. It provides:

- Regional decision-making necessary to implement agreed IMAP actions, which is binding on the member Councils; and
- Impetus for the coordination and commitment of all partner organisations; and
- Prioritisation, review, budgeting and approval of actions that relate to the Goals and Strategies in IMAP.

The IMAP Implementation Committee has established a rolling three year program of actions (i.e. the IMAP Implementation Plan) which it reviews annually.

Information on IMAP Councils' annual funding contributions and staff resourcing requirements for specific IMAP working groups and project teams will be provided to the IMAP Councils for inclusion in Council Annual Plans. This is to ensure the IMAP Councils make provision for this work in their staff work programs and budgets. It also ensures that expenditure is monitored and reported through Annual Reports.

7.1.2 The IMAP Executive Forum

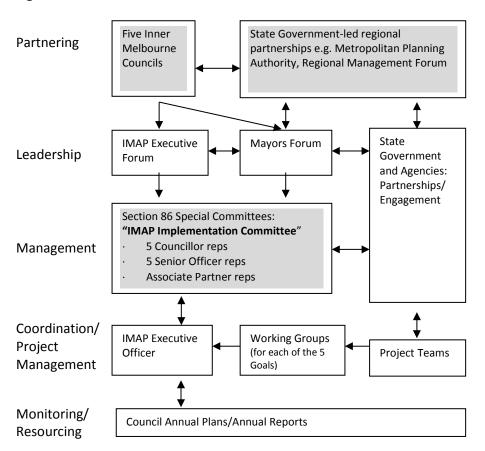
The Executive Forum is made up of senior executives from each of the IMAP Councils. The role of the Executive Forum is to assist the Committee through determining the annual priorities program; overseeing project financing and project review and any governance matters as required.

⁵ The Cities of Melbourne, Port Phillip, Stonnington, Yarra and Maribyrnong have each set up identically constituted special committees, in accordance with the Local Government Act 1989.

Page | **20** Inner Melbourne Action Plan – April 2016 (*Draft Plan for Council Approval*)

This implementation framework is summarised by the diagram below.

Figure 4 IMAP Governance



7.2 IMAP Working Groups and Project Teams

Working Groups will be established for each of the five goals of the IMAP vision to oversee their progressive implementation.

These Working Groups will be the caretakers of each goal in the IMAP plan, and they will be responsible for:

- Providing peer/technical support to the IMAP Implementation Committee in developing and delivering IMAP actions.
- Identifying and prioritising potential projects and/or actions for consideration by the IMAP
 Implementation Committee. This will include preparation of business cases for specific
 projects and/or actions for consideration by the IMAP Executive Forum and the IMAP
 Implementation Committee. Each business case will be assessed against the project criteria
 set out in this Plan (refer overleaf).
- Delivering projects and actions agreed to by the IMAP Implementation Committee as part of its annual business plan and rolling 3 year plan.
- Forming smaller Project Teams to enable greater focus on specific projects and actions, identifying and exploiting potential external partnerships, funding opportunities etc. that might arise from time to time that might be capitalised upon in the pursuit of the IMAP vision and goals.
- Establishing working partnerships with external agencies as agreed by the IMAP Implementation Committee as part of its endorsement of the business plan.
- Preparing annual (and "as required") reports on progress towards realising the goal and its associated strategies;

The ongoing involvement and oversight by a Working Group of experts from across the IMAP councils, addressing a particular goal, has proven to be an effective approach under the previous IMAP. It ensures relevant and innovative projects can be identified over time within the broad parameters provided by the IMAP goals and strategies. This enables the plan to remain current and provides flexibility while still addressing IMAP's priorities.

This approach will be adopted across all Goals in this plan. The strategies contained in this plan reflect a number of ideas that have been suggested for future IMAP work. The development of detailed actions to implement these strategies will be the responsibility of each Working Group.

7.3 Selecting future IMAP projects

7.3.1 Project Criteria

The IMAP Implementation Committee will prepare an annual action plan each year as part of its rolling Three Year Implementation Program. This plan will be endorsed by the Committee in November of the preceding year, so that the budget and resource implications of the plan can be considered by each member Council (and by external funding parties) as part of their own business planning and budgeting process.

Figure 5 IMAP Project Selection Process

IMAP PROJECT SELECTION PROCESS D М Start of FY Project reviewed Agreed IMAP Councils Included in Projects submit project by IMAP projects Council Plans, commence Executive Forum proposals approved Annual Plans Proposals respond to Projects are IMAP mission recognised as statement, role of IMAP and criteria Council Plan projects Proposals are submitted annually and are coordinated with Council Plans resulting in a more dynamic and responsive IMAP

Each IMAP working group will submit business cases for proposed IMAP projects and actions for consideration by the IMAP Executive Forum and IMAP Implementation Committee. Each business case will be assessed against the following *project criteria*:

PROJECT CRITERIA

ALIGNMENT

Alignment with the IMAP vision -

- Will the strategy/action demonstrably enhance the liveability of inner Melbourne by delivering the defined outcomes?
- Does the strategy/action align with potential programs and/or funding opportunities within the state or federal government, or elsewhere?

Regional benefit -

- Will the strategy/action's benefits accrue to a broader region (i.e. more than just one local authority)?
- Is there sufficient agreement amongst the IMAP members to undertake the strategy/action?

DELIVERABILITY

Shared resources -

• Are there opportunities for resource sharing and/or economies of scale?

Innovation and Leadership-

- Does the strategy/action present opportunities to find new or better ways to address issues/challenges facing inner Melbourne?
- Does the strategy/action advance broader community understanding about making cities more liveable?

Focus on results -

• Can the expected results of the strategy/action be clearly defined?

Timeliness -

• Can the desired result be achieved within a 5-10 year period?

VALUE

Effectiveness -

Do the expected outcomes warrant the expected investment of time and resources?

Value add -

- Does the strategy/action overlap or duplicate other strategies/actions being undertaken elsewhere?
- Can the strategies/actions be incorporated into each Council's Annual Plan

7.3.2 Business case template

A standard **business case template** will be used for proposing IMAP projects, and it will address the following:

- Alignment with IMAP Strategy;
- Investment logic analysis (e.g. what are the problems, benefits, potential strategic responses and solutions)
- Project scope, cost & timeframe;
- Funding sources;
- Sponsor organisation & potential partners;
- Assessment against IMAP project criteria;
- Recommendation.

7. 4 Monitoring and reporting on Liveability Indicators.

The IMAP outcomes, strategies and associated programs will be monitored and reported to the IMAP Implementation Committee on an annual basis.

IMAP will work with the State Government to develop and collate data against a set of 'liveability' indicators in order to be able to measure progress towards the achievement of the IMAP Vision and outcomes.

These measures will be selected to enable monitoring and evaluating community wellbeing and liveability, with a view to the measures helping to inform service delivery within the Inner Melbourne region.

In addition to utilising the measures of 'liveability' in the Inner Melbourne's Liveability – Regional Outcomes Framework, community-based outcome indicators will also be used to monitor progress towards achieving the Inner Melbourne Action Plan outcomes. (Refer Schedule 1)

[Page intentionally left blank]

8.0 Our Plan - Goals, Outcomes and Strategies

[Page intentionally left blank]

ECONOMY

Goal 1 - A globally significant, strong and diverse economy.

The context

Inner Melbourne makes a major contribution to the Victorian and national economy, becoming the most economically vibrant and valuable area in Australia after Sydney's CBD. It is a hub for national and global industry and a destination for tourists and residents of Victoria alike. The Inner Melbourne region has the largest share of the Victorian economy at 35%.

Inner Melbourne is forecast to have the highest rate of employment growth in Victoria. Employment in inner Melbourne almost doubled between 1991 and 2011, accommodating 48% of jobs growth over the period, while at the same time contributing 8% of population growth. Much of this growth has been focussed in the City of Melbourne. Employment has clustered in the Central Business District to take advantage of the benefits of agglomeration but, increasingly, is spreading outwards into urban renewal areas beyond the Hoddle grid. Employment in inner Melbourne represents 25% of Victoria and is expected to increase to 27% by 2046.

Melbourne's GDP is increasingly generated by financial and insurance services, professional and technical services. Inner Melbourne also has recognised strengths in fields such as advanced manufacturing, biotechnology, creative industries, event management, healthcare, higher education, information communication, technology and sustainability⁸. Inner Melbourne possesses many of the key infrastructure and organisations that characterise a 'knowledge city'⁹ with the support of appropriate secondary industries and services to enable it to function and develop. This includes seven universities located within the inner region, together with a range of specialist research facilities.

Melbourne is developing a global reputation as a knowledge city. Promoting and strengthening this knowledge sector will benefit the whole of the Melbourne and Victorian economy and see more people attracted to working and living in inner Melbourne, leading to the growth of existing businesses and the creation of new ones. Some precincts in inner Melbourne are already well established with a specialist 'knowledge economy' focus (Parkville and Carlton for instance) and others are emerging (Fisherman's Bend, Arden Macaulay, Cremorne and others). These locations will be the focus for urban renewal and economic development over coming decades.

Inner Melbourne's already strong 'creative industry' sector includes architecture, arts and culture, design, film and television, music, software development and electronic publishing enterprises. A wide variety of creative industries and urban manufacturing businesses have successfully established in inner Melbourne. These enterprises not only support local artists, niche producers, service providers and entrepreneurs, but they showcase inner Melbourne and the business opportunities available here. The existence of these enterprises is an important source of employment and

⁶ Current and Future State of Victoria: a macro perspective. Advice to Infrastructure Victoria. Deloitte 2016

⁷ Current and Future State of Victoria: a spatial perspective. Advice to Infrastructure Victoria. SGS Economics & Planning 2016

⁸ ACIL Tasman., City of Melbourne knowledge sector study – final report., February 2013

⁹ The City of Melbourne's Knowledge City Strategy defines knowledge cities as 'urban areas that base their ability to create wealth on the generation and exchange of ideas and the leveraging of knowledge networks. They are cities in which both the private and public sectors value and nurture knowledge, invest in supporting knowledge dissemination and discovery (i.e. learning and innovation) and harness knowledge to create products and services that add value and contribute to prosperity' (Page 4, City of Melbourne., Knowledge City Strategy., 2014-18).

competitive strength for Victoria. The creative industries sector requires nurturing and support in order to continue to thrive in inner Melbourne.

Inner Melbourne is a major destination for tourists and visitors. The tourism industry contributes significantly to the Victorian economy, as well as providing employment opportunities and contributing to the region's cultural vibrancy. International visitors cite inner Melbourne as one of the top ten tourist destinations in the world because of its evolving calendar of world-class events and attractions, ease of access, atmosphere and culture. Nearly one-fifth of all Victorians employed in the tourism industry work in inner Melbourne, and in 2006, four out of every ten tourist dollars in Victoria were spent in inner Melbourne.

The retail and hospitality sector makes a substantial contribution to Melbourne's reputation as a vibrant, richly diverse and welcoming city. These sectors alone comprised 10% of the City of Melbourne's \$86.7 billion economy in 2012.

The urban form of inner Melbourne already has many of the attributes that attract tourists as well as knowledge workers and 'the creative class'; a vibrant and diverse street life; compact, distinctive and authentic neighbourhoods with a diversity of buildings; a finely meshed street pattern; diverse retail precincts and pedestrian-friendly public spaces. Melbourne's historic buildings and urban environment is a key factor in its attractiveness to visitors and to its cultural and creative vitality. It has evolved into one of Australia's cultural hotspots because of its distinctive architecture, as well as its art, restaurants, bars and music scene.

How we would like Inner Melbourne to be in ten years' time

Inner Melbourne has a growing 'knowledge economy' sector which is of international significance.

Inner Melbourne's share of the nation's knowledge economy jobs and businesses has grown and is of national and international significance. It will have recognisable strengths in the 'creative industry' sector, including advertising, architecture, arts, design, film and television, music, software development and electronic publishing.

(Refer Strategy 1.1)

A series of distinct and specialist economic clusters operate across inner Melbourne making a significant contribution to the nation's GDP and intellectual capital.

Inner Melbourne has a series of specialist economic clusters, with a focus on industry sectors such as health, education, medical research, freight and logistics, tourism and retail, creative industries, urban manufacturing, finance and commerce.

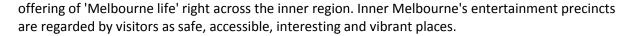
Each of the distinct specialist economic precincts in inner Melbourne is prosperous and growing by capitalising on the competitive strengths of its location and workforce.

(Refer Strategy 1.2)

Inner Melbourne is internationally recognised as one of the world's best tourism and major events destinations.

Inner Melbourne offers a series of diverse and well-connected shopping and entertainment precincts that are world-renowned for their quality and vitality. The region produces a world-class events calendar which provides residents and visitors with opportunities to experience an expansive

Page 34 of 87



(Refer Strategy 1.3 and 1.4)

Strategies to achieve this goal.

Strategy 1.1 We will work with others to foster growth in job rich 'knowledge economy' and creative industry sectors in inner Melbourne.

The following industry sectors will be a focus for research, promotion and development:

- advanced manufacturing;
- biotechnology;
- creative industries;
- international education*, research and science;
- medical technologies and pharmaceuticals*;
- financial and professional services*;
- information and communication technology;
- retail
- visitor economy and entertainment.
 (*Also identified by the Victorian Government's Future Industries Sector Strategies and Sector Growth Program)
- **Strategy 1.2** We will work with others to promote public and private sector investment in a range of specialist economic clusters across Inner Melbourne.

The following locations will be a focus for promotion and development:

- Parkville, Carlton, Victoria St (Fitzroy) Health research, international education, medical technologies and pharmaceuticals;
- Fishermans Bend, Footscray, Cremorne, South Melbourne, Gipps St Creative industries and urban manufacturing
- Arden-Macaulay, Fisherman's Bend Advanced manufacturing
- Tottenham, other Manufacturing;
- Port of Melbourne Freight and logistics;
- CBD, activity centres, other Visitor economy and retail;
- CBD, Docklands, St Kilda Road, Fishermans Bend Finance and professional services.

We will undertake planning and development in each precinct so that it has the physical and social infrastructure necessary to support existing and emerging business clusters. Improving the quality transport choices and creating a high standard of urban amenity will be a priority in most of these locations.

Opportunities include:

- Delivery of a joint regional program of key note speakers and networking events which build on Melbourne's brand as a knowledge city.
- Investigating mechanisms to prevent residential development from replacing commercial activity in mixed use and renewal areas and ensure affordable spaces for incubators, micro and start up businesses.

- Working with the State Government's Regional Management Forum on alignment of sector policies, as proposed in the 'Integrated Delivery Model' project
- **Strategy 1.3** We will work with others to market inner Melbourne as a world-class tourism destination, and promote visitation across the region.

Opportunities include:

- Strengthening IMAP's existing partnership with tourism organisations to promote the region;
- Raising the profile of inner Melbourne's Tourism and its economic contribution and potential for the State;
- Leveraging visitation from major events;
- Increase advance marketing of inner Melbourne internationally;
- Leveraging Melbourne's global reputation as a knowledge city;
- Supporting the visitor experience of authentic destinations, places of historical significance and opportunities to 'live like a local'.
- **Strategy 1.4** We will work to ensure that Inner Melbourne's activity centres and entertainment precincts are regarded by visitors as safe, accessible and vibrant places.

Opportunities include:

- Creating an annual calendar of events across the region that attracts higher visitation to entertainment precincts across the year;
- Working with businesses, residents and police to improve the safety (and perceptions of safety) within entertainment precincts;
- Working with public transport operators to improve late-night public transport choices within entertainment precincts;
- Undertake research into the future of retailing (particularly high street retailing) and develop programs with local business to improve the retail performance of inner city activity centres;
- Improving visitor information and way-finding to and within precincts.

TRANSPORT

Goal 2 - A connected transport network that provides real travel choices.

The context

The IMAP region forms an integral part of the Melbourne transport network; it comprises not only a major point of trip origin and destination but it also accommodates significant through movements of traffic, public transport and freight.

The community's travel patterns and choice of mode to and from inner Melbourne have changed significantly over the past decade. As Melbourne's overall population has grown significantly, so too has the number of jobs and activities in central Melbourne. This growth in population and jobs has resulted in a significant increase in road congestion and demand on public transport services. These trends, combined with factors such as increases in fuel prices has led to significant travel behaviour changes, with many more people now seeking alternative travel options to the private motor car, including public transport, walking, cycling, carshare, etc.

The public transport system in inner Melbourne has undergone significant growth in patronage in the past decade. There was an unprecedented 70% growth in train patronage across the Melbourne metropolitan area during 2002-2012. Whilst some investment in new transport infrastructure has occurred over this time, the growth in demand has generally outpaced the capacity of the public transport system.

This growth trend is expected to continue - transport modelling undertaken by Public Transport Victoria (PTV) shows that overall public transport boardings are expected to increase strongly over the next two decades, with weekday patronage more than doubling from 1.8 million to 3.8 million. Average weekday boardings on metropolitan trains are expected to more than double to 1.7 million by 2031, while tram and bus boardings will both be near one million per day by 2031. Annual patronage across all public transport options is forecast to grow from 517 million passengers in 2010-11 to more than one billion passengers in 2031 (Public Transport Victoria, 2012).

Inner Melbourne's transport system will need to be planned as a single system performing multiple tasks rather than as separate transport modes. The focus for transport planning will need to be on integration of modes, recognising the critical role the transport system plays in meeting the social, economic and environmental needs of a rapidly growing city.

There is a pressing need to plan for significant improvements to capacity within the IMAP region and across Melbourne while strengthening the network as a whole to meet the overall growth in demand. Significant challenges lie ahead if the transport network is to meet the current and future travel needs of a rapidly growing inner city and to service the city's future urban renewal areas, such as Fishermans Bend, E-Gate, Southbank, Docklands, City North and Arden-Macaulay, St Kilda Road, South Yarra, Footscray and links to the airports and inner west.

In planning the broader transport network and infrastructure to meet the future growth demands within the region, it is important that the IMAP councils also respond at the local level to accommodate the needs of neighbourhoods and the existing community in relation to:

- local accessibility, safety and amenity;
- making best use of existing infrastructure;

- improving opportunities for reverse trips at peak periods;
- improving linkages between modes and encouraging off peak trips;
- cycling and walking to 'live, work and shop local'.

How we would like Inner Melbourne to be in ten years' time

Growth in Inner Melbourne is supported by the delivery of transport infrastructure that increases accessibility, supports sustainable travel behaviour and is integrated with urban development.

All residential, employment and visitor precincts across inner Melbourne are within walking distance of quality public transport services. Walking and cycling networks across inner Melbourne have been substantially upgraded. All of the major destinations in inner Melbourne (including the CBD, activity centres, employment, health and education precincts) are well connected to one another and to residential areas by public transport, walking and cycling routes.

Future urban development has been concentrated in locations that are well supported by public transport. The development densities and mix of land uses in these locations mean that a high proportion of trips can be made by walking, cycling or local public transport services rather than by private motor vehicle. The delivery of new transport infrastructure has been sequenced to catalyse development in urban renewal areas.

This has made it much easier for people to get to and around inner Melbourne, to the extent that residents, workers and visitors in inner Melbourne no longer need access to a private motor vehicle to go about their daily activities. Residents, workers and visitors now prefer to travel by public transport, walking or cycling; as a result there has been a 20% growth in the share of trips now made by these modes since 2015.

As a result of these improvements, travelling between major destinations across inner Melbourne by public transport, cycling and walking are realistic choices - they are safe, efficient, convenient and comfortable for users.

(Refer Strategy 2.1)

The public transport network is modernised and integrated together to maximise people's ability to access opportunities across Inner Melbourne.

There has been a significant investment in new public transport infrastructure in inner Melbourne, and the frequency of services has been increased to the point that users can now 'turn up and go'.

The land-use development system has been revised so it is intrinsically linked to a future Transport Planning system, such that development is deferred until transport infrastructure is available.

(Refer Strategy 2.2)

Inner Melbourne is an internationally renowned cycling and walking region that is well connected by a network of convenient, comfortable, safe and direct walking and bike riding routes.

Cycling and walking infrastructure has been substantially improved and many more people incorporate walking and cycling into their daily travel. Increases in the mode share for cycling and

Page 40 of 87

walking is reflected in decreases in car usage. Cycling routes along inner Melbourne's busiest transport routes are protected from car lanes, are safe and well lit.

(Refer Strategy 2.3 and 2.4)

The impact of through traffic on Inner Melbourne's road network has been substantially reduced.

The use of road-space in the CBD, activity centres and the major tourism, education, health and employment precincts gives priority to public transport, walking and cycling. These places now have much higher local amenity and are very accessible by public transport, walking and cycling. The conversion of road space for through traffic in these locations means that traffic congestion still exists, but with a broader range of travel choices available to community, there is less reliance on these car travel routes as through traffic routes to other locations.

(Refer Strategy 2.5 and 2.6)

Freight movements are confined to a discrete network of routes which accommodate growing freight needs without the need to travel on the broader road-based transport network, particularly residential neighbourhoods.

Upgrades at the Port of Melbourne (including Webb Dock and Swanson Dock upgrades) have resulted in the Port of Melbourne's container trade increasing by over one million containers per annum. New road links now directly connect Webb Dock to the West Gate Freeway and beyond.

The freight task across inner Melbourne (both to and from the Port, the CBD and other business precincts) has been managed in such a way that freight movement is handled efficiently without the need for freight traffic to travel through residential neighbourhoods. Priority freight routes have been identified and upgrades have been made to ensure that they provide efficient access to the Port and the surrounding freeway and arterial road network. The amenity and safety of residential areas across inner Melbourne is no longer compromised by freight traffic because key freight routes have been allocated with curfews and/or land use buffers where necessary.

Air quality in Inner Melbourne has significantly improved with the introduction of a Clean Truck Program and higher air quality standards introduced by the Federal Government's National Clean Air Program in 2016. Noise levels in Inner Melbourne associated with through truck traffic has been significantly reduced with the introduction of mandatory vehicle noise compliance standards.

(Refer Strategy 2.7)

Strategies to achieve this goal

Strategy 2.1 We will work with others to ensure that all activity centres, urban renewal precincts, employment and tourism nodes are supported by excellent walking, bike riding, public transport and night time travel options as part of an integrated and connected regional transport network.

Opportunities include:

- Supporting design and delivery of critical new city-shaping transport infrastructure across the region
- Developing integrated access plans for activity centres, urban renewal precincts and employment and tourist nodes (as part of any structure and precinct plans)
- Improving access to the walking and cycling networks of neighbouring municipalities.
- Improving interchanges between public transport and walking and bike riding at transport nodes
- Undertaking research on development in the region and the impact of building design, car, motorbike and bike parking rates, end of trip facilities etc. - on mode share and trip generation.
- **Strategy 2.2** We will advocate for improved accessibility, frequency, capacity and connectivity of public transport across Inner Melbourne.

Opportunities include:

- Supporting improvements to on-road public transport frequency and speed, including upgrades to stops to provide level access as well as separation of trams and bus services from car traffic on particular routes/corridors
- Advocating for 24-hour public transport services
- Advocating for greater investment in the delivery of E-Class tram fleet and bus routes to increase the carrying capacity of tram routes
- Improving central Melbourne's public transport connections to Melbourne Airport
- Extending existing tram lines and other public transport services in urban renewal precincts and other locations
- Working with the State government to capitalise on the legacy of the Melbourne Metro Rail stations to realise opportunities for place-making and enhanced walking and bike riding connections.
- **Strategy 2.3** We will make Inner Melbourne a 'cycling friendly' region by creating a continuous network of on and off road cycling routes.

- Developing a business case for the design and implementation of the complete central sub-region cycling network
- Improving connectivity and quality of cycling and walking networks in the inner west, inner south and inner southeast.
- **Strategy 2.4** We will make inner Melbourne a great place for walking by substantially improving amenity, wayfinding, safety and connectivity along key routes across the region.

Opportunities include:

- Implementing a regional wayfinding visitor signage suite and style guide
- Collaborating with state government to develop a single base map for wayfinding signs
- Implementing the Greenlight for Pedestrians Program at a regional scale, making it easier and safer to cross busy intersections
- Developing recommendations for inclusion within VicRoads traffic engineering guidelines and practice notes on optimising signal operation to make it easier and safer for pedestrians to cross declared road intersections.
- **Strategy 2.5** We will work with others to reduce the impact of through traffic across Inner Melbourne particularly through the CBD, activity centres and major tourism, education, health and employment precincts.

Opportunities include:

- Reducing the number and duplication of parallel roads and streets identified within the State government's Principal Traffic Flow Network
- Advocating for greater investment in public transport in outer suburbs, to ensure that such services meet demand associated with population growth in these locations.
- Exploring and promoting the trial of new transport demand management measures.
- Creating behaviour change and promotional programs which create a shift in people's travel choices for walking and cycling and public transport travel. This includes promotion of buses and cycling as a travel choice, and provision of cyclist safety education and cycle time information.
- **Strategy 2.6** We will advocate for re-prioritised road space which allocates and gives priority to walking, bike riding, car share parking spaces and public transport on selected regional and local roads across inner Melbourne.

Opportunities include:

- Developing prioritised road space strategies in conjunction with the state government
- Promoting a consistent approach to the expansion of car share opportunities to reduce car ownership and car travel
- Undertaking shared travel behaviour change programs and research on pedestrian / bike safety with the focus of prevention through better design.
- Strategy 2.7 We will work with others to delineate a priority freight network between ports and destinations to meet the needs of the increased freight task which does not require travel through residential neighbourhoods

- Removing all through truck traffic on local roads in residential areas
- Minimising freight transport through the inner city particularly during peak hours
- Restricting large trucks to the Arterial Road network

Page 43 of 87

- Advocating to get through freight onto the freeways and highways, through inner city connectivity
- Advocating for all diesel freight trains to be retrofitted with electric capability
- Working with port operators, freight companies and the State government to investigate significant air and noise quality issues around the Port of Melbourne.

COMMUNITIES

Goal 3 - Diverse, vibrant, healthy and inclusive communities.

The context

The population of Melbourne's central subregion is forecast to increase by as much as 60% over the period 2014-2031. The existing population of 485,000 people is expected to grow to 765,000 people over this time period, and circa 145,000 new dwellings will be required to meet this growth.

The vast majority of this housing will be in the form of apartments located in the expanded inner city and designated urban renewal areas. Meeting this future housing demand presents many challenges. The cost of renting or purchasing housing in inner Melbourne is already unaffordable for a large percent of people wishing to work, study and live in the region.

The supply of affordable housing stock (including public and community housing) in the inner region needs to be improved if Melbourne is to avoid the emerging scenario where people and key workers on lower incomes can only afford to live in outer Melbourne, and are forced to commute long distances to access employment, education and other services.

Future housing in inner Melbourne must be:

- Located to be accessible to public transport services and jobs;
- Affordable for a cross section of the community to access;
- Diverse enough to meet the needs of different household types (singles, couples, group households, families, elderly, disabled etc.), and;
- Designed to provide a high standard of internal amenity and achieve minimum environmental standards.

The current and future population of inner Melbourne will require access to a wide range of health, education and community services. Responding to this demand will not be the responsibility of any one agency, organisation, or level of government. Meeting the community needs for social infrastructure will require greater research coordination, and partnership between each level of government, their agencies, developers and the private sector to facilitate unmet need and alleviate pressure on existing services and infrastructure.

Community infrastructure requirements are expected to include:

- Hospitals and health centres
- Aged care services and facilities
- Primary and secondary schools, as well as other learning and training spaces
- Aguatic facilities, sport & recreation facilities and spaces that facilitate recreation;
- Community meeting spaces
- Child care, maternal and child health services
- Libraries, arts and culture venues
- Youth spaces
- Disability services
- Neighbourhood houses

• Parklands, playgrounds and community gardens

The demand for local community infrastructure in Inner Melbourne is not solely driven by the resident population. A very significant worker and visitor population also has a need for access to services such as childcare, health services, and open space and recreation facilities. In addition, Victoria's major hospital and sporting facilities, which serve the whole region, are located in the central city. Funding models need to take into account these unique service characteristics.

Delivering community infrastructure in inner Melbourne can be far more expensive than in other settings due to the cost of both land and development, and funding maintenance and renewal of legacy infrastructure. Land is not always available in suitable locations or at the time it is required. While inner Melbourne benefits from communities that have built up an infrastructure base over many decades, through both public and private provision, elements that impact on costs include community expectations for higher quality, new technologies, evolving legislative requirements and the demand for best practice in facility design and construction. For these reasons, it is necessary to consider different models of supplying such services.

The following approaches will need to be taken to funding the delivery of new infrastructure and services:

- Making more efficient use of existing facilities, including improving existing state and local infrastructure, as well as accessing surplus or underutilised government land;
- Delivering new community facilities in the expanded central city, urban renewal areas and other areas of population growth;
- Encouraging co-location and shared use of complementary facilities;
- Opening up new funding sources, including 'shared beneficiaries' funding models and
 reforming development contributions. As planning schemes open up new opportunities for
 more intensive forms of urban development, there is a need to ensure that such
 redevelopments make a fair contribution to the associated cost of delivering new
 community services and facilities.

The forecast significant growth in residents, workers and visitors will place many social pressures on our city, and a particular focus is needed on creating healthy and inclusive communities across inner Melbourne. Issues such as violence, public safety, homelessness and substance abuse all need to be actively addressed as the city grows and becomes more intensively occupied.

How we would like Inner Melbourne to be in ten years' time

The supply of affordable housing has increased substantially in inner Melbourne.

There has been an overall improvement in the affordability of housing in inner Melbourne. Development in the nominated urban renewal areas is delivering new affordable and social housing stock as a result of new planning requirements and incentives. The supply of social housing in inner Melbourne has increased, and remains at 6% of the total housing stock in inner Melbourne. A range of innovative affordable housing products (for rent and purchase) are being delivered by government, the community housing, philanthropic and private sectors.

(Refer Strategy 3.1)

Page 48 of 87

Apartments and all new and refurbished homes in inner Melbourne offer high quality, environmentally sustainable and diverse housing options.

The design quality and amenity of new apartments and all new and refurbished homes has substantially improved.

New apartments meet minimum floor area standards, have better access to daylight and sunlight, as well as better thermal comfort, visual and acoustic privacy. Apartment towers are appropriately separated and the preferred building heights, separations and densities across inner Melbourne have been set in place in each municipal planning scheme.

There has been an increase in the diversity of housing types built across inner Melbourne, including an increase in apartments suitable for families, as well as adaptable and flexible housing designs that support work from home and ageing in place.

(Refer Strategy 3.2)

Community infrastructure, open space, regional sporting and recreation facilities and services have been substantially enhanced and developed to meet the needs of a rapidly growing resident and working population.

Residents and workers within existing and new growth neighbourhoods have convenient local access to a full range of basic, and essential services such as local or regional community centres, libraries, kindergartens, childcare centres, recreation facilities and open space. This has been achieved by making the most efficient use of existing community infrastructure as well as creating new infrastructure (funded either by government, private or not for profit providers) where required.

Regional infrastructure such as regional open space, sport and recreation facilities, health and education facilities have been delivered to meet the needs of the increased resident and worker population. Each facility is highly accessible by public transport, walking and cycling to residents across the entire inner Melbourne area - now no-one has to travel more than 20 minutes to be able to access such facilities.

Social and health services are in place to allow inner city residents to choose to stay living within their community as they get older or as their needs change over time.

The provision of public primary and secondary schools in inner Melbourne has kept pace with population growth, and is sufficient to enable families to establish and continue to live in the inner city. A mix of public and private schools offer quality local education choices for families living in inner Melbourne that didn't previously exist.

(Refer Strategy 3.3, 3.4 and 3.5)

Residents, workers and visitors in inner Melbourne report a strong sense of safety, health, social and local connection and inclusion.

Inner Melbourne is recognised for the wellbeing and safety it offers its residents, workers and visitors. Our high needs and vulnerable communities have strong support services and homelessness levels have reduced. There are lower levels of violence and other forms of crime. Inner Melbourne's roads are safe for pedestrians and cyclists, and the community perceives that their neighbourhoods are safe and welcoming.

(Refer Strategy 3.6)

Strategies to achieve this goal

Strategy 3.1 We will work with others to create a substantial increase in the supply of affordable housing in Inner Melbourne.

Opportunities include:

- Working with research, industry and government partners to establish new mechanisms for the delivery of affordable housing by the private, philanthropic and community housing sectors
- Advocating to grow the capacity of the community housing sector to deliver and manage new affordable housing
- Advocating to maintain existing public housing stock levels
- Advocating for a spectrum of affordable housing products for different housing market segments and a broad demographic – low to moderate income households (rental and home purchase) e.g. key workers and their families, students, immigrants; etc.
- **Strategy 3.2** We will advocate to achieve improved design quality, internal amenity standards, environmental sustainability and diversity of apartments in all new and refurbished homes in inner Melbourne:

Opportunities include:

- Implementing new residential apartment guidelines
- Working with industry to address barriers to achieving market delivery of more diverse housing products.
- **Strategy 3.3** Work with others to plan and deliver regional and local community infrastructure and services to meet the needs of a rapidly growing resident and worker population.

Opportunities include:

- Better integration of community services planning across all IMAP Councils
- Establishing innovative models for the design and delivery of community hubs
- Developing new funding and financing mechanisms for new community infrastructure
- Developing new models for private sector delivery of infrastructure
- Working with the Stage Government's Regional Management Forum to complete the 'Integrated Delivery Model' project.
- Advocating for the utilisation of surplus government land for community infrastructure
- **Strategy 3.4** We will work together to deliver accessible regional sporting and recreation facilities which offer a diversity of sporting and recreational opportunities

- Undertake a regional sport and recreation study across the IMAP Councils including a gap analysis, consideration of active and passive needs, and the diversity of needs:
 - To allocate land for built facilities as additional to parks, to adequately provide for active and passive recreation.
 - To cater for the specific needs of children and young people growing up in densely settled areas
 - To address the lack of female focussed areas and facilities
- Strategy 3.5 We will work in partnership with the State government and non-government education providers to develop new educational facilities and services in the IMAP region, in locations that meet forecast local education needs and in ways that allow for shared use by local communities.

Opportunities include:

- Advocating for the delivery of new education facilities in urban renewal areas
- Working with others to increase the availability of lifelong learning facilities and programs for local communities.
- **Strategy 3.6** We will implement programs to improve the health, wellbeing and safety of the Inner Melbourne community.

- Delivering road safety programs;
- Improving the coordination of accommodation and social support services for homeless people;
- Applying Crime Prevention through Environmental Design (CPTED) approaches in Urban Renewal areas and other neighbourhoods:
- Working with others to deliver drug & alcohol programs;
- Delivering family violence prevention programs;
- Delivering neighbourhood planning and 'community connections' programs.
- Undertaking joint research to develop new approaches for promoting healthy living.
- Facilitating social enterprise businesses which support the less advantaged and enhances social awareness.

NEIGHBOURHOODS AND PLACES

Goal 4 - Distinctive, high quality neighbourhoods and places.

The context

Inner Melbourne is renowned for its distinctive historic suburbs, green and leafy character, and the high-quality design of buildings, streets and places. Protecting and enhancing these characteristics as large-scale urban redevelopment continues to occur across inner Melbourne will be a major challenge facing our city in the coming decades.

Melbourne's CBD and inner suburbs have experienced substantial change over the past 20 years. The fundamental qualities that Melbourne is renowned for have largely been preserved as the city has continued to evolve. Our Victorian architectural heritage has remained largely intact and our streets and public spaces are legible and well designed. At the same time, we have embraced bold contemporary architectural design in our major civic and institutional buildings and places.

Precincts such as Southbank, Carlton South and Docklands have grown from former industrial and port precincts into substantial precincts for commercial, residential and institutional activities. Many lessons about the redevelopment of such areas can be taken from this experience and applied to future urban renewal areas such as the Fishermans Bend, E-Gate and Arden Macaulay precincts.

Many local neighbourhoods have experienced intensive residential redevelopment, and a number of the inner city strip shopping centres have been transformed by high density commercial and apartment development.

There have also been major upgrades to major public spaces such as the Yarra River, Swanston Street, Port Phillip Bay foreshore and the Sports and Entertainment Precinct, and new public spaces have been created at Birrarrung Marr, Federation Square and Docklands.

Ongoing development pressure across inner Melbourne requires Councils to provide leadership and a stronger focus on the design of buildings and the creation of high quality public spaces in the future in order to ensure that our streetscapes and public spaces maintain their distinctive qualities. Urban planning and design are also crucial elements in creating socially cohesive and integrated communities. A higher density city will mean that:

- More local open space and recreation facilities will need to be created so that residents and workers have walkable access to such amenities;
- New buildings must leave a positive legacy to Melbourne's public domain. As a minimum, they
 must be designed so that they don't create streets which are overshadowed, windy and dominated
 by blank walls and podium car parks;
- Our streets, parks and public spaces will need to incorporate greater vegetation cover and water sensitive landscape features;
- Our major public spaces and waterfront must have the capacity to accommodate much higher levels of visitation and activity.

How we would like Inner Melbourne to be in ten years' time

Inner Melbourne enjoys an enhanced, integrated, high quality public space network that builds on the region's open space legacy, creates social connections and access to nature and serves the growing population.

New public spaces have been created to meet the needs of a fast growing population of residents, workers and visitors. New linkages to parks and public spaces have been created which are convenient, safe and have high amenity. People are able to easily walk to open space within 400 metres (approximately a 5 minute walk) where they can relax, play, be active, socialise or meet their neighbours. There is no need to cross significant barriers such as major roads or railway lines to reach local open spaces, so children, young people and those with limited mobility are able to safely and easily access these spaces.

(Refer Strategy 4.1)

Inner Melbourne's enhanced network of park, public spaces and streets provide an essential element of the inner city's sustainability and liveability.

There has been a substantial increase in vegetation cover in open space areas across inner Melbourne-resulting in a significant contribution to biodiversity, mitigating the urban heat island effect, and creating healthier ecosystems. Substantial trees and vegetation have been established in a variety of ways across inner Melbourne including in streets, parks, gardens, plazas, campuses, river and creek embankments, wetlands, railway corridors, community gardens, green walls, balconies and roofs.

Parks and public spaces have been redesigned to integrate water sensitive urban design – vegetation in parks and streets is irrigated by stormwater that is collected in nearby urban areas and treated in our parklands.

This urban forestation, water harvesting and reuse program has resulted in multiple social and environmental benefits including shading and cooling, reduced stormwater flows and nutrient loads, reduced air pollution and greenhouse gas emissions, providing habitat and enhanced levels of biodiversity. It has improved the local identity of neighbourhoods, as well as encouraged higher levels of outdoor activity amongst residents and workers.

(Refer Strategy 4.2)

New urban development across inner Melbourne sets benchmarks for its design quality, innovation, contribution to the public realm and high standard of amenity that are internationally recognised.

Melbourne continues to have a high quality public domain, even with the substantial increases in urban density associated with the growth in residents and workers in inner Melbourne. Buildings contribute to pedestrian amenity and safety at the street level by providing good through-block pedestrian connectivity, street activation (including the use of 'vertical zoning'), surveillance and weather protection. Melbourne's streets and public spaces are protected from unpleasant shadow and wind effects associated with high rise buildings.

Urban renewal areas are delivering higher density development within walking distance of public transport, plus a vibrant mix of retail, commercial and community activities at street level. They are safe, walkable neighbourhoods each with an identifiable 'village heart' and local open spaces where residents and workers can gather and access convenience shops, leisure, health and community services. Local streets have a high

Page 54 of 87

amenity comprising street trees to provide shade, safe walking and cycling infrastructure, and places to gather (such as public squares or plazas).

Inner Melbourne is experienced as a series of diverse and distinctive precincts, villages and neighbourhoods within a recognisably Melbourne character. Efforts have been made to successfully extend the distinctive features of inner Melbourne to our urban renewal areas.

(Refer Strategy 4.3.and 4.4)

Inner Melbourne's major public spaces and waterfront destinations project a positive and distinctive image of inner Melbourne, are well designed to accommodate significant visitation and major events and are well served by transport infrastructure that connects them into the city.

The continued growth in residents, workers and visitors in inner Melbourne has meant that there are many more people in our city streets and spaces. Major public spaces and routes that attract large visitation rates have been redesigned to cater for their more intensive use. The capacity of, and access to, such spaces is now considerably better than in the past, and these spaces are able to cope with increased pedestrian activity.

Examples of public spaces include Swanston Street, the St Kilda Road Arts Centre precinct, the University of Melbourne and the Hospital Precinct (Swanston Street north, Grattan Street), the Flinders Street and Sport & Entertainment precinct corridor, and the waterfronts of the Yarra River, Docklands, Maribyrnong River and Port Phillip Bay.

Footpaths have been widened in such locations, and public spaces have either been created or made larger. Infrastructure has been installed to cater for greater visitation, including upgraded public transport stops, cycling racks, seating, shade trees, drinking fountains, toilets, etc.

These public spaces are programmed and actively managed so that they deliver maximum benefits to the Victorian community and visitors alike. State Government and local Councils coordinate their efforts to ensure that these major public spaces are well maintained, vibrant and safe.

(Refer Strategy 4.5)

Inner Melbourne's existing heritage fabric and distinctive precincts have been protected and enhanced to contribute to a strong sense of place and identity for the region.

Melbourne's heritage has been protected – and the distinctive character of the various historic residential neighbourhoods across inner Melbourne remains a major part of Melbourne's architectural and cultural identity.

Many of the heritage buildings in the main shopping precincts have been rejuvenated as a result of the business support and creation of community hubs, and through promotion and improved local access by walking, cycling and public transport. New developments reflect and complement the distinctive character of these neighbourhoods, adding to the amenity of the public realm. Many of Inner Melbourne's landscapes feature substantial tree canopies, habitat features, green roofs, walls and facades, and urban waterscapes to create distinctive high quality places and a water sensitive city, which positively contribute to the local neighbourhood.

(Refer Strategy 4.3, 4.4 and 4.5)

Strategies to achieve this goal.

Strategy 4.1 We will plan and deliver an integrated open space network for Inner Melbourne that is diverse, connected and of high quality.

Opportunities include:

- Improving connections through an improved network of off-road and on-road walking and cycling trails
- Creating new open spaces in urban renewal areas to cater for the growth in resident and worker populations.
- Connecting existing open spaces and key destinations such as linking the Yarra and Maribyrnong Rivers to the Bay.
- Collaborating with others to identify opportunities to use streets and street spaces to create green spaces.
- Utilising surplus state government land assets for parkland permanently vested in municipal authorities
- Identifying new funding methods, better use of existing assets, and greater sharing of spaces as a way of addressing increased demand
- **Strategy 4.2** We will work together to integrate water sensitive landscapes, substantial tree canopies, biodiversity and habitat into the design of all parks and public space (i.e. streets) areas right across Inner Melbourne.

Opportunities include:

- Collaborating to implement urban forest strategies to increase the shading by tree canopy cover and associated green infrastructure
- Increasing biodiversity through new management protocols for street and park vegetation that prioritises habitat value and improves soil health
- **Strategy 4.3** We will establish design standards which seek to ensure new urban development protects and enhances the appearance, vitality and amenity of Inner Melbourne

Opportunities include:

- Developing design standards for buildings to ensure that new development sensitively addresses public realm quality issues such as overshadowing, sunlight to public spaces, wind weather protection, crime prevention through urban design, etc.
- Developing design standards for the public realm to ensure sharing of innovative design, delivery and funding models to achieve well designed, resilient spaces for higher density settings.
- **Strategy 4.4** We will work with the State government to establish urban renewal plans that create distinctive high quality local neighbourhoods and promote positive development outcomes in medium and higher density environments

- Developing innovative mechanisms for public and private sector funding and delivery of new infrastructure and community services
- Preserving culture, heritage buildings and places in urban renewal areas
- Providing for different building types, styles and densities in urban renewal areas
- Creating innovative, high quality public spaces

Page 56 of 87

- Maintaining and enhancing the fine grain subdivision pattern and permeability (e.g. laneways) across renewal areas
- Creating new activity centres and community hubs in urban renewal areas to provide a neighbourhood focus
- **Strategy 4.5** We will work with the State government to improve the planning, design and management of significant public spaces, waterfront destinations and waterways across Inner Melbourne to ensure they:
 - Are designed to a high standard and appropriate to their purpose
 - Form a part of a broader open space network
 - Cater for a significant growth in visitor activity as well as the local population

- Lobbying the State Government to create a single authority for the Yarra River
- Linking public spaces, waterfront destinations and waterways as part of the wider open space network
- Maintaining key natural habitats where they exist, and pursuing greening opportunities where appropriate.

ENVIRONMENTAL LEADERSHIP

Goal 5 - Leadership in achieving environmental sustainability and climate change adaptation.

The context

It is widely acknowledged that the world is warming and it is becoming an increasing imperative for cities to prepare for the impacts of climate change. Cities responding early to climate change are most likely to better withstand its impacts and maintain a platform for health and prosperity (Intergovernmental Panel on Climate Change (IPCC) 2007). Cities are likely to be affected by climate change in three key ways:

- Impacts on resource productivity or changes in market demands for goods and services;
- Performance of physical infrastructure and industries directly affected by changed climate conditions or damaging extreme events; and,
- Populations affected by extreme weather, scarce resources, health status, changed economic conditions or migration (IPCC 2007).

Regardless of future emissions, the greenhouse gas concentrations already in the atmosphere commit us to a likely range of climate change impacts in the near future. ¹⁰ By 2030 Melbourne is expected to be significantly affected by warmer temperatures and heatwaves, lower rainfall, intense storm events and flash flooding (CSIRO 2007). To minimise or avoid the effects of these impending impacts, effective and prompt adaptation is imperative.

The need to build capacity for greater resilience will require the IMAP region to develop strategies for coping with the future shocks and stresses to urban infrastructure systems associated with climate change.

The IMAP region will also have to find ways to significantly and urgently reduce dependence on oil and other fossil fuels - to find ways to become more self-sufficient and energy efficient in the face of economic realities of energy scarcity and energy transition. Effective urban planning and building design will play an important role in facilitating the development of a greater capacity for future resilience.

An important consideration for IMAP is the role of integrated water cycle management in achieving climate resilience. As the climate changes and we have less but more intense bursts of rainfall, the region needs to ensure that water is used for the appropriate purpose, while minimising flood risk. The need to maintain Melbourne's liveability is another key challenge making integrated water cycle management vital.

The impact of flooding has necessitated upgraded drainage infrastructure and increased community resilience. The need to better manage water has led to some ingenious and cutting-edge water

¹⁰ City of Melbourne Climate Change Adaptation Strategy (City of Melbourne, June 2009) and 'Zero Net Emissions by 2020' (City of Melbourne, 2014)

Page | **56** Inner Melbourne Action Plan – April 2016 (*Draft Plan for Council Approval*)

capture and recycling techniques being implemented by the private sector, government, residents and local authorities.

The future success and liveability of the IMAP region will be reliant upon coordinated environmental management, a commitment from all Councils to prioritise climate change resilience planning and advocacy for ongoing research and innovation in this sector.

How we would like Inner Melbourne to be in ten years' time

Inner Melbourne is a 'water sensitive' city with substantial reduction in potable water consumption and substantially improved quality of water entering our waterways.

Inner Melbourne has an improved liveability through the use of irrigated landscapes that contribute to cooling a city; development of ecological landscapes including green roofs, vertical greening, urban food production and habitat.

The city's identity has evolved around water sensitive design - including water in the streets as design features - fountains, play areas, and urban design elements.

Sustainable watering systems are installed to ensure city vegetation, trees and boulevards can endure extreme heat and drought over long periods.

The daily per capita consumption of potable water across Inner Melbourne has been considerably reduced from 2015 levels, and there has been an increased use of alternative local water sources. As a result, wastewater flows and stormwater runoff volumes have been reduced. Pollutant loads (particularly nitrogen) entering the waterways and Port Phillip Bay have also been substantially reduced.

(Refer Strategy 5.1 and 5.2)

Inner Melbourne is a national leader in achieving greenhouse gas emission reductions, with average emissions across the region reduced each year.

The emission of greenhouse gases associated with urban activities across Inner Melbourne has been substantially reduced. New commercial and residential buildings are now designed to achieve best practice - energy/greenhouse and sustainability ratings, and existing commercial and residential buildings are rapidly being retrofitted to reduce their environmental impact.

A significant amount of the energy consumed in Inner Melbourne is now sourced from renewable energy sources.

The five IMAP Councils are committed to achieving carbon neutrality and reducing operational greenhouse gas emissions by 10 per cent by 2018. A common green building and infrastructure guideline is now applied across all of the IMAP Councils' capital works programs.

State-wide building and planning regulations now address a broader range of environmental design features including energy efficiency, water conservation and reuse and waste management;

(Refer Strategy 5.3 and 5.4)

The inner Melbourne community is resilient to the impacts of climate change.

Page 60 of 87

Inner Melbourne is now well prepared to deal with the impacts of climate change, and Council buildings, infrastructure and services are designed and maintained to withstand extreme events and longer term climatic changes. Broad-scale tree planting and stormwater harvesting has meant that our streets and public spaces have more stable and cooler temperatures and this has made a substantial difference to Inner Melbourne's resilience to deal with climate change impacts.

Business and residents are aware of the impacts of climate change on their activities, and protocols are in place for dealing with extreme weather events such as storms, flash floods, heatwaves, etc.

(Refer Strategy 5.5)

Strategies to achieve this goal.

- **Strategy 5.1** We will establish a water program across Inner Melbourne in collaboration with the State Government to achieve the following:
 - A reduction in consumption of potable water per capita;
 - An increase in the use of alternative water (non-potable) sources;
 - A reduction in the amount of total nitrogen contributed to the waterways from the inner Melbourne catchment

Opportunities include:

- Requiring the use of third pipe connections or other alternative water recycling technologies in Urban Renewal Areas.
- Rolling-out joint local/state government projects for water capture and storage
- Undertaking research and development into new methods for reducing potable water consumption
- Advocating for more stringent stormwater capture and treatment standards as part of developments in areas adjacent to rivers and creeks, to reduce pollutant runoff.
- **Strategy 5.2** We will develop regional approaches to flood mitigation including advances in the following:
 - Working with the State Government to progress mapping and modelling of integrated flood modelling
 - Increasing the use of on-site detention and integrated water system technologies in new developments
 - Reducing stormwater quantity from the public and private realm to reduce flood risk in extreme rainfall events
 - Planning for sea level rise, particularly in Fishermans Bend and E-Gate precincts.
- **Strategy 5.3** We will implement a program to reduce total greenhouse gas emissions, and reduce greenhouse gas emissions associated with all of our Councils' operations.

- Designing new Council buildings to be 'off-grid'
- Creating of Zero Carbon vehicle fleet
- Pursuing Environmental Upgrade Agreements (EUAs) as a key financing mechanism for improving energy efficiency of existing building stock and increasing uptake of renewable energy generation
- Promoting Council supply chain 'green purchasing' policies across the IMAP councils
- Pursuing a joint approach to infrastructure provision to support alternative transport such as electric vehicles
- Facilitating incentives and advocacy for state funding for renewables and the green business sector to drive economic growth in high tech industries within inner Melbourne
- Managing soils and vegetation to increase soil organic matter and carbon sequestration

Strategy 5.4 We will increase the uptake of environmental sustainable design (ESD) outcomes across the local government, development and community sectors

Opportunities include:

- Demonstrating leadership by ensuring that Council capital works programs include ESD outcomes
- Creating demonstration and education projects for sustainable building and green infrastructure provision, including green roofs and vertical greening.
- **Strategy 5.5** We will establish a program to improve community and Council resilience to impacts of climate change in inner Melbourne

- Creating a consistent 'cool-spaces strategy' across the IMAP region
- Collaborating with relevant state agencies such as the SES to build community capacity to respond to extreme weather events

SCHEDULE 1 MONITORING REGIONAL OUTCOMES

*Source: RMF Measures of Liveability report (Draft)

	Outcomes we will aim for:	We will track progress on:
	- Inner Melbourne has a growing 'knowledge economy' sector which is of international	
A globally	significance.	Changes in activity in key
significant, strong		sectors that contribute to
and diverse	- A series of distinct and specialist economic clusters operate across inner Melbourne	Inner Melbourne's GDP.
economy	making a significant contribution to the nation's GDP and intellectual capital.	
	- Inner Melbourne is internationally recognised as one of the world's best tourism and major events destinations	
	- Growth in Inner Melbourne is supported by the delivery of transport infrastructure	Developing data to manage
A connected	that increases accessibility, supports sustainable travel behaviour and is integrated	the conflict between
transport network	with urban development.	Movement (time saving)
that provides real	'	and Place (time spending)*
travel choices	- The public transport network is modernised and integrated together to maximise	·
	people's ability to access opportunities across Inner Melbourne.	
	- Inner Melbourne is an internationally renowned cycling and walking region that is	
	well connected by a network of convenient, comfortable, safe and direct walking and bike riding routes.	
	- The impact of through traffic on Inner Melbourne's road network has been	
	substantially reduced.	
	- Freight movements are confined to a discrete network of routes which	
	accommodates growing freight needs without the need to travel on the broader road-	
	based transport network, particularly residential neighbourhoods.	
Diverse, vibrant,	- The supply of affordable housing has increased substantially in inner Melbourne.	Maintaining housing
healthy and		diversity in the region*
inclusive	- Apartments and all new and refurbished homes in inner Melbourne offer high quality,	
communities	environmentally sustainable and diverse housing options.	
	- Community infrastructure, open space, regional sporting and recreation facilities and	Usage of community facilities across the region.
	services have been substantially enhanced and developed to meet the needs of a	· ·
	rapidly growing resident and working population.	Perceptions of safety
	 Residents, workers and visitors in inner Melbourne report a strong sense of safety, health and social connection and inclusion. 	,
Distinctive, high	- Inner Melbourne enjoys an enhanced, integrated, high quality public space network	Providing adequate access
quality neighbourhoods	that builds on the region's open space legacy, creates social connections and access to nature and serves the growing population.	to open space infrastructure to new & established
and places		communities*
and places	 Inner Melbourne's enhanced network of park, public spaces and streets provide an essential element of the inner city's sustainability and liveability. 	
	essential element of the limer city's sustainability and liveability.	
	New urban development across inner Melbourne sets benchmarks for its design	
	- New urban development across inner Melbourne sets benchmarks for its design	
	 New urban development across inner Melbourne sets benchmarks for its design quality, innovation, contribution to the public realm and high standard of amenity 	
	 New urban development across inner Melbourne sets benchmarks for its design quality, innovation, contribution to the public realm and high standard of amenity that are internationally recognised. 	
	 New urban development across inner Melbourne sets benchmarks for its design quality, innovation, contribution to the public realm and high standard of amenity that are internationally recognised. Inner Melbourne's major public spaces and waterfront destinations project a positive 	
	 New urban development across inner Melbourne sets benchmarks for its design quality, innovation, contribution to the public realm and high standard of amenity that are internationally recognised. Inner Melbourne's major public spaces and waterfront destinations project a positive and distinctive image of inner Melbourne, are well designed to accommodate significant visitation and major events and are well served by transport infrastructure that connects them into the city. 	
	 New urban development across inner Melbourne sets benchmarks for its design quality, innovation, contribution to the public realm and high standard of amenity that are internationally recognised. Inner Melbourne's major public spaces and waterfront destinations project a positive and distinctive image of inner Melbourne, are well designed to accommodate significant visitation and major events and are well served by transport infrastructure that connects them into the city. Inner Melbourne's existing heritage fabric and distinctive precincts have been 	
	 New urban development across inner Melbourne sets benchmarks for its design quality, innovation, contribution to the public realm and high standard of amenity that are internationally recognised. Inner Melbourne's major public spaces and waterfront destinations project a positive and distinctive image of inner Melbourne, are well designed to accommodate significant visitation and major events and are well served by transport infrastructure that connects them into the city. 	
Leadershin in	 New urban development across inner Melbourne sets benchmarks for its design quality, innovation, contribution to the public realm and high standard of amenity that are internationally recognised. Inner Melbourne's major public spaces and waterfront destinations project a positive and distinctive image of inner Melbourne, are well designed to accommodate significant visitation and major events and are well served by transport infrastructure that connects them into the city. Inner Melbourne's existing heritage fabric and distinctive precincts have been protected and enhanced to contribute to a strong sense of place and identity for the region. 	Changes in notable water
	 New urban development across inner Melbourne sets benchmarks for its design quality, innovation, contribution to the public realm and high standard of amenity that are internationally recognised. Inner Melbourne's major public spaces and waterfront destinations project a positive and distinctive image of inner Melbourne, are well designed to accommodate significant visitation and major events and are well served by transport infrastructure that connects them into the city. Inner Melbourne's existing heritage fabric and distinctive precincts have been protected and enhanced to contribute to a strong sense of place and identity for the region. 	Changes in potable water consumption
Leadership in achieving environmental	 New urban development across inner Melbourne sets benchmarks for its design quality, innovation, contribution to the public realm and high standard of amenity that are internationally recognised. Inner Melbourne's major public spaces and waterfront destinations project a positive and distinctive image of inner Melbourne, are well designed to accommodate significant visitation and major events and are well served by transport infrastructure that connects them into the city. Inner Melbourne's existing heritage fabric and distinctive precincts have been protected and enhanced to contribute to a strong sense of place and identity for the region. Inner Melbourne is a 'water sensitive' city with substantial reduction in potable water consumption and substantially improved quality of water entering our waterways. 	consumption
achieving environmental sustainability and	 New urban development across inner Melbourne sets benchmarks for its design quality, innovation, contribution to the public realm and high standard of amenity that are internationally recognised. Inner Melbourne's major public spaces and waterfront destinations project a positive and distinctive image of inner Melbourne, are well designed to accommodate significant visitation and major events and are well served by transport infrastructure that connects them into the city. Inner Melbourne's existing heritage fabric and distinctive precincts have been protected and enhanced to contribute to a strong sense of place and identity for the region. Inner Melbourne is a 'water sensitive' city with substantial reduction in potable water consumption and substantially improved quality of water entering our waterways. Inner Melbourne is a national leader in achieving greenhouse gas emission 	consumption Storm water
achieving	 New urban development across inner Melbourne sets benchmarks for its design quality, innovation, contribution to the public realm and high standard of amenity that are internationally recognised. Inner Melbourne's major public spaces and waterfront destinations project a positive and distinctive image of inner Melbourne, are well designed to accommodate significant visitation and major events and are well served by transport infrastructure that connects them into the city. Inner Melbourne's existing heritage fabric and distinctive precincts have been protected and enhanced to contribute to a strong sense of place and identity for the region. Inner Melbourne is a 'water sensitive' city with substantial reduction in potable water consumption and substantially improved quality of water entering our waterways. 	consumption

SUMMARY OF SUBMISSIONS

SECTION	FEEDBACK RECEIVED (Organisations noted in full. Individual's initials noted)	SUMMARY OF COMMENTS (Submitter reference in brackets at end of comments)
Economy	7 comments received from:	Support
	(1) DEDJTR(2) Visit Victoria(3) University of Melbourne	Framework for harnessing collective effort to deliver on Melbourne's liveability credentials. Focus in developing the amenity of Melbourne's authentic visitor experience and promoting a collaborative approach (Submitter 2)
	(4) Destination Melbourne	· Coordinated approach to development of the Inner Melbourne region
	(5) Individual (KM)	· IMAP realising the full potential of established and emerging precincts around Parkville campus
	(11) Individual (MG) (17) Individual (LE)	· IMAP Council's research into evidence-informed Council policy & practice
	(17) Marviadar (EE)	· Liveable communities that assist development of affordable/diverse student housing provision(3)
		· Comprehensive, well articulated action plan (4)
		Suggest
		· Reference/align with State Government Future Industries Initiative work and its strategic sectors
		Emphasise Inner Melbourne's contribution to GDP etc (1)
		 Outline roles and responsibilities of parties involved in delivering tourism actions. Support Visit Victoria's media channels for international visitors (2)
		Note Carlton Connect innovation precinct and potential public policy precinct proposal
		Help guide the growth of clusters; support institutionally based incubators
		Develop high quality affordable student accommodation
		Develop a "cultural partnership" with University of Melbourne
		Deliver prosperity through accelerating research commercialisation
		Market the University state (3)
		· Include digital innovation
		· Consider ways to keep key inner city precincts vibrant/diverse through enabling creative experiences
		Consider ways to encourage small businesses to start and flourish
		· Include social enterprise businesses which support the less advantaged
		· Add information on how the IMAP group will improve the visitor journey/experience
		Develop new inner city trails for arts/culture, food, heritage, architecture etc

		Focus on improving sense of welcome, accessibility, digital connectivity and wayfinding systems at key visitor touch points and inner city precincts
		· Develop cruise industry capacity at Station Pier/Port of Melbourne; improve the cruise experience
		Work with Visit Victoria to undertake advance marketing of inner Melbourne (4)
		· Include/develop the café culture, boutique and retail as a key sector which encourages visitors (5)
		Restore Finders Station, creating a flagship at the heart of the city (11)
		 Promote our Heritage places, educate on historical significance; capitalise on the 19th and 20th century buildings as a tourist drawcard through a professional publicity/interpretation program
		· Improve visitor wayfinding – identify/ interpret heritage to enhance understanding of our past and the historical processes evident in the built environment (17)
Transport	8 comments received from:	Support
	(2) Visit Victoria	Being an internationally renowned cycling & walking region for visitors to live like a local (2)
	(5) Individual (KM)	Reducing the impact of traffic across Inner Melbourne (5)
	(6) RSAGIM	· Sound vision for inner Melbourne (6)
	(7) VicRoads,(8) Victorian Motorcycle	· Need to respond to significant long term trends/challenges in the delivery of transport activities (7)
	Council	· The draft plan vision and aims. (8)
	(9) Individual (DA)	Suggest:
	(10) Individual (JL) (11) Individual (MG)	· Add more to plan around improving road safety (6)
	(11) marviadai (MC)	 Note the Inner City Integrated Transport Framework; changes in travel patterns and mode choices; the Plan Melbourne Refresh developing an expanded central city and the need to reduce the impact of through traffic and freight movements; reallocation of road space requires further investigation (7)
		· Add recognition of motorcycle use as an asset to reduce congestion and provide viable options(8)
		Build the E-W link, do not build elevated roads (9)
		Develop a road safety star rating system for each path, street or road within their jurisdiction (10)
		MYKI is an unfriendly system for visitors
		· Punt Rd should be a clearway at all times
		· Publically fund multi-story car parks to remove cars in preparation for driverless cars (11)
Communities	7 comments received from:	Support
	(3) University of Melbourne	· DHHS broadly supports the IMAP (12)
	(5) Individual (JM)	· The focus on ensuring Melbourne continues to be a truly liveable city into the future
		•

	(12) DHHS (13) Housing Choices	 Focus on access to appropriate, secure, safe housing; inclusion of specific targets for social housing and utilisation of surplus government land for social housing (13)
	Australia	Suggest:
	(14) Affordable Development Outcomes Ltd	· Interventions to support/enable diverse, vibrant, healthy, inclusive communities (3)
	(17) Individual (LE) (21) Individual (GM)	Support the needs of the aging population; link care, ensure land planning and community care services come together to support aging in place (5)
		Plan Melbourne refresh changes may clarify some of the goals and actions in IMAP
		Further consultation with DHHS on affordable housing policy & environmental footprint (12)
		Encourage greater emphasis on social, not just affordable, housing
		 Couple an increase in housing supply with mechanisms to ensure low income and vulnerable households can access housing
		Need for funding social and community infrastructure and social housing (13)
		Provide focus for Strategy 3.1 - actions suggested around planning changes/mechanisms, inclusionary zoning, advocacy and policy on definitions, committing a % of affordable housing on council surplus land sales, joint policy to provide developer certainty and reduced costs, engagement to counter negative perceptions, wider discussions about affordable housing.(14)
		Change Goal 3 to recognise local attachment to our early buildings (17)
		Create a continuous park along the Capital City Trail for safe walking and cycling (21)
Neighbourhoods	6 comments received from:	Support:
and Places	(2) Visit Victoria	Development and maintenance of distinctive high quality neighbourhoods/authentic destinations (2)
	(3) University of Melbourne (11) Individual (MG)	 The general intent of the draft particularly its emphasis on active transport modes, public transport and environmental leadership (16)
		Suggest:
		Greater use of the Burnley campus for POS and as a resource for Yarra Council (3)
		Development opportunities exist on the St Kilda triangle and over the rail lines into the city.(11)
		Link to Plan Melbourne Refresh, Inner City framework, Central City Built Form Review, Apartment Guidelines - shared focus on priorities (15)
		Protect and enhance Inner Melbourne's significant heritage resources – give it a higher priority.
		 Need a stronger policy and design guideline framework to ensure new residential development protects the heritage fabric.
		 Need a strategy focussed on improving the conservation and enhancement of identified areas of heritage significance e.g. protect the inner ring of heritage parklands like Royal Park

		Provide detail on the metrics proposed for monitoring the impact of growth in relation to protection of Inner Melbourne's existing heritage fabric. (16)
		· Promote Heritage places. Educate the community/visitors on places of historical significance and the cultural/architectural achievements that enrich our lives and attract international/interstate tourists
		 Provide historical/architectural plaques, displays & physical identifiers of places of heritage and architectural significance
		 Review the present planning system regarding historic precincts; protect existing heritage areas and restrict the sequence of individual heritage losses
		· Publicise and promote the benefits of protecting Melbourne's heritage (17)
Environmental	6 comments received from:	Support
Leadership	(3) University of Melbourne	· Input from the IMAP Councils to the University's first Sustainability Plan 2016-2020(3)
	(11) Individual (MG) (12) DHHS (18) Melbourne Water (19) CASBE (MAV) (20) DELWP	· Alignment with Melbourne Water's strategies, Flood Management Strategy and IWM strategies
		 Collaboration with councils to improve management/protection for the Yarra River, water sensitive landscape features and vegetation for urban cooling, improved flood and environmental resilience, water quality and amenity outcomes (18)
		· Commend plan & CASBE/ IMAP collaboration applying widely accepted ESD principles (19)
		· Commend plan's objectives and strategies that will strengthen and enhance the region.(20)
		Suggest:
		· Encourage renewable energy to make public spaces self sufficient, reducing tax payers costs (11)
		· Public & private hospitals' environmental footprint provides opportunity for a range of actions (12)
		· Give planning for sea level rise greater emphasis e.g. Fishermans Bend & E -Gate precincts (18)
General	2 Letters received from: (22) DPC; and (23) Office of the Minister for	Comments note correspondence referred to the Minister for Planning and to departments for noting
	Roads, Road Safety and Ports	

RESPONSE TO SUBMISSIONS

	DRAFT PLAN			
#	SECTION	SUMMARY OF MAIN ISSUES RAISED	COMMENT	RECOMMENDATION
1.	Department of Ec	onomic Development, Jobs, Transport and Resources (DEDJTR)		
	Economy	Suggest Emphasise Inner Melbourne's contribution to GDP etc – a significant portion of the state's economy, new jobs and private investment has occurred in the inner city, driving the transformation of Victoria's economy Suggest IMAP reference and align where it can with State Government Future Industries Initiative work and the strategic sectors that it identifies, such as: "Creative industries" (Creative Victoria) Retail (separate sector) "Visitor economy" (Visit Victoria) Medical technologies, pharmaceutical and health sectors "Research & science" included with professional services or international education "Advanced manufacturing" (at Fishermans Bend) "Professional services" (instead of "commerce')	The inner city contributes a significant proportion of the State's economy. An addition to the Context section of Goal 1 which expands on this is supported. Agree that the draft plan should maximise its alignment with State Government terminology where possible. Agree to review sector names so greater alignment is achieved.	Changes made to Strategy 1.1 (Page 33) - focus on industry sectors - to reflect similar terminology to the State Government's Future Industries Initiative. Updates have been made to Strategy 1.2 (Page 33) - promotion of specialist economic clusters – to better reflect the specialist clusters to be promoted in inner Melbourne's key locations.
2.	Visit Victoria	Partnering with Launch Victoria & State Government Make reference to partnering with State Government as a result of the RMF project on integrated delivery models	Partnering is implied in the Plan strategies which state: "we will work with others". Reference to the RMF model can be incorporated.	Reference to shared delivery between State and Local Government is included in Strategy 1.2 (page 33): • Working with the State Government on alignment of sector polices, as proposed in the 'Integrated Delivery Models' project
Ζ.	Economy	Support		
	Loononiy	Framework for harnessing collective effort to deliver on	Noted	No change required

Page 70 of 87 DRAFT INNER MELBOURNE ACTION PLAN – SUBMISSIONS – RESPONSE TO SUBMISSIONS

	Melbourne's liveability credentials Focus in developing the amenity of Melbourne's authentic visitor experience and promoting a collaborative approach		
	Suggest Request Plan outlines roles and responsibilities of parties involved in delivering actions under Strategy 1.3 (Tourism);	Strategy 1.3 currently notes the opportunity to strengthen partnerships with tourism organisations. Strategy 1.3 can be reworded in line with Strategies1.1 and 1.2 to clarify that IMAP will work with others on tourism initiatives (page 34).	Change Strategy 1.3 to include: "We will work with others to market inner Melbourne as a world-class tourism destination" (page 34)
	Support Visit Victoria's range of media channels for international visitors	The IMAP Councils already utilise Visit Victoria's media channels to promote events in their municipalities.	No change required
Transport	 Support Being an internationally renowned cycling & walking region – enables visitors to experience life like a local 	Noted	No change required
Neighbourh and Places	Development and maintenance of distinctive high quality neighbourhoods - to support visitor experience of authentic destinations and 'living like a local'	The Plan could place clearer emphasis on IMAP's tourism role in promoting local destinations, heritage sites and attractions through an additional point under Strategy 1.3 (page 34).	Change noted under Strategy 1.3 (page 34) to include an additional opportunity: • Supporting the visitor experience of authentic destinations, places of historical significance and opportunities to 'live like a local'.
3. The Univer	sity of Melbourne Support		
Leonomy	Coordinated approach to development of the Inner Melbourne region	Noted	No change required

Page 71 of 87 DRAFT INNER MELBOURNE ACTION PLAN – SUBMISSIONS – RESPONSE TO SUBMISSIONS

<u> </u>		1	
	 Acknowledge IMAP support for realising the full potential of established and emerging precincts around Parkville campus IMAP Councils research into evidence-informed Council policy & practice Liveable communities with affordable & diverse housing, PT linkages & community facilities/services that assist development of affordable/diverse student housing provision Suggest Note University of Melbourne's Carlton Connect innovation precinct and potential public policy precinct proposal. 	While precincts listed under Strategy 1.2 (Page 33) are not intended to be all–inclusive, Carlton can be included with the University's Parkville precinct listing to indicate the broader range of locations associated with University activities	Add <i>Carlton</i> to the precincts listed under Strategy 1.2 (Page 33)
	 Ways Local Government can help guide the growth of clusters: Provide support for infrastructure costs Acknowledge /recognise infrastructure a critical enabler for knowledge economy growth Support research/innovation projects that bring researchers/industry together Locate government researchers in precincts; facilitate staff secondments Foster student entrepreneurship Ensure government services are supporting SMEs & accessible in clusters Harnessing the opportunities of digital technology (smart cities) 	Refer possible Actions to Working Group for consideration.	No change required. Action proposals noted for Working Group consideration.
	Importance of developing high quality affordable student accommodation	Strategy 3.1 (page 47) acknowledges the need for additional housing for student accommodation, along with others.	No change required

		Branding - suggest developing a cultural partnership between IMAP and University of Melbourne to: Collaborate/integrate events and promotion Partner with key cultural institutions & showcase the artistic community Provide focus to sponsorship support of the University to leverage the above Leverage research through establishing study to work programs, career pathways for researchers/students in councils	IMAP council's current collaboration with the University extends to a number of IMAP projects. It would be worthwhile to refer the proposal for a "cultural partnership" to the IMAP Implementation Committee for consideration and further discussion with the University. Also, possible Actions noted here can be referred to the Working Groups for consideration.	No change required. Submission referred to the IMAP Implementation Committee for partnership consideration. Action proposals also noted for Working Group consideration.
		Deliver prosperity through accelerating the commercialisation of research – opportunity to market the University state	The research sector is already noted under Strategy 1.1 for IMAP's focus, promotion and development.	No change required
		Support for institutionally based incubators – use to solve business problems, provide support through industry mentoring/student entrepreneurship	The final dot point under Strategy 1.2 refers to the need for affordable spaces for micro and start up businesses. Incubator initiatives also fit here, and can be added for further clarification.	Change final dot point under Strategy 1.2 to include: "affordable spaces for <i>incubators</i> , micro and start up businesses." (Page 33)
Con	ommunities	Suggest: Interventions to support/enable diverse vibrant healthy inclusive communities: Build resilience: Business and government working together to transform neighbourhoods Enhance user experience: boost performance of buildings Technology platforms to support industry data capture to transform delivery/operation of buildings, capitalise on technology integration Smart ICT: use in design and planning of infrastructure to increase economic productivity	Relates to Strategy 3.3 (Page 47). Refer possible Actions to Working Group for consideration. The Draft Plan should not duplicate the 'smart city' and 'resilience' work being undertaken by City of Melbourne and others.	No change required. Action proposals noted for Working Group consideration.

Page 73 of 87 DRAFT INNER MELBOURNE ACTION PLAN – SUBMISSIONS – RESPONSE TO SUBMISSIONS

	 Collaboration technologies that allow a range of synchronous communication between individuals in different offices/organisations Technologies to allow transfer /sharing of research and data volumes at speed 		
Neighbourho and Places	Suggest: Greater use of the Burnley campus for POS and as a resource for Yarra Council	Refer proposal to the IMAP Regional Recreation Facilities Planning Study project team to follow up	No change required. Proposal referred to the Recreation Facilities Planning Study project team for consideration
Environmen Leadership	al Support: Welcomes input from the IMAP councils to the University's first Sustainability Plan 2016-2020	Noted	No change required
4. Destination	Melbourne Ltd		
Economy	Support A comprehensive, well articulated action plan Suggest Strategy 1.1 –	Noted	No change required
	Include digital innovation (Melbourne is home to multiple co working spaces for entrepreneurial start ups, lading to new digital breakthroughs and business opportunities)	Digital innovation is part of the Creative industries sector noted in the draft plan.	No change required
	 Consider ways to keep key inner city precincts (Bridge Rd/Chapel St/Fitzroy St) vibrant with a diverse mix of Melbourne businesses through enabling diverse creative experiences. 	This is the aim of the overall Economy section in the Draft Plan. The IMAP Councils work individually and collaboratively to achieve positive benefits for their business communities.	No change required
	Consider ways IMAP can encourage small businesses to start and flourish e.g. establish business incubators in key areas to provide tools for innovation	The final dot point under Strategy 1.2 refers to affordable spaces for micro and start up businesses. Incubators could be included here.	Change final dot point under Strategy 1.2 to include: "affordable spaces for <i>incubators</i> , micro and start up businesses." (Page 33)
	Include consideration of social enterprise businesses which support the less advantaged and enhance social	Social business is a part of all industry sectors under Strategy	Change Strategy 3.6 (page 48) to include an

awareness	1.1. In addition, support for social enterprise should also be acknowledged in the Communities section.	additional dot point: • Facilitating social enterprise businesses which support the less advantaged and enhance social awareness
Strategy 1.3 - Lacks information on how the IMAP group will work together to improve the visitor journey/experience	Possible Actions will be considered by the Working Group for Committee approval.	
Suggest IMAP develop new inner city trails for arts/culture, food heritage, architecture etc	Noted. Refer possible Actions to the Working Group for consideration	No change required. Action proposals will be considered by the Working Group
Suggest IMAP focus on improving sense of welcome, accessibility, digital connectivity and wayfinding systems at key visitor touch points: Station Pier, Southern Cross Station, Flinders Street Station and at key inner city precincts	These suggestions are already included as part of the brief for the joint Wayfinding Visitor Signs Project. Pilot work is being undertaken to test new signage at these locations.	No change required.
Undertake strategic planning to develop capacity for growing cruise industry at Station Pier and Port of Melbourne - construct an additional terminal; improve services/accessibility/digital connectivity/welcome to international cruise visitors at the heritage Station Pier; improve the cruise market experience;	The cruise industry sector is noted in the draft plan as part of Strategy 1.4. Refer possible Action to the Working Group for consideration.	No change required. Action proposal noted for Working Group consideration
Work with Visit Victoria's international marketing team to undertake advance marketing of inner Melbourne	This suggestion can be accommodated through proposed changes to Strategy 1.3 (Page 34).	As noted above, Strategy 1.3 can be amended to include: "We will work with others to market inner Melbourne as a world-

Page 75 of 87 DRAFT INNER MELBOURNE ACTION PLAN – SUBMISSIONS – RESPONSE TO SUBMISSIONS

				class tourism destination" (page 34) and: include an additional opportunity - Supporting the visitor experience of authentic destinations, places of historical significance and opportunities to 'live like a local'.
5.	Individual (KM)	Suggest		
	Economy	Suggest Inclusion/development of the café culture, boutique and retail as a key sector which encourages visitors; supports greening on arterial roads and development of high streets as hubs	This is part of the retail sector which is covered in the Economy section of the draft Plan	No change required.
	Transport	Support		
	0	Reduction in the impact of traffic across Inner Melbourne	Noted	No change required
	Communities	Suggest Should be supporting the needs of the aging population; link care, ensure land planning and community care services come together to support aging in place	The needs of the age care sector are noted in the draft Plan in the Context section under Goal 3 (page 44 3 rd dot point), in references to "community infrastructure" on both page 44 and under Strategy 3.3 (page 47). Provision of support services to enable aging in place is referred to in the aims on page 46 (mid page).	No change required
6.	Road Safety Acti	on Group Inner Melbourne Inc (RSAGIM)		
	Transport	Support Sound planning document that sets a vision for inner Melbourne	Noted	No change required
		Suggest Add more to the plan around improving road safety:	Safety aspects are adequately	No change required

Page 76 of 87 DRAFT INNER MELBOURNE ACTION PLAN – SUBMISSIONS – RESPONSE TO SUBMISSIONS

	 section 1.1 What is IMAP?: add an overarching objective to "eradicate road trauma" section 2.2 Local Policy Context: include Road Safety Strategies /Plans section 3.0 Challenges: add "reducing road trauma" into second dot point section 4.0 Vision: reword to include "a transport network free of death and serious injury" section 6.0 How we would like.: add "safety" to the first three transport outcomes under Goal 2. section 9.0 Goal 2 Context: this section focuses on congestion and almost completely ignores the trauma associated with transport in Inner Melbourne- requires a rewrite. section 9.0 Goal 2 How we would like: add dot point "a transport network free of death and serious injury" change Goal 2 as follows: "A safe and connected transport network that provides real travel choices" 	covered in the draft Plan – refer Strategies 2.4 and 2.6 (pages 39 and 40). It is considered that the Road Safety Strategies/Plans of Councils do not require a separate listing under Section 2.2 The Local Policy Context (page 12) as they are part of the overarching policies of the Council Plans and Municipal Public Health and Wellbeing Plans reviewed regularly by Councils. While road trauma is a key challenge, IMAP is not solely responsible for its reduction and the draft plan focuses on high level safety initiatives which ultimately contribute to achieving this aim. Dot points under the Context section for Goal 2 (Page 36) include safety aspects in many of the aims without being stated repeatedly (Page 36).	
7. VicRoads Transport	Support	(. age 33).	
. Tanoport	 noted VicRoads Corporate Plan 2015-19 has similarities to this plan and identifies the need to respond to significant long term trends and challenges in the delivery of transport activities Suggest 	Noted	No change required
	IMAP notes the Inner City Integrated Transport Framework; and changes in travel patterns and mode choices over the last decade;	The second paragraph setting out the context for the transport goal (page 36) and the 2 nd dot point, Strategy 2.1 (page 39) notes IMAP's recognition of the need for various modes of travel to enable access choices.	No change required

Page 77 of 87 DRAFT INNER MELBOURNE ACTION PLAN – SUBMISSIONS – RESPONSE TO SUBMISSIONS

		 The Plan Melbourne Refresh is developing an expanded central city in the context of the VicRoads SmartRoads Network Operating Plan covering tram, bus, bicycle, pedestrian, preferred traffic and traffic priority routes. There will be the need to reduce the impact of through traffic and freight movements. Any reallocation of road space or reduction in traffic lanes requires further investigation (including modelling, assessment and analysis). 	The impact of through traffic and freight is noted in the draft Plan in Strategies 2.5 and 2.7 (Page 40) Advocacy for reprioritised road space strategies on selected roads is noted in Strategy 2.6. (Page 40). Refer possible Action to Working Group for consideration	No change required No change required. Action proposal noted for Working Group consideration.
8.	Victorian Motorcy	cle Council		
	Transport	Support The current draft plan is commendable for its vision and aims Suggest	Noted	No change required
		Lack of integration of any motorcycle use in the plan is disappointing given the City Of Melbourne's recent Motorcycle Plan and recognition by the Victorian State Government that motorcycles are an asset to reduce congestion and provide viable options to cars and public transport. Suggests: the addition of motorcycle and scooter use be made to every reference of pedestrian and pushbike use throughout the draft; and	The City of Melbourne Motorcycle Plan and Motorcycle Parking Plan were adopted late 2015 and 2016 which address many of the points of this submission. The draft Plan includes motorcycles with all road user vehicles, occupying different spaces to pedestrians and cyclists.	No change required No change required
		o reference made to motorcycle parking in new developments. Motorcycle advantages include/provide: o a greater range than walking, o more flexibility and practicality than cycling, triples the commute distance in the same time taken by a cyclist (extends range to outer suburbs).	Refer comment above. Motorcycle parking is a relevant point for inclusion in the draft plan along with investigations into parking for various transport modes. This can be included in the draft plan's parking comments under the final dot point on Strategy 2.1 (Page 39).	Recommend addition to the final dot point under Strategy 2.1: Undertaking research on development in the region and the impact of building design, car, <i>motorbike</i> and bike parking rates, end of trip facilities

				etc – on mode share and trip generation (Page 39).
9.	Individual (DA)			
	Transport	Suggest Build the E-W link, do not build elevated roads as they divide cities	Comment noted. This is not the responsibility of IMAP.	No change required
10.	Individual (JL - Bl	Eng(Mech), PhD (Mech.Eng))		
	Transport	 Suggest IMAP Councils develop a road safety star rating system for each path, street or road within their jurisdiction, published on GIS Open Street Maps as a base for infrastructure improvements, monitoring improvements over time, comparing councils, and justifying rate expenditure. The proposal suggests up to 10 stars would be allocated across five ratings – one for each of 4 transport modes plus an overall rating, based on risk and hazards. 	This proposal is too detailed for inclusion in the draft plan. It falls within the safety considerations of the Transport section and can be referred as a possible Action to the Working Group for consideration	No change required. Action proposal noted for Working Group consideration.
11.	Individual (MG)			
	Economy	Suggest Restore Finders Station to the purpose for which it serves, creating a flagship at the heart of the city	This is not a responsibility of IMAP.	No change required
	Transport	 Suggest MYKI is an unfriendly system for visitors Punt Rd should be a clearway at all times. Adversely affects small businesses. Publically funding multi story car parks should be explored to take more cars off roads, sites should be linked to trams or buses, and developed in preparation for driverless cars of the future when car parking with immediate access will not be required 	This is not a responsibility of IMAP. IMAP councils can provide advocacy to improve the MYKI system for visitors. Refer possible Actions to the Working Group for consideration.	No change required No change required. Action proposal noted for Working Group consideration.
	Neighbourhoods and places	Suggest Development opportunities exist on: the St Kilda triangle; and over the rail lines into the city. Suggest underground these and create a public park on top, encouraging greater access to sporting facilities	These are issues for local Councils and not a responsibility of IMAP.	No change required

Environmental leadership Encourage renewable energy to make public spaces self sufficient, reducing cost to the tax payer. E.g. solar power at the MCG and Eithad Pepartment of Health and Human Services (DHHS) Communities Department of Health and Human Services (DHHS) Communities Department of Health and Human Services (DHHS) Communities Support DHHS broadly supports the IMAP Suggest note Plan Melbourne refresh changes which may clarify some of the goals and actions in IMAP Acknowledgment of the emphasis of the Plan Melbourne (Section 2.1 pages 9-11) is amended to include: The refresh of Plan Melbourne for Infrastructure projects will be noted in the draft plan. DHHS invite further consultation on affordable housing policy DHHS invite further consultation on affordable housing policy Noted. Refer invitation to IMAP Implementation Committee and Working Group to those areas which gains greater benefit from taking a regional approach. This proposal lollows on from previous energy studies undertaken by the IMAP Councils. Refer possible Action to the Working Group for consideration. No change required. Action proposal noted for Working Group to the Working Group on the Working Group for consideration. No change required. Action proposal noted for Working Group to the Working Group on the IMAP Implementation Committee and Working Group to the Morking Group for consideration. No change required. Action proposal noted for Working Group to the Morking Group for consideration. No change required. Action proposal noted for Morking Group for consideration. No change required. Action proposal noted for Morking Group for consideration. No change required. Action proposal noted for Morking Group for consideration. No change required. Action proposal noted for Morking Group for consideration. No change required. Action proposal noted for Morking Group for consideration. No change required. Action proposal noted for Morking Group for consideration. No change required. Action proposal noted for Morking Gro			and economic hubs within the inner city		
Communities Support DHHS invite further consultation on affordable housing policy DHHS invite further consultation and Working Group to follow up.			Suggest Encourage renewable energy to make public spaces self sufficient, reducing cost to the tax payer. E.g. solar power at	those areas which gains greater benefit from taking a regional approach. This proposal follows on from previous energy studies undertaken by the IMAP Councils. Refer possible Action to the Working Group for	Action proposal noted for Working Group
DHHS broadly supports the IMAP Suggest note Plan Melbourne refresh changes which may clarify some of the goals and actions in IMAP Acknowledgment of the emphasis of the Plan Melbourne Refresh on affordable housing, climate change and the transport infrastructure projects will be noted in the draft plan. DHHS invite further consultation on affordable housing policy No change required Acknowledgment of the emphasis of the Plan Melbourne (Section 2.1 pages 9-11) is amended to include: The refresh of Plan Melbourne focuses on climate change, nousing affordability and updating Plan Melbourne to reflect current government transport commitments and priorities. Plan Melbourne 2016 will reflect these changes. (Page 11) DHHS invite further consultation on affordable housing policy Noted. Refer invitation to IMAP Implementation Committee and Working Group to follow up. Action proposal noted for IMAP Implementation Committee consideration and Working Group follow up.	12.	Department of He	ealth and Human Services (DHHS)		
policy Implementation Committee and Working Group to follow up. IMAP Implementation Committee consideration and Working Group follow up.		Communities	 DHHS broadly supports the IMAP Suggest note Plan Melbourne refresh changes which may clarify 	Acknowledgment of the emphasis of the Plan Melbourne Refresh on affordable housing, climate change and the transport infrastructure projects will be	The policy context section on Plan Melbourne (Section 2.1 pages 9-11) is amended to include: The refresh of Plan Melbourne focuses on climate change, housing affordability and updating Plan Melbourne to reflect current government transport commitments and priorities. Plan Melbourne 2016 will reflect these
Environmental Suggest				Implementation Committee and	IMAP Implementation Committee consideration and Working Group follow
		Environmental	Suggest		

Page 80 of 87 DRAFT INNER MELBOURNE ACTION PLAN – SUBMISSIONS – RESPONSE TO SUBMISSIONS

	leadership	 Public & private hospitals are likely to form a sizeable part of the areas environmental footprint – provides potential opportunity within implementation for a range of actions to be considered. DHHS invite further consultation. 	Noted. Refer invitation to the Working Group to follow up.	No change required. Action proposal noted for Working Group consideration and follow up.
13.	Housing Choices	Australia		
	Communities	 Support Welcomes the focus on ensuring Melbourne continues to be a truly liveable city into the future Notes access to appropriate, secure, safe housing contributes to liveability, productivity, community cohesion and wellbeing. Commends inclusion of specific targets for social housing in discussion on page 43, and utilisation of surplus government land for social housing (Opportunities Strategy 3.1) 	Noted	No change required
		Suggest: Encourage greater emphasis on social, not just affordable, housing	Affordable housing, referred to in the draft plan, includes both public and community housing. This can be clarified in the context statements under Goal 3 on page 44, third paragraph.	Add definition of affordable housing under Goal 3 Context: paragraph 3 (Page 44) "The supply of affordable housing stock (including public and community housing) in the inner region needs to be improved if Melbourne"
		Note issues around housing affordability, housing stress, undersupply and access and suggest:	Refer to Working Group for consideration under Strategy 3.1.	No change required. Action proposal noted for Working Group consideration.
		 Highlight within the goal the need to provide and ensure access to social housing not just affordable 	This is adequately covered through the definition of affordable housing. Refer	No change required

	housing	above.	
	 Need for funding social and community infrastructure and social housing 	Noted. Councils are not responsible for funding social housing. IMAP has a role in advocacy, innovation and providing input to policy solutions.	No change required
	opment Outcomes		
Communities	Suggest Strategy 3.1 - Councils have direct insights into the housing needs of their local communities and are witness to the areas changing urban form. Support Councils working together to combine resources and advocate or take action, but needs more focus. Actions & initiatives could include: Support planning changes/mechanisms to facilitate increases in affordable housing e.g. developer requirements, inclusionary zoning, fast tracked planning approvals, could be agreed across the IMAP councils and inform state government (SG) Work with SG to explore scenarios where inclusionary zoning may be applied and how policies would work Advocate to SG for clarity in planning legislation and policy on definition of affordable housing, with choice provided for local councils to adopt provisions IMAP councils committing to require a % of affordable housing outcomes on the sale of surplus council land to demonstrate their commitment to this objective Agree dispensations to car parking for affordable housing to reduce costs IMAP members working together to develop joint policy concerning dispensations or processes to be applied for social/affordable housing applications to provide developer certainty and reduce development costs	Proposals are too detailed for the draft plan. Refer proposals for Actions to Working Group for consideration.	No change required. Action proposals noted for Working Group consideration.

Page 82 of 87 DRAFT INNER MELBOURNE ACTION PLAN – SUBMISSIONS – RESPONSE TO SUBMISSIONS

		 Improve public engagement with planning processes and counter negative perceptions to affordable housing development Improve the communities' perception of who is housed, how it is managed and why it is important through combined resources and similar messages achieving greater impact. Combine with wider discussions about the role of affordable housing. 		
15.	Department of En	vironment, Land, Water and Planning (DELWP)		
	Neighbourhoods	Suggest		
	and Places	Link to Plan Melbourne Refresh, Inner City framework, Central City Built Form Review, better Apartment Guidelines - shared focus on priorities	IMAP works in partnership with the State Government. Section 2.2 - The local policy context - notes the Municipal Strategic Statement (MSS) "must give effect to State planning policy (including Plan Melbourne)" and states "The Inner Melbourne Action Plan sits alongside and complements this local planning framework." (Pages 12 and 13)	No change required.
16.	Parkville Associati	ion		
	Neighbourhoods	Support		
	and Places	 the general intent of the draft document particularly in relation to its emphasis on active transport modes, public transport and environmental leadership 	Noted	No change required
		Suggest	Strategy 4.4 2 nd dot point (Page	No change required
		 Suggest need to protect and enhance Inner Melbourne's significant heritage resources. 	53) notes the need to preserve heritage buildings and places in urban renewal areas.	ivo change required
		 Suggest heritage not be the last outcome under Goal 4 – give it a higher priority. 	Equal weight is given to all strategies contained in the plan. The development of detailed actions to implement these strategies will be the responsibility of each Working	No change required.

		Group, following consultation with their Councils. Prioritisation and review of actions is the role of the IMAP Implementation Committee. This is set out in detail in the Governance section (pages 20-25).	
	Suggest the plan needs a stronger policy and design guideline framework to ensure new residential development (especially rear additions) are consistent with achieving the stated outcome to protect the heritage fabric. The draft plan needs a strategy that focuses on improving the conservation and enhancement of identified areas of heritage significance e.g. under Strategy 4.3 add: "Developing design guidelines to assist the improved integration and sustainability of new major additions to existing heritage buildings to maintain the heritage significance, neighbourhood character and community amenity of heritage residential areas."	Changes to listed heritage homes or those within a heritage protection planning overlay are subject to individual review by Council specialists and state heritage agencies rather than IMAP. Opportunities listed under Strategy 4.3 (page 53) do not exclude development of heritage design guidelines within the current wording.	No change required.
	Suggest strengthen Strategy 4.5 to protect the inner ring of heritage parklands like Royal Park and add:" That significant public spaces – especially those of heritage significance – should be protected from incompatible incursions that reduce their footprint, character, amenity	This is the responsibility of individual Councils and the State Government – response depends on zoning, protections and development proposals.	No change required.
17. Individual (LE)	 and utility to the community." Promotion and development of the Parkville medical/research cluster, while commendable, will continue to impose pressures and the interface with residential heritage areas needs to be carefully considered. Suggest more detail on the metrics proposed for the measurement and monitoring of the impact of growth in relation to the last stated outcome relating to protection of "Inner Melbourne's existing heritage fabric". 	Agree. Development of KPIs by the RMF Measures of Liveability project to monitor the affects of growth are under development, and can be utilised for IMAP implementation when finalised.	Updated measures on monitoring the impacts of growth in Schedule 1 have been included from the RMF Measures of Liveability (incomplete – more measures to follow.)

Ec	conomy	 Suggest Section 3 Our Challenges: part of encouraging visitors to the region (6th dot) is through developing proposals for a coordinated approach to providing attractive, informative and educational products in a variety of formats that highlight the diversity and value of this region's heritage Strategy 1.3: Include the opportunity to capitalise on the 19th and 20th century buildings as a tourist drawcard for those visitors attracted to the "knowledge city" - provide a professional and coordinated publicity and interpretation program, in a variety of media, to promote the inner Melbourne region's diverse heritage to visitors, through existing tourist partnerships. 	The Plan could place clearer emphasis on IMAP's tourism role in promoting local destinations, heritage sites and attractions through an additional point under Strategy 1.3 (page 33). Refer proposed Actions to Working Group for consideration.	Change noted under Strategy 1.3 (page 34) to include an additional opportunity: Supporting the visitor experience of authentic destinations, places of historical significance and opportunities to 'live like a local'. Action proposals noted for Working Group consideration.
		Strategy 1.4: improving visitor wayfinding should be guided by the need to identify and interpret heritage buildings and places in a coordinated framework that enhances understanding of our past and increases the ability to recognise the historical processes evident in the built environment.	Refer to the Wayfinding Visitor Signs Working Group and Economy Working Group for consideration.	No change required. Action proposal noted for Wayfinding Visitor Signs Project Working Group and Economy Working Group's consideration.
	ommunities	 Goal 3: People feel a sense of connection to their community through their connection to their immediate environment, including attachment to our early buildings. Add to last outcome: "Residents, workers and visitors in inner Melbourne report a strong sense of safety, health and social and local connection and inclusion" 	Noted. Agree with the concept and the suggested change to the plan. In addition, visitors are looking for opportunities to 'feel like a local'.	Change Goal 3 Last outcome (pages 19 and 46) as follows: "Residents, workers and visitors in inner Melbourne report a strong sense of safety, health, and social and local connection and inclusion".
	eighbourhoods id Places	Suggest Preamble: Melbourne – a liveable city: Liveability also depends on maintaining the best of the past, as heritage enriches our lives through an understanding of the past, and helps identify what is important in the future (Ref: 4.7.and 4.7.1 Plan Melbourne). The "diverse architectural"	References to Heritage are noted twice in the Preamble on pages 3-4. Heritage protection is the responsibility of individual councils and presents a	Add an additional dot point to the end of the preamble on page 4: • Maintain a commitment to

legacy" noted on Page 4 is under threat from VCAT decisions and is not assured. Preamble Inner Melbourne – Planning for the next decade: suggest this needs a further dot point (to respect Plan Melbourne): Maintain a commitment to preserving and publicising heritage precincts to educate the community about the cultural and architectural achievements that enrich our lives and attract international and interstate tourists	challenge to maintain iconic buildings. IMAP provides an opportunity to collaborate, The proposed additional dot point can be simplified and included towards the end of the Preamble on page 4.	preserving and promoting heritage precincts that enrich our lives and attract international and interstate tourists
Section 3 Our Challenges: Protecting, enhancing improvements to open space etc (dot 10) should include the coordinated provision of historical/architectural plaques and displays in the public realm	This is not a role of IMAP.	No change required.
Section 4.0 Our Vision: change the 4 th goal to include: o Distinctive, high quality neighbourhoods & places that preserve the best of the past for the future. Goal 4 is crucial for maintaining the most distinctive and threatened characteristics of Inner Melbourne. It should guide other goals.	The suggestion does not sufficiently clarify the goal to warrant this change. Additional detail on heritage approaches lies in the underlying strategies.	No change required.
Section 5.1 establishing common planning and design standards: suggest putting in physical identifiers of places of heritage and architectural significance	Item too detailed for the plan's broad statements on page 16. Not a role of IMAP's.	No change required.
Goal 4 Context 1 st para: suggest make a case for a review of the present planning system as Councils have so little control over decisions of VCAT regarding historic precincts.	Refer proposal for Action to the Working Group for consideration.	No change required Action proposal noted for Working Group consideration.
Goal 4 Context para 2 & 6: Statements no longer true - "Ongoing development pressure across Melbourne requires council to provide leadership" and "Inner Melbourne is experienced as a series of diverse and distinctive precinctswithin a recognisably Melbourne character". This matter needs a stated agenda to protect these existing	Refer proposal for Action to the Working Group for consideration	No change required Action proposal noted for Working Group consideration.

Page 86 of 87 DRAFT INNER MELBOURNE ACTION PLAN – SUBMISSIONS – RESPONSE TO SUBMISSIONS

		areas, restrict the sequence of individual losses which incrementally change the nature of the places over time at an accelerating pace. What needs to be done is not explicitly prescribed, and there is no suggestion Councils have an advocacy role on behalf of important heritage. Suggest new measures to publicise and promote the benefits of protecting Melbourne's heritage.		
18.	Melbourne Water			
	Environmental	Support:		
	Leadership	 Draft plan is well aligned with Melbourne Water's strategic direction and many of the IWM strategies and activities currently underway in relation to enhancing liveability Many of the actions in the Flood Management Strategy are aligned with IMAP. Support ongoing collaboration with councils to: improve management and protection through the Yarra River Trust and the development of consistent planning controls for the Yarra River Promote high quality neighbourhoods and places that incorporate water sensitive landscape features and greater vegetation cover for urban cooling, improved flood and environmental resilience, water quality and amenity outcomes. Support recognition of urban cooling in the plan's vision Suggest: 	Noted	No change required
		Suggest planning for sea level rise is an area that could be given greater emphasis in IMAP particularly as it relates to Fishermans Bend, and E -Gate precincts	Agree that reference to sea level rise be included in the plan under Strategy 5.2 (page 59) in relation to "develop[ing] regional approaches to flood mitigation". This is an appropriate addition which utilises IMAP's regional planning role.	Add to Strategy 5.2 (Page 59) new dot point: "Planning for sea level rise, particularly in Fishermans Bend and E-Gate precincts."
19.		or a Sustainable Built Environment (CASBE - Municipal Association	Victoria)	
	Environmental	Support		
	Leadership	 ongoing collaboration between CASBE and IMAP on applying widely accepted ESD principles and creating a 	Noted	No change required

Page 87 of 87
DRAFT INNER MELBOURNE ACTION PLAN – SUBMISSIONS – RESPONSE TO SUBMISSIONS

		sustainable built environment- commends plan		
20.	Department of En	vironment, Land, Water and Planning (DELWP - Port Phillip region		
	Environmental Leadership	Support DELWP commend the councils working together to produce a plan with objectives and strategies that will strengthen and enhance the region, and look forward to working with IMAP to assist in its implementation.	Noted	No change required
21.	Individual (GM)			
	Communities/ Transport	Suggest Suggest the Ring Park proposal be resurrected to create a continuous park along the route of the Capital City Trail for safe walking and cycling	This is too detailed for inclusion in the strategy. Refer proposal for Action to the Working Group for consideration.	No change required. Action proposal noted for Working Group consideration.
22.	Department of Pre	emier and Cabinet		
	General	Acknowledgement	Noted	No change required
23.	Office of Minister	for Roads, Road Safety, Ports		
	General	Acknowledgements	Noted	No change required